

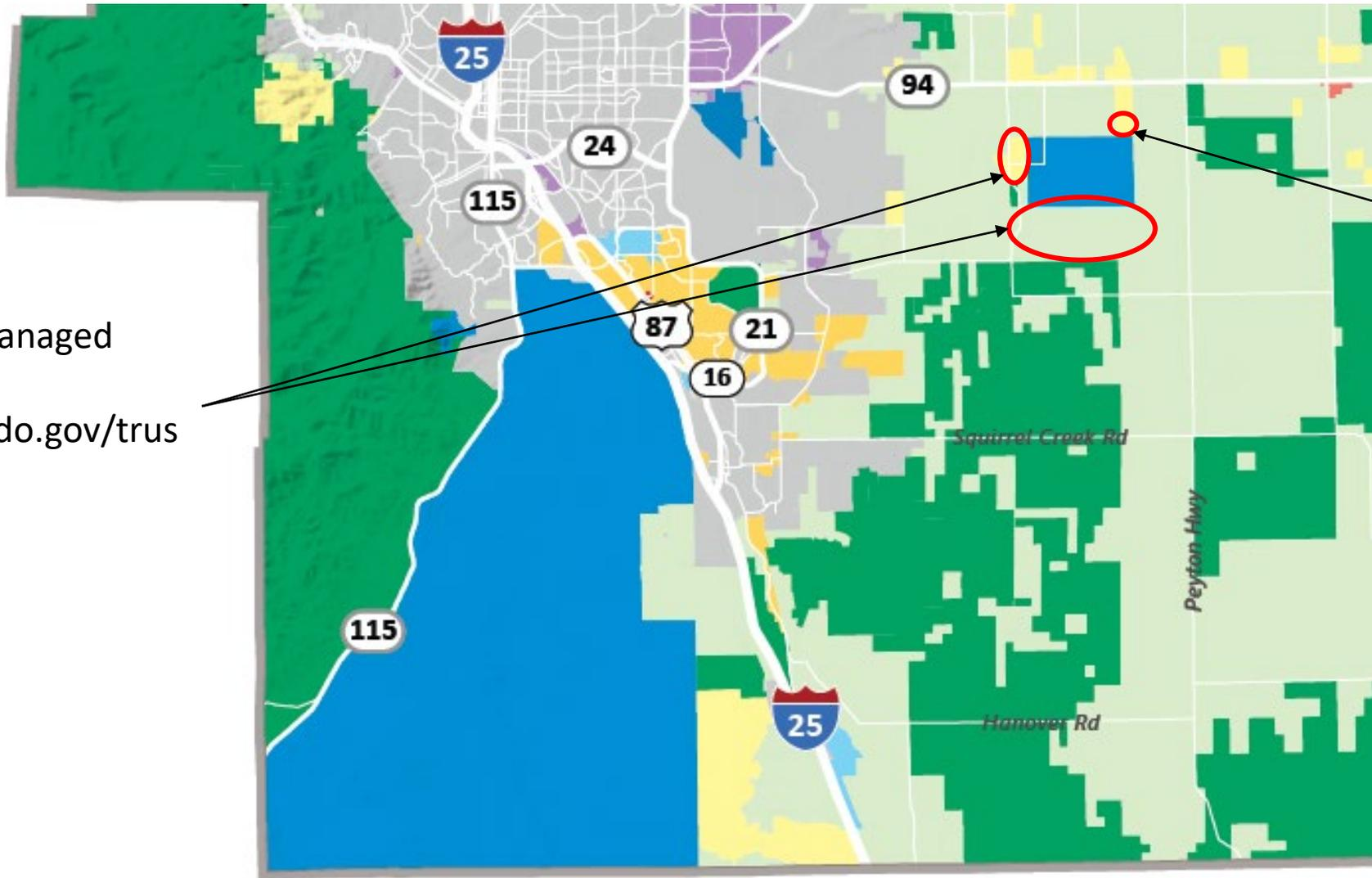
Page 6 – Military Installations Labels

Changes:

- Schriever Air Force Base
- Peterson Air Force Base
- Cheyenne Mountain Air Force Station

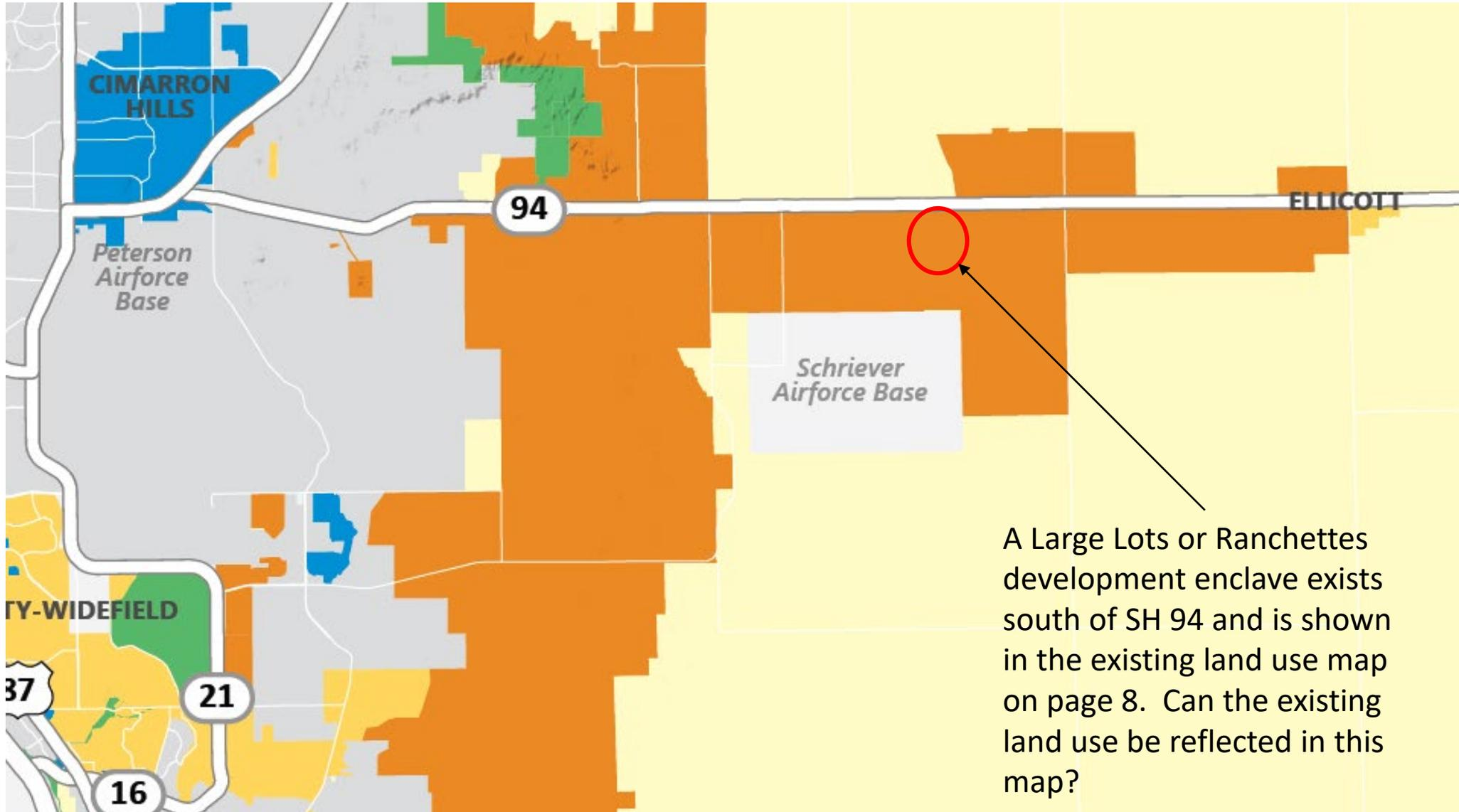
Apply similar updates to all maps that use these labels throughout the plan.

Predominantly Managed
Lands. Source:
<https://gis.colorado.gov/trustlands/>



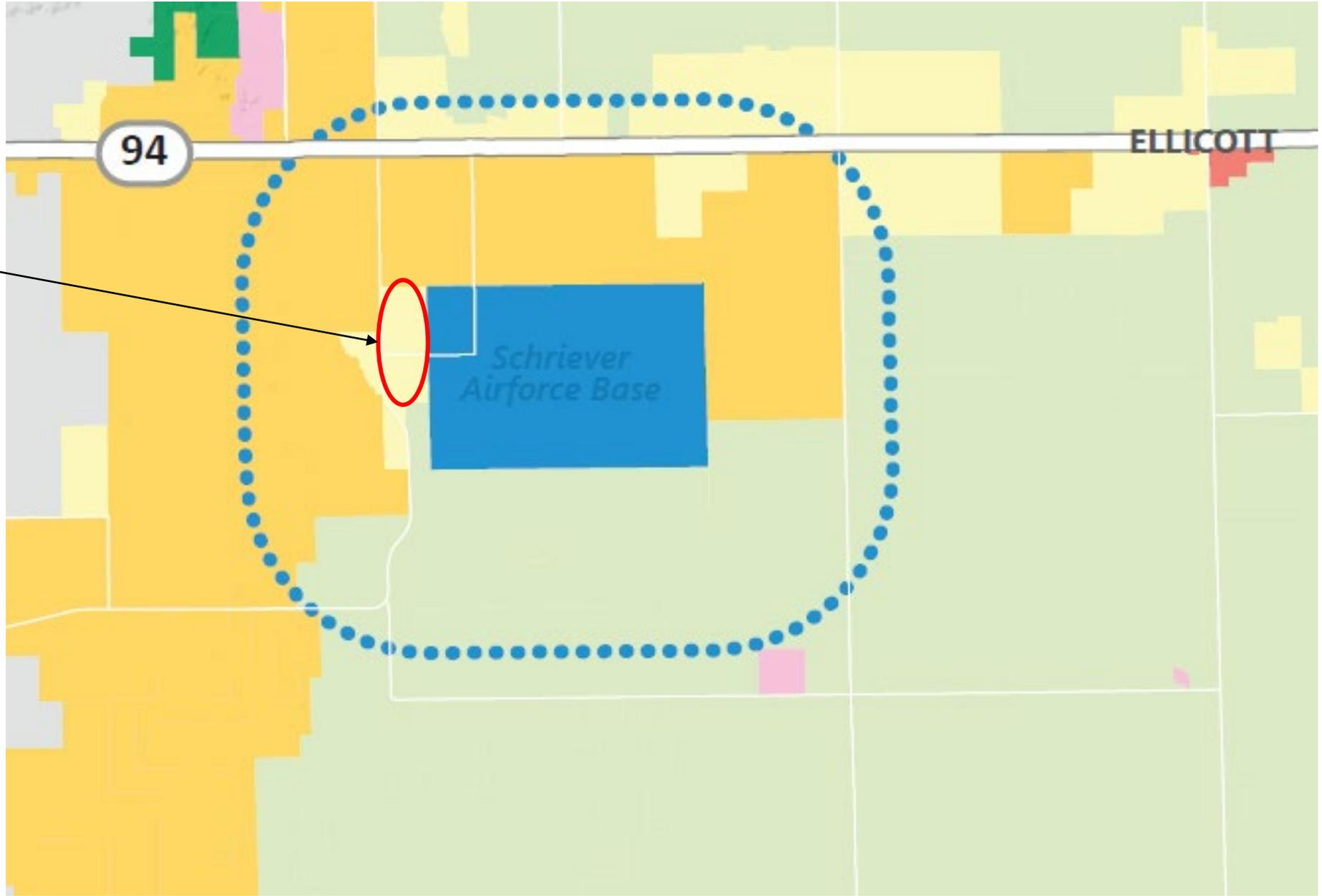
Rural

Existing Land Use



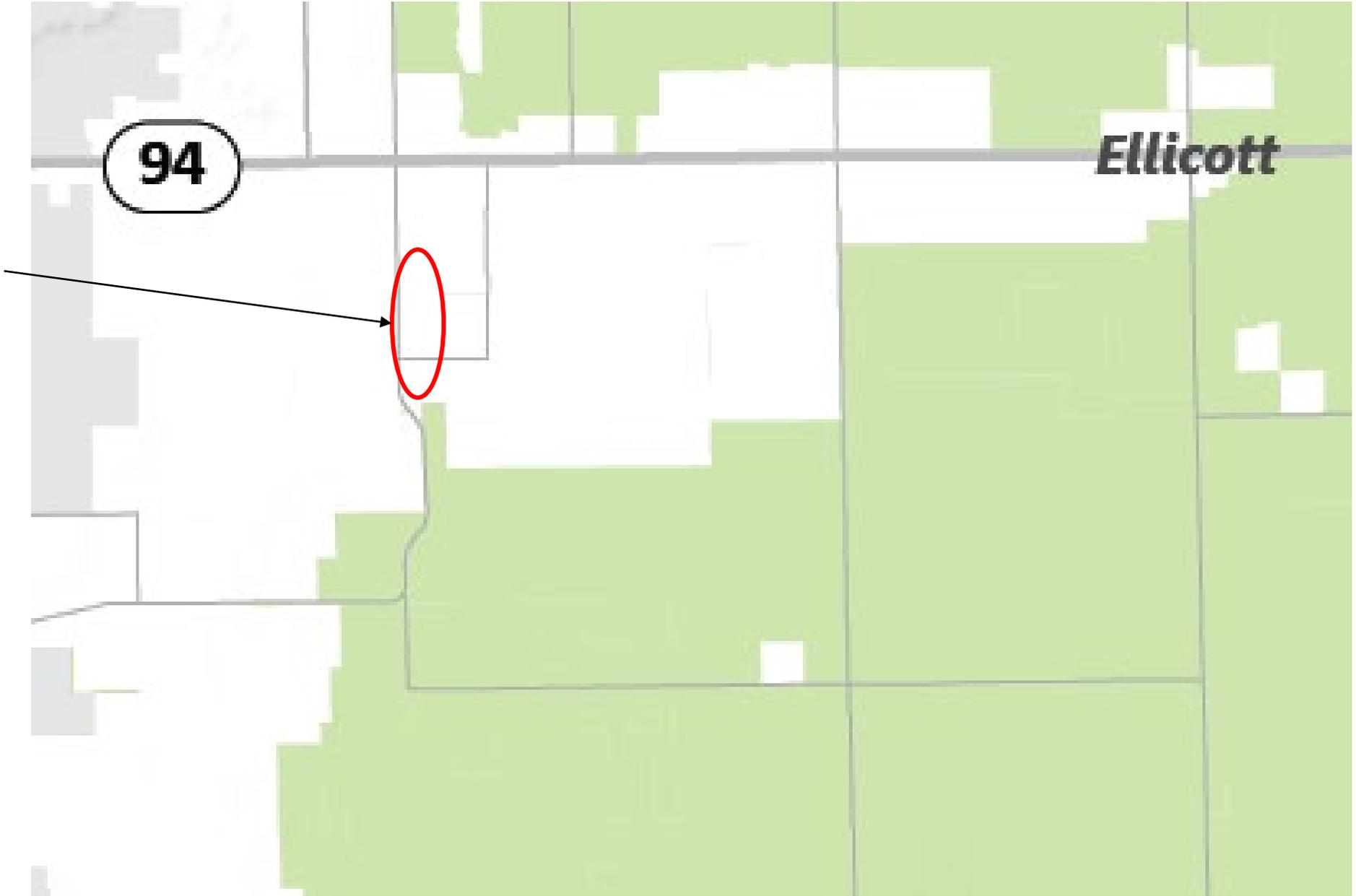
Page 22 – Placetypes Map

Area between Schriever AFB and Curtis Road is predominantly Rural



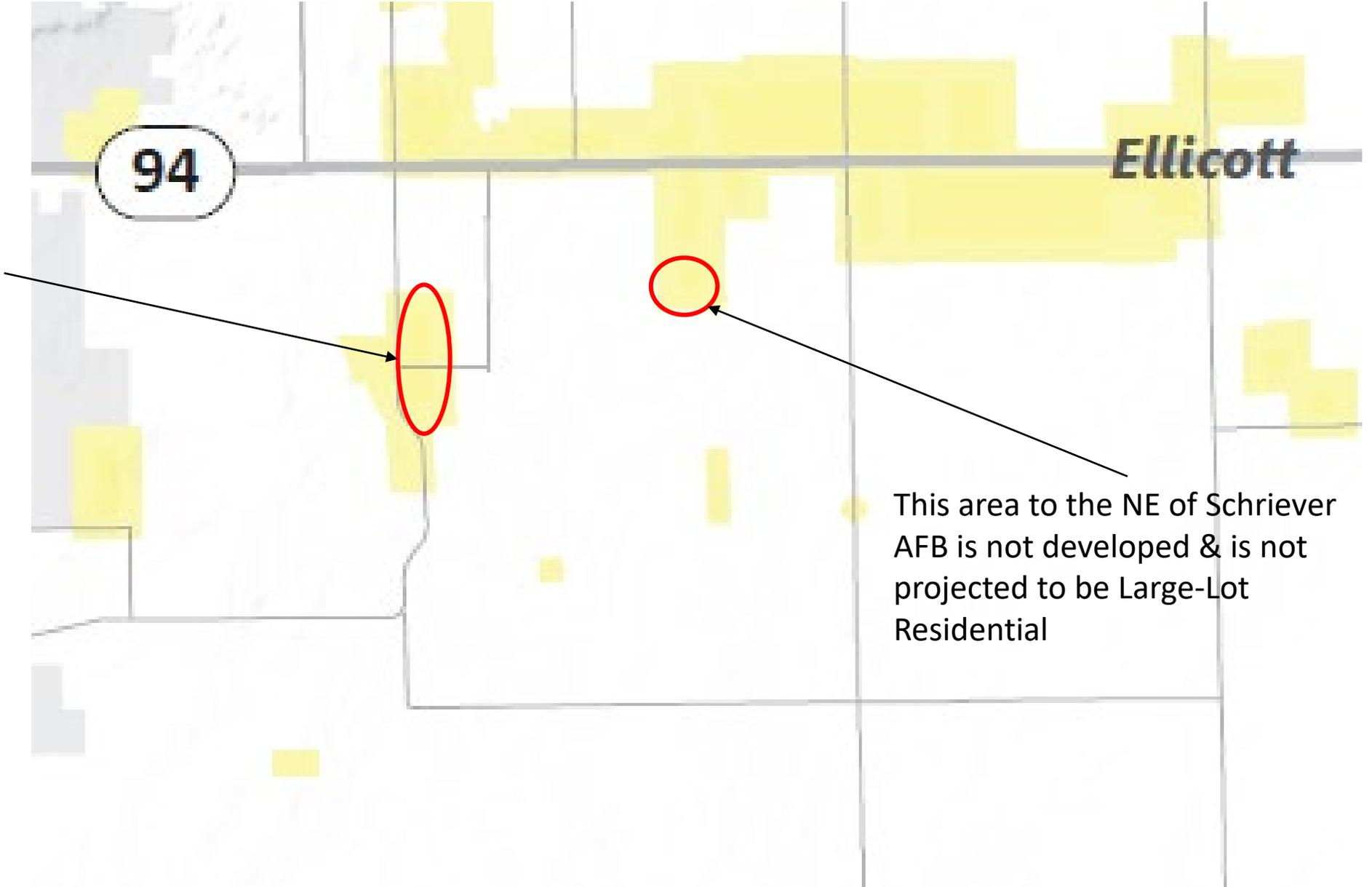
**Page 24 – Rural
Placetype Map**

Area between Schriever
AFB and Curtis Road is
predominantly Rural



Page 26 – Large-Lot Residential Placetype Map

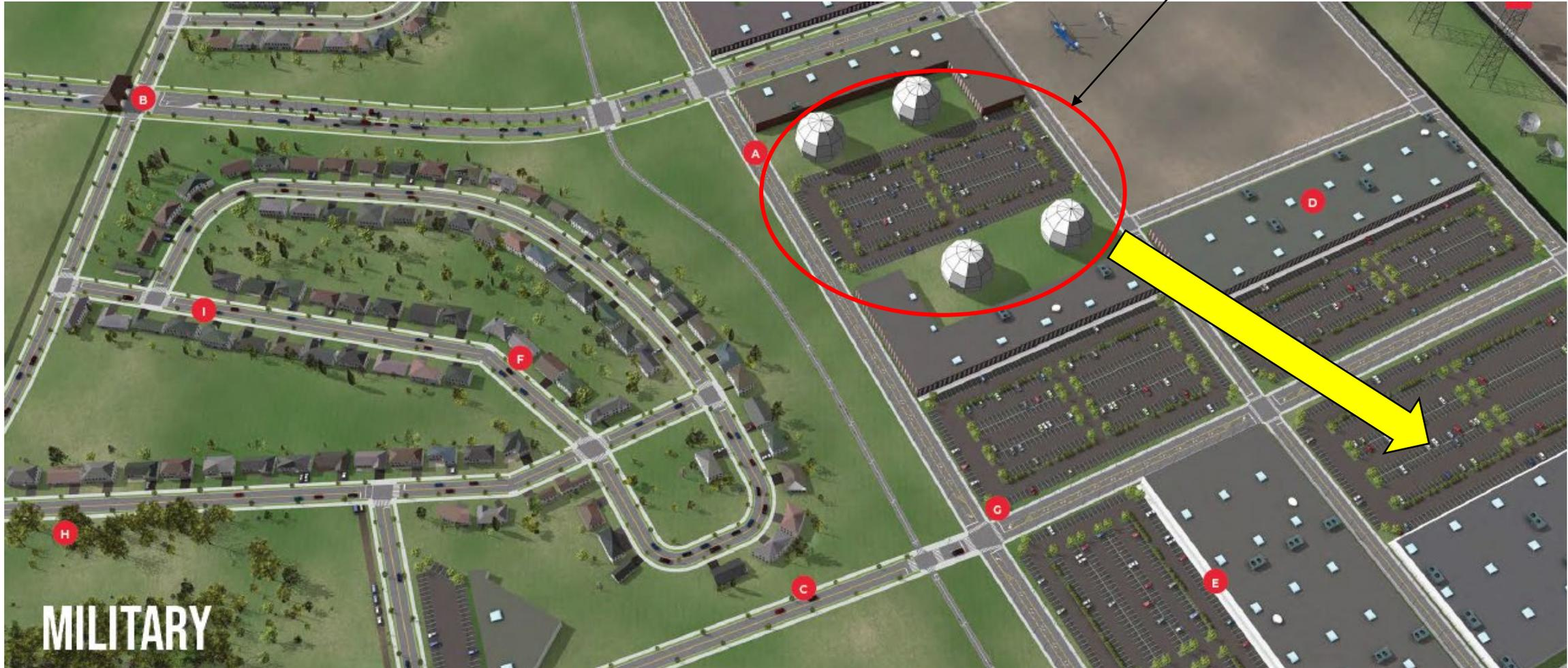
Area between Schriever AFB and Curtis Road is predominantly Rural



This area to the NE of Schriever AFB is not developed & is not projected to be Large-Lot Residential

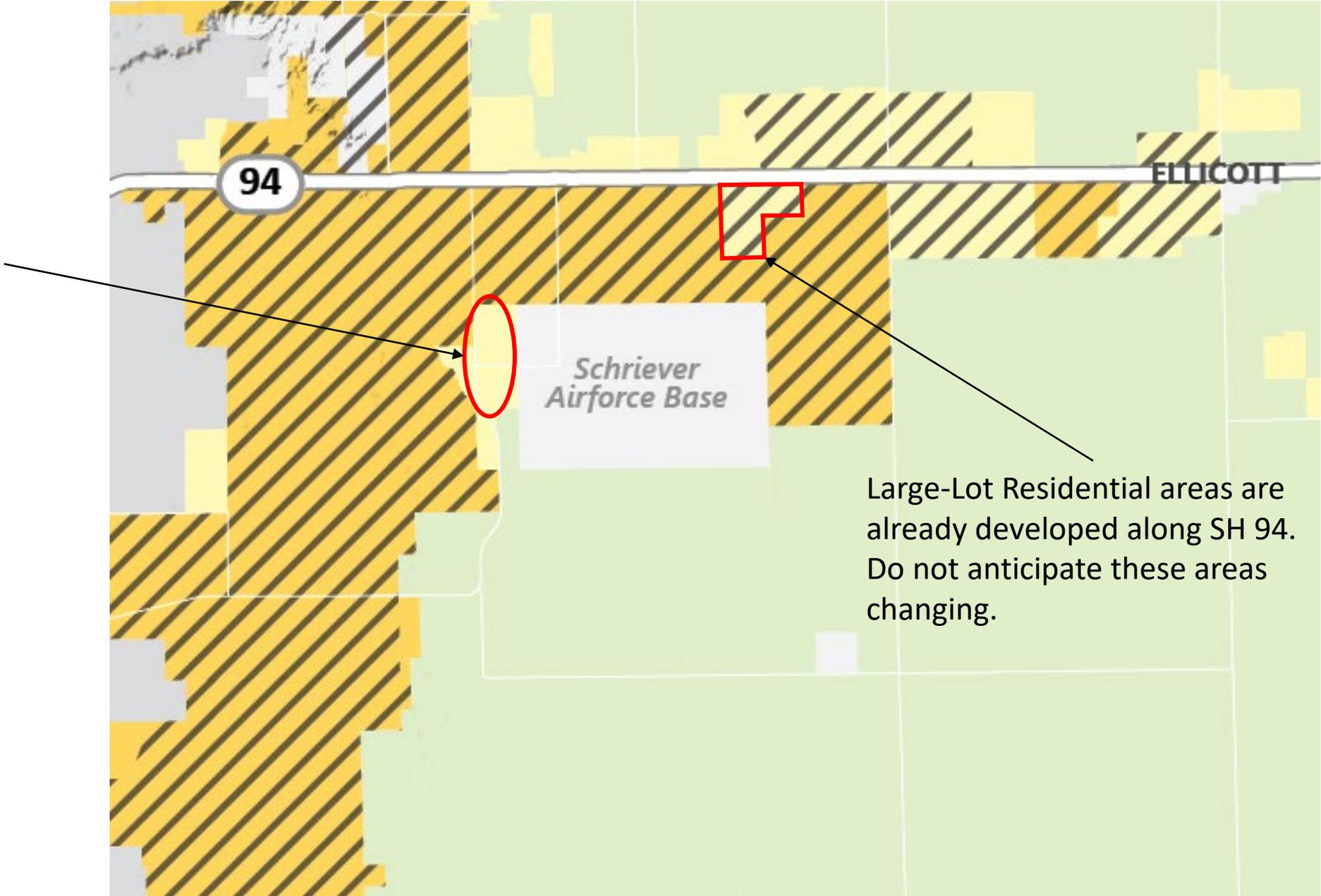
Page 43 – Military
Placetype Image

Recommend shifting the Radomes to
the bottom right corner of the image
further away from housing



**Page 49 – Housing and
Communities
Framework Map**

Area between Schriever
AFB and Curtis Road is
predominantly Rural



Large-Lot Residential areas are
already developed along SH 94.
Do not anticipate these areas
changing.