220023176 PGS 19 2/19/2020 2:21 PM \$103.00 DF \$0.00

Electronically Recorded Official Records El Paso County CO Chuck Broerman, Clerk and Recorder

COLORADO GROUND WATER COMMISSION FINDINGS AND ORDER

IN THE MATTER OF AN APPLICATION FOR DETERMINATION OF WATER RIGHT TO ALLOW THE WITHDRAWAL OF GROUND WATER IN THE KIOWA BIJOU DESIGNATED GROUND WATER BASIN

APPLICANT: ALICE JOLENE OWENS

AQUIFER: DAWSON

DETERMINATION NO.: 1588-BD

In compliance with Section 37-90-107(7), C.R.S., and the Designated Basin Rules, 2 CCR 410-1, Alice Jolene Owens (hereinafter "applicant") submitted an application for determination of water right to allow the withdrawal of designated ground water from the Dawson Aquifer.

FINDINGS

- 1. The application was received complete by the Colorado Ground Water Commission on March 11, 2008.
- 2. The applicant requests a determination of rights to designated ground water in the Dawson Aquifer (hereinafter "aquifer") underlying 74.5 acres, generally described as part of the W1/2 of the NW1/4 of Section 13, Township 11 South, Range 64 West of the 6th Principal Meridian, in El Paso County. According to a signed statement dated March 12, 2008, the applicant owns the 74.5 acres of land, as further described in said affidavit which is attached hereto as Exhibit A, and claims control of the ground water in the aquifer underlying this land area.
- 3. The proposed annual amount of ground water to be allocated and withdrawn from the aquifer for intended beneficial uses is the maximum allowable amount.
- 4. The above described land area overlying the ground water claimed by the applicant is located within the boundaries of the Kiowa Bijou Designated Ground Water Basin. The Colorado Ground Water Commission (hereinafter "Commission") has jurisdiction.
- 5. The applicant intends to apply the allocated ground water to the following beneficial uses: domestic, stock watering, irrigation, commercial and replacement. The applicant's proposed place of use of the allocated ground water is the above described 74.5 acre land area.
- 6. The quantity of water in the aquifer underlying the 74.5 acres of land claimed by the applicant is 2235 acre-feet. This determination was based on the following as specified in the Designated Basin Rules:
 - a. The average specific yield of the saturated permeable material of the aquifer underlying the land under consideration that could yield a sufficient quantity of water that may be extracted and applied to beneficial use is 20 percent.

Aquifer: Dawson

Determination No.: 1588-BD

b. The average thickness of the saturated permeable material of the aquifer underlying the land under consideration that could yield a sufficient quantity of water that may be extracted and applied to beneficial use is 150 feet.

- 7. At this time, there is no substantial artificial recharge that would affect the aquifer within a one hundred year period.
- 8. Pursuant to Section 37-90-107(7), C.R.S., and in accordance with the Designated Basin Rules, the Commission shall allocate ground water in the aquifer based on ownership of the overlying land and an aquifer life of one hundred years. Therefore, the maximum allowed average annual amount of ground water in the aquifer that may be allocated for withdrawal pursuant to the data in the paragraphs above for the 74.5 acres of overlying land claimed by the applicant is 22.4 acre-feet.
- 9. In accordance with Rule 5.3.2.4 of the Designated Basin Rules, the maximum average annual amount of ground water available for allocation from the aquifer underlying the 74.5 acres of land claimed by the applicant is reduced to 19.4 acre-feet to allow for the annual withdrawal of a small capacity well which is completed in the aquifer, permit number 260301. Except for this well, review of the records in the Office of the State Engineer has disclosed that none of the water in the aquifer underlying the land claimed by the applicant has been previously allocated or permitted for withdrawal.
- 10. Pursuant to Section 37-90-107(7)(c)(III), C.R.S., an approved determination of water right shall be considered a final determination of the amount of ground water so determined; except that the Commission shall retain jurisdiction for subsequent adjustment of such amount to conform to the actual local aquifer characteristics from adequate information obtained from well drilling or test holes.
- 11. The ability of wells permitted to withdraw the authorized amount of water from this non-renewable aquifer may be less than the one hundred years upon which the amount of water in the aquifer is allocated, due to anticipated water level declines.
- 12. In accordance with Rule 5.3.6 of the Designated Basin Rules, it has been determined that withdrawal of ground water from the aquifer underlying the land claimed by the applicant will, within one hundred years, deplete the flow of a natural steam or its alluvial aquifer at an annual rate greater than one-tenth of one percent of the annual rate of withdrawal and, therefore, the ground water is considered to be not-nontributary ground water. Withdrawal of water from the aquifer underlying the claimed land area would impact the alluvial aquifer of Bijou Creek or its tributaries, which has been determined to be over-appropriated. Commission approval of a replacement plan pursuant to Section 37-90-107.5, C.R.S., and Rule 5.6 of the Designated Basin Rules providing for the actual depletion of the alluvial aquifer and adequate to prevent any material injury to existing water rights, would be required prior to approval of well permits for wells to be located on this land area to withdraw the allocated ground water from the aquifer.
- 13. In accordance with Section 37-90-107(7), C.R.S., upon Commission approval of a determination of water right, well permits for wells to withdraw the authorized amount of water from the aquifer shall be available upon application, subject to the conditions of this determination and the Designated Basin Rules and subject to approval by the Commission.

Aquifer: Dawson

Determination No.: 1588-BD

- 14. The Commission Staff has evaluated the application relying on the claims to control of the ground water in the aquifer made by the applicant.
- 15. In accordance with Sections 37-90-107(7) and 37-90-112, C.R.S., the application was published in the Ranchland News newspaper on April 3 and April 10, 2008.
- 16. No objections to the determination of water right and proposed allocation of ground water were received within the time limit set by statute.
- 17. In order to prevent unreasonable impairment to the existing water rights of others within the Kiowa Bijou Designated Ground Water Basin it is necessary to impose conditions on the determination of water right and proposed allocation of ground water. Under conditions as stated in the following Order, no unreasonable impairment of existing water rights will occur from approval of this determination of water right or from the issuance of well permits for wells to withdraw the authorized amount of allocated ground water from the aquifer.

ORDER

In accordance with Section 37-90-107(7), C.R.S., and the Designated Basin Rules, the Colorado Ground Water Commission orders that the application for determination of rights to designated ground water in the Dawson Aquifer underlying 74.5 acres of land, generally described as part of the W1/2 of the NW1/4 of Section 13, Township 11 South, Range 64 West of the 6th Principal Meridian, is approved subject to the following conditions:

- 18. The allowed average annual amount of withdrawal of ground water from the aquifer shall not exceed 19.4 acre-feet. The allowed maximum annual amount of withdrawal may exceed the allowed average annual amount of withdrawal as long as the total volume of water withdrawn does not exceed the product of the number of years since the date of approval of this determination times the allowed average annual amount of withdrawal.
- 19. To conform to actual aquifer characteristics, the Commission may adjust the allowed average annual amount of ground water to be withdrawn from the aquifer based on analysis of geophysical logs or other site-specific data if such analysis indicates that the initial estimate of the volume of water in the aquifer was incorrect.
- 20. The applicant may pump the allowed average annual amount of withdrawal and the allowed maximum annual amount of withdrawal from one or more wells of a well field in any combination, so long as the total combined withdrawal of the wells does not exceed the amounts described in this Order.
- 21. Commission approval of a replacement plan, providing for actual depletion of affected alluvial aquifers and adequate to prevent any material injury to existing water rights in such alluvial aquifers is required prior to approval of well permits for wells to be located on the overlying land area to withdraw ground water from the aquifer.

Aquifer: Dawson

Determination No.: 1588-BD

22. The use of ground water from this allocation shall be limited to the following beneficial uses: domestic, stock watering, irrigation, commercial and replacement. The place of use shall be limited to the above described 74.5 acre land area.

- 23. The applicant, or subsequent persons controlling this water right, shall record in the public records of the county in which the claimed overlying land is located notice of transfer of any portion of this water right to another within sixty days after the transfer, so that a title examination of the above described 74.5 acre land area, or any part thereof, shall reveal the changes affecting this water right. Such notice shall consist of a signed and dated deed which indicates the determination number, the aquifer, a description of the above described land area, the annual amount of ground water (acre-feet) transferred, name of the recipient, and the date of transfer.
- 24. Subject to the above conditions, well permits for wells to withdraw the allocated annual amount of water from the aquifer shall be available upon application subject to approval by the Commission and the following conditions:
 - a. The wells shall be located on the above described 74.5 acre overlying land area.
 - b. The wells must be constructed to withdraw water from only the Dawson Aquifer. Upon application for a well permit to construct such a well, the estimated top and base of the aquifer at the proposed well location will be determined by the Commission and indicated on the approved well permit. Plain non-perforated casing must be installed, grouted and sealed to prevent diversion of ground water from other aquifers and the movement of ground water between aquifers.
 - c. The entire depth of each well must be geophysically logged <u>prior</u> to installing the casing as set forth in Rule 9 of the Statewide Nontributary Ground Water Rules, 2 CCR 402-7.
 - d. Each well shall be constructed within 200 feet of the location specified on the approved well permit, but must be more than 600 feet from any existing large-capacity well completed in the same aquifer.
 - e. A totalizing flow meter or other Commission approved measuring device shall be installed on each well and maintained in good working order by the well owner. Annual diversion records shall be collected and maintained by the well owner and submitted to the Commission upon their request.
 - f. The well owner shall mark the well in a conspicuous place with the permit number and the name of the aquifer. The well owner shall take necessary means and precautions to preserve these markings.
- 26. A copy of this Findings and Order shall be recorded by the applicant in the public records of the county in which the claimed overlying land is located so that a title examination of the above described 74.5 acre overlying land area, or any part thereof, shall reveal the existence of this determination.

Aquifer: Dawson

Determination No.: 1588-BD

Dated this 20th day of May , 2008.

Dick Wolfe, P.E.

Executive Director

Colorado Ground Water Commission

Keith Vander Horst, P.E.

Water Resource Engineer

Prepared by: MAP

F&O1588-BD

GWS 1 03/2005

EXHIBIT A

1588-BD

Page 1 of 4

STATE OF COLORADO OFFICE OF THE STATE ENGINEER DIVISION OF WATER RESOURCES 1313 Sherman St. Room 821 Denver, CO 80203 (303) 866-3581 Fax (303) 866-3589 RECEIVED

MAR 1 1 2003

WATER RECOURCES STATE COLD

Date

NONTRIBUTARY GROUND WATER LANDOWNERSHIP STATEMENT
I (We) Alice Jolene Owens (Name(s))
claim and say that I (we) am (are) the owner(s) of the following described property consisting of
(Insert the property legal description) TR IN W2NW4 SEC 13-11-64 (Refer to attach ment)
·Ł
and, that the ground water sought to be withdrawn from the
Further, I (we) claim and say that I (we) have read the statements made herein; know the contents hereof; and that the same are true to my (our) knowledge.
Alice Jelene Ouvers 3/12/08 Signature Date Date

INSTRUCTIONS:

Please type or print neatly in black or blue ink. This form may be reproduced by photocopy or word processing means. See additional information on the reverse side.

Signature

ASSESSOR PROPERTY APPRAISAL INFORMATION **EL PASO COUNTY**

APR **0 9** 2008

RECEIVED

Parcel No: 41000-00-306

Master Parcel No: 41000-00-1/275ER RESOURCES STATE ENGINEER COLC

Owner:

OWENS ALICE J

PO BOX 322

PEYTON, CO

80831-0322

EXHIBIT A 1588-BD

Page 2 of 4

Location:

RED BARN RD

Legal Description: TR IN W2NW4 SEC 13-11-64 DESC AS FOLS; COM AT NW COR OF

SD SEC 13; TH S 89<02'04'' E 300.00 FT TO POB; TH S 00<39'33'' W 435.60 FT, N 89<02'04' W 300'00 FT, S 00<39*33'' W 2202.71 FT TO W4 COR OF SD SEC 13, ELY ALG E/W C/L 1286 16 FT M/L TO SE COR OF SD W2NW4/ NLY 2631.43 FT M/L ALG ELY LN OF SD W2NW4 TO NE COR THEREOF, TH WLY 977.34 FT M/L ALG N SEC LN TO POB

Txd **MBM**

Levy 51.976 Neighborhood 95

Use

Code.

85

Plat

Create Date 05/02/1996

Land:

74.50AC

Assessed Value 790 Market Appraisal Value Date

2741

790 2741

Sales:

Date 08/15/1996 Sale Price

Doc Fee 0.00

Reception #

Sale Code # Parcels

3/07

Taxing Entities

EL PASO COUNTY PEYTON SCHOOL NO. PIKES PEAK LIBRARY PEYTON FIRE DISTRICT

KIOWA CONSERVATION DISTRIC

Mill Rate

7.514

35:000 3.325

6.137

2007 Tax Rate:

51.976 mills

Mark Lowderman Assessor, El Paso County

Please note that appraisal records are subject to change without notification.

Printed: 04/01/2008

By: AMIDEI

His to a 5 acres parcel with an ensuing meer. Ihis 5 acres is included in the 74.50 acerage amount. **EXHIBIT A** RECEIVED 1588-BD MAR 11 2008 Page 3 of 4 THER OF TOURCE EXHIBIT "A" 1"=200" VACATION & REPLAT OF PEYTON PINES FILING NO. 4 PLAT BOOK P-3, PAGE 67 LOT 251 LOT 250 P.D.B. P.I.C. S 88'41'55' E 533.63 S 88*41'55" E 300.05 NORTH LINE SECTION 13 5.00 ACRES N 88°41'55" V 467.50

UNITED ENGINEERING

PLANNING

4575 GALLEY ROAD SUITE 200 COLORADO SPRINGS COLORADO (719) 597-9900 80915

PROJECT 05-0102

DATE: 1-26-05

DRAWN J.L.K.

C:\Projects 2005\05-0102\05-0102dwg

- UNITED

PLANNING &

JANUARY 25, 2005

planners • consultants • engineers • landscape architects • surveyors

ENGINEERING

(719) 597-9900 FAX (719) 597-9905

. MAR I I 2008

WATER DESCRIBERS

EXHIBIT A

1588-BD

Page 4 of 4

LEGAL DESCRIPTION:

A PORTION OF THE NORTHWEST QUARTER OF SECTION 13, TOWNSHIP 11 SOUTH, RANGE 64 WEST OF THE 6TH P.M., EL PASO COUNTY, COLORADO. MORE PARTICULARLY DESCRIBED AS FOLLOWS:

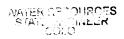
COMMENCING AT THE NORTHWEST CORNER OF SAID SECTION 13; THENCE S 88°41'55" E ALONG THE NORTH LINE OF SAID SECTION 13, 300.02 FEET TO THE POINT OF BEGINNING; THENCE CONTINUE ALONG SAID NORTH LINE, S 88°41'55" E, 533.63 FEET; THENCE S 09°38'09" W, 439.88 FEET; THENCE N 88°41'55" W PARALLEL TO SAID NORTH LINE, 467.50 FEET; THENCE N 00°59'22" E, 435.24 FEET TO THE POINT OF BEGINNING AND CONTAINING 5.000 ACRES MORE OR LESS. (SEE EXHIBIT "A")

COLORADO GROUND WATER COMMISSION DIVISION OF WATER RESOURCES DEPARTMENT OF NATURAL RESOURCES 1313 Sherman St, Room 818, Denver, CO 80203

RECEIVED

MAR 1 1 2008

APPLICATION FOR DETERMINATION OF WATER RIGHT WITHIN A DESIGNATED GROUND WATER BASIN PURSUANT TO SECTION 37-90-107(7), C.R.S.



Please note: This application may only be used to apply for a determination of rights to ground water from the Dawson, Denver, Arapahoe or Laramie-Fox Hills aquifer underlying land areas located within a Designated Ground Water Basin. Review the instructions on the reverse of this form. This form must be completed, signed, dated and submitted to the Ground Water Commission with a non-refundable \$60 filing fee. A separate form must be used for each aquifer determination. Type or print in black ink.

1. APPLICANT INFORMATION	
Name of Applicant	
Alice Jolene Owens	
Applicant Mailing Address	
18430 host Ranger Rd. Pegs	on, G. 80831
Applicant Telephone Number (include area code) 7/9-596-7447	
2. AMOUNT OF OVERLYING LAND – the total land area claimed and described by the applicant in Item #8 below, consisting of 74.50 AC acres. 3. AQUIFER Dawso	
4. EXISTING WELLS – Are there any wells located on the claimed and described overlying lf yes, provide a complete list of all wells located on the overlying land area as an attachment.	land? Yes_ <u>x</u> No ent to this application.
5. ANNUAL AMOUNT OF GROUND WATER – to be withdrawn, for intended benefit described land area claimed by the applicant in Item #8 below. Please specify one of the	cial uses, from the aquifer underlying the following:
Maximum allowableacre-feet annually Maximum annual acre-feet	m allowable annual acre-feet, excluding acre-feet from that amount
6. USE OF GROUND WATER - description of intended beneficial uses of the ground water	er to be withdrawn from the aguifer
Domestic, Stock watering, bregation, Con	Amercial and
replacement supply	a a so dad
Domestin, Stock watering, Irrespection, less replacement supply and reserving 2 acre fee	isting well.
7. PLACE OF USE – of the ground water shall be considered to be that overlying land area Item #8 below, unless a legal description or accurate scale map is provided which describe	es an alternate/additional place of use.
8. REQUIRED LANDOWNERSHIP DOCUMENTATION - The Ground Water Commis Dawson, Denver, Arapahoe or Laramie-Fox Hills aquifer on the basis of ownership of ove Ground Water Landownership Statement (form GWS-1) or Nontributary Ground Water Commission of the overlying land area subject to this determination, must be submitted as a	rlying land. For this reason, a Nontributary consent Claim (form GWS-48), including a
SIGNATURE OF APPLICANT - must be original signature - The making of false st	
second degree, which is punishable as a class 1 misdemeanor pursuant to C.R.S. 24-herein, know the contents thereof, and state that they are true to my knowledge.	-4-104(13)(a). I have read the statements
Signature alice Jelene Owens Date	3/12/08
- print name and title Alice Jolene Owens	
FOR OFFICE USE ONLY	
FOR OFFICE OSE ONET	Trans Number: 3626756
	3/11/2008 2:30:28 PM
	James Martin (19) Total Trans Amt: \$60.00
	CHECK
1 8 1 2	Check Number: 12970 Check Amount: \$60,00 _{MS-53 (6/2006)}
DIV CO WD BASIN MD	Check Amount: \$60,00 vs-53 (6/2006)

DETERMINATION OF WATER RIGHT EVALUATION SHEET SECTION 37-90-107(7)

APPLICANT:

Owens, Alice Jolene

BASIN:

Kiowa-Bijou

GWMD: None

COUNTY:

El Paso

AQUIFER:

Dawson

RECEIPT NO. 3626757

NUMBER OF ACRES IN TRACT: 74.5

GENERAL LOCATION: W1/2 of the NW1/4 of Section 13, T11S, R64W

AQUIFER DATA

AMOUNT AVAILABLE FOR APPROPRIATION:

(150 SS)(74.5 Acres)(0.2 SY) = 2235 AF

= 22.4 AFyr

ADJUSTMENTS:

-3 AF/yr for small capacity well

ANNUAL AMOUNT:

19.4 AFyr

PRE.NOV.19, 1973 WELLS (COMPLETED IN AQUIFER) IN VICINITY:

AREA CHECKED: Sections 11, 12, 13, 14, 23, 24 in T11S, R64W

Sections 7, 18, 19 in T11S, R63W

SMALL-CAPACITY WELLS (COMPLETED IN AQUIFER) LOCATED ON CLAIMED TRACT: 1

Permit No. 260301 - Domestic well screened from 275 to 355 feet in the Dawson aquifer (485 to 565 feet bgs). Location NW1/4 of the NW1/4 of Section 13, T11S, R64W. Permitted for a maximum annual withdrawal of 3 AF/yr.

REPLACEMENT WATER STATUS OF CLAIMED LAND AREA:

Not-nontributary (actual impact replacement)

REPLACEMENT PLAN REQUIRED:

Yes

AQUIFER INTERVAL (CENTRAL DATA POINT):

210 to 790 bgs

COMMENTS: The SS was considered to be 150 feet based on the static water level and depth to the base of the aquifer at the location of a small-capacity well located on the property, Permit No. 260301.

SS = (Base - SWL)/2SS = (775 ft - 475 ft)/2 = 150 ft

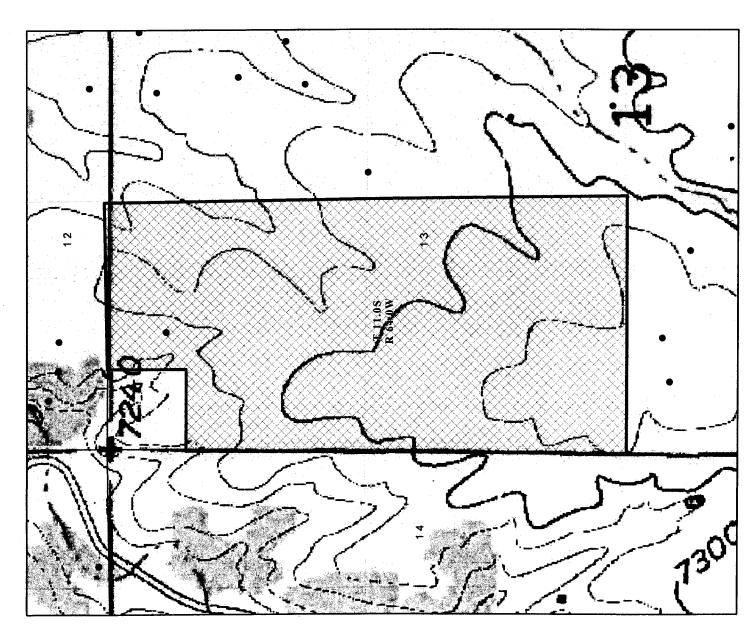
Evaluated by MAP, 3/26/2008 Reviewed by SKR, Ground Water Commission Staff

BASIN: Kiowa Bijou

Wells

Alice Jolene Owens Section 13 Township 11 South Range 64 West

El Paso County Area claimed: 74.5 acres

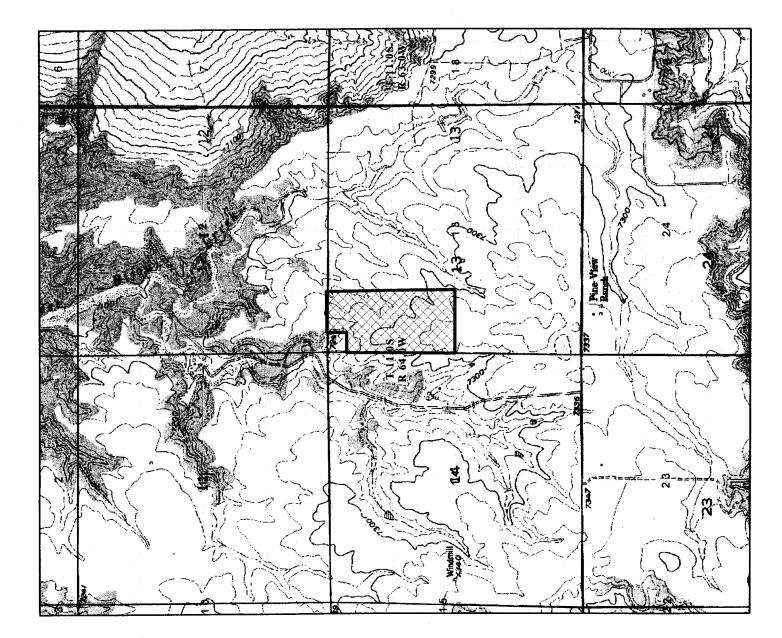


BASIN: Kiowa Bijou

Property Location

Alice Jolene Owens Section 13 Township 11 South Range 64 West El Paso County Area claimed: 74.5 acres



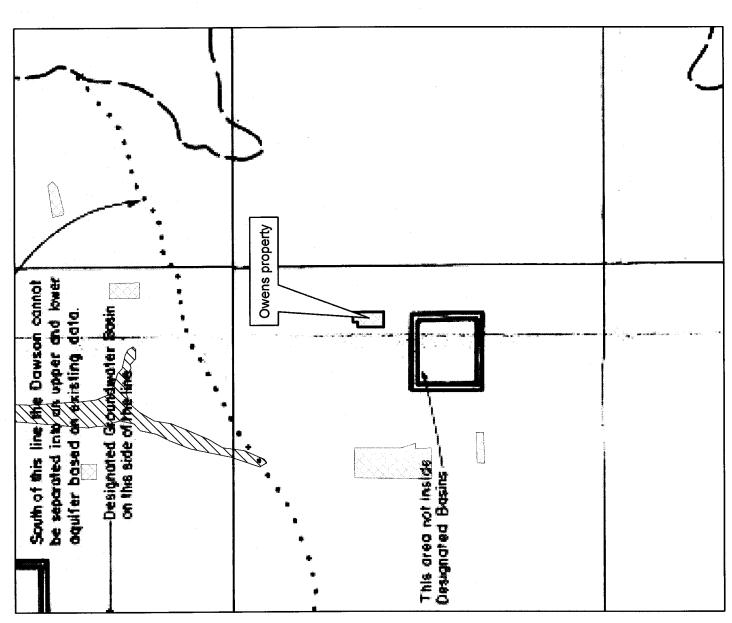


BASIN: Kiowa Bijou

Tributary map Upper Dawson aquifer

Alice Jolene Owens Section 13 Township 11 South Range 64 West El Paso County Area claimed: 74.5 acres

NNT AIR



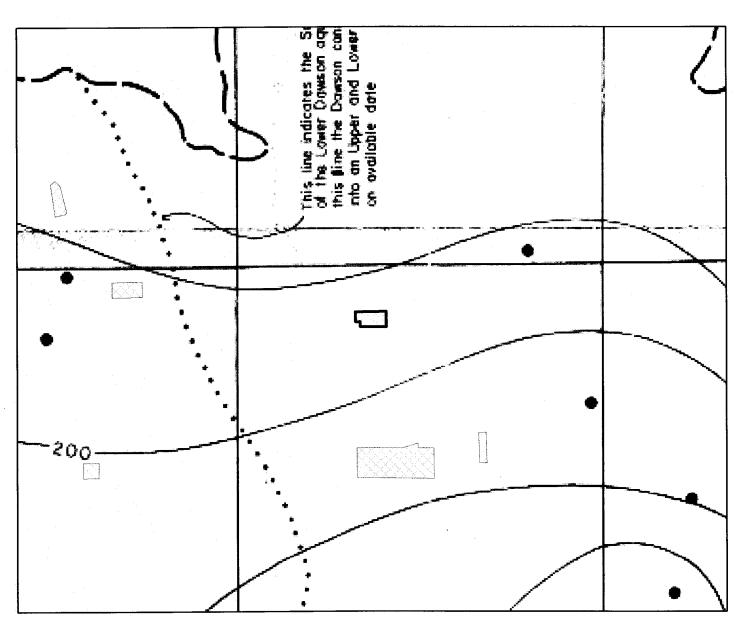
WATER RESOU

BASIN: Kiowa Bijou

Saturated Sands map Upper Dawson aquifer

Alice Jolene Owens Section 13 Township 11 South Range 64 West El Paso County Area claimed: 74.5 acres

NNT AIR



	UM NO. 15-3) 194	WELL CONSTRUCTION AND TEST F STATE OF COLORADO, OFFICE OF THE STATE 1313 Sherman St., Rm 818, Denver, CO 802	ENGINEER	For Office Use only	
1.	\A#C	LL PERMIT NUMBER 260301			
				IAN 2 7 2005	
2	OWNE	R NAME(S) Alice Jolene Owens Box 322			- 1
	City,	St. Zip Peyton Co 80831	T 7	WATER RESOURCES STATE ENGINEER COLO.	
L	Phon	e (719) 598-7661	· · · · · · · · · · · · · · · · · · ·	2013.	
3.	DIST	LOCATION AS DRILLED: NW 1/4 NW 1/4, Sea			_
	300	tt. from North Sec. line. and 600	ft. from West	t Sec. line. OR	
	SUB	DIMISION:	LOT	BLOCK FILING/UNITY	
	STRE	ET ADDRESS AT WELL LOCATION: 18430 Lo	ost Ranger Ro	oad	
4.	GRO	UND SURFACE ELEVATION ft. DRII	LING METHOD	Rotary Air	
<u>_</u>	DATE	COMPLETED Jan 21 2005 . TOTAL D	EPTH	ft. DEPTH COMPLETED 565 ft	<u>L</u>
5.		LOGIC LOG:	6. HOLE DIAM	M. (in.) From (ft) To (ft)	
	Depth ロージョ	Description of Material (Type, Size, Color, Water Location)		41 41 565	
		Sand & Rocks	- - 0 2	41505	
	,	Sand & Clav			\dashv
_	, ,	3-Glay	7. PLAIN CAS		_
	73-17	21 Sand & Gravel	OD (in) Kind	d Wall Size From(n) To(teel 188 +1	R)
	121-	125 Clay	-1 	$\frac{1}{\text{pvc}} = \frac{1}{2} = \frac{1}{10} = \frac{1}{48}$	35
		143 Sand & Clay Mix			
-		164 Sand	DEDE OF	NO. 0	\dashv
		L70 Gray Clay	-1	NG: Screen Slot Size: 30th	[ر:
		303 Sand 308 Clay			204
		447 Sand			
_	447-1	+62 Creg Clay	-		
-	462	565 Sand	8. FILTER PA	CK: 9. PACKER PLACEMEN	п:
-	***********		- Material Gran	Vel Type	
			Size	4-	-
-			Interval 7	3-565 Depth	_
-			10. GROUTI	ING RECORD:	ļ
			Material Am	nount Density Interval Placement	
F	REMAR	IKS:	Cement 7	Sk 49 Gal 10-73 Tremmie	
-					_
11	DISII	NFECTION: Type HTH	Amt. Used	½ Cup	ᅱ
12	WEI	L TEST DATA: Check box if Test Data is submi	tted on Form No.	GWS 30 Sumplemental Mail Tass	\neg
	TES	ING METHOD Aired and Ball		o. GWS 39 Supplemental Well Test.	
ŀ	Stati	c Level 475 ft. Date/Time measured 38	in 21 2005	Production Rate 10 gpm	l.
			n 21 2005	, Test length (hrs.)	·l
-	Rem				_
	C.R.S	read the statements made herein and know the contents thereof, in the making of false statements herein constitutes perjury in the st	cond degree and is a	punishable as a class 1 misdemeanor.]	3) (z.)
		ACTOR Hamacher Well Works Inc Address Box 86 Simla Co 808	Phone	(719) 541-2460 Lic. No. 71	
		itle (Please type or print) Signature	•	Date	
		Hamacher	T. R. Has	Jan 25 200	5
L		1 ~ /	. 1) . <i>KTTA</i>	Mal Mar	

ı

Form No., GWS-25

OFFICE OF THE STATE ENGINEER COLORADO DIVISION OF WATER RESOURCES 818 Centennial Bidg., 1313 Sherman St., Denver, Colorado 80203

(303) 866-3581

LIC

WELL PERMIT NUMBER

260301

DIV. 8

WD1

DES. BASIN 2

MD

APPLICANT

APPROVED WELL LOCATION

EL PASO COUNTY

NW 1/4 NW 1/4 Section 13 Township 11 S Range 64 W Sixth P.M.

DISTANCES FROM SECTION LINES

300 Ft. from North

Section Line

600 Ft. from West

Section Line

UTM COORDINATES (NAD83) Easting:

Northing:

(719) 598-7661

P O BOX 322

PERMIT TO CONSTRUCT A WELL

PEYTON, CO 80831-

ALICE JOLENE OWENS

CONDITIONS OF APPROVAL

- This well shall be used in such a way as to cause no material injury to existing water rights. The issuance of this permit does not ensure that no injury will occur to another vested water right or preclude another owner of a vested water right from seeking relief in a civil court action.
- The construction of this well shall be in compliance with the Water Well Construction Rules 2 CCR 402-2, unless approval 2) of a variance has been granted by the State Board of Examiners of Water Well Construction and Pump Installation Contractors in accordance with Rule 18.
- Approved pursuant to CR\$ 37-90-105. 3)
- Water from this well may be used for domestic purposes inside 1 single family dwelling(s), and the watering of the 4) owner's own large non-commercial domestic animals.
- The pumping rate of this well shall not exceed 15 GPM. 5)
- 6) The annual withdrawal of ground water from this well shall not exceed 3 acre-feet.
- 7) The irrigated area shall not exceed 1 acre of lawn and garden.
- 8) Water from this well may be used for the watering of livestock on range and pasture.
- The total depth of the well shall not exceed 775 feet, which corresponds to the base of the Dawson aquifer. At a minimum, 9) plain casing shall be installed and grouted through all unconsolidated materials and shall extend a minimum of ten feet into the bedrock formation to prevent production from other zones.
- 10) This well must be constructed within 300 feet of the location specified on this permit.

NOTE: The ability of this well to withdraw its authorized amount of water from this non-renewable aquifer may be less than the 100 years upon which the amount of water in the aquifer is allocated, due to anticipated water level declines.

NOTICE: This permit has been approved with a change to the permit application form from that applied for by the applicant. You are hereby notified that you have the right to appeal the issuance of this permit, by filing a written request with this office within sixty (60) days of the date of issuance, pursuant to the State Administrative Procedures Act. (See Section 24-4-104 through 106, C.R.S.)

APPROVED SMJ

Receipt No. 0531706

State Engineer

DATE ISSUED

11-08-2004

1-08-2006

PUBLISHER'S AFFIDAVIT

STATE OF COLORADO)

COUNTY OF ELBERT)

I, Susan Lister, do solemnly affirm that I am the Publisher of RANCHLAND NEWS: that the same is a weekly newspaper published at Simla, County of Elbert, State of Colorado, and has a general circulation therein; that said newspaper has been continuously and uninterruptedly published in said County of Elbert for a period of at least 52 consecutive weeks next prior to the first publication of the annexed notice, that said newspaper is entered in the post office at Calhan, Colorado as second class mail matter and that said newspaper is a newspaper within the meaning of the Act of the General Assembly of the State of Colorado, approved March 30, 1923, and entitled "Legal Notices and Advertisements," with other Acts relating to the printing and publishing of legal notices and advertisements. That the annexed notice was published in the regular and entire issue of said newspaper, once each week for +wo successive weeks; that the first publication of said notice was in the issue of said newspaper dated:

April 3, 2008

and the last publication of said notice was in the issue of said newspaper dated:

April 10, 2008

and that copies of each number of said paper in which said notice and/or list was published were delivered by carriers or transmitted by mail to each of the subscribers of said newspaper, Ranchland News, according to the accustomed mode of busiquess in this office.

Susan Froter
Publisher

The above certificate of publication was subscribed and affirmed to before me, a Notary Public, to be the identical person described in the above certificate, on the

Notary Public Notary Public

(My Notary Public Commission Expiration Date)

Determinations of Water

The second of th

→ Right → BEFORE THE COLORADO GROUND WATER COMMISSION

KIOWA BIJOU DESIGNATED GROUND WATER BASIN- EL PASO COUNTY

TAKE NOTICE that pursuant to Section 37-90-107(7), C.R.S., Alice J. Owens (hereinafter "applicant") has applied for determinations of water right to allow the withdrawal of designated ground water from the Laramie-Fox Hills, Arapahoe, Denver and Dawson aquifers underlying 74.5 acres generally described as W1/2 of the NW1/4 of Section 13, Township 11 South, Range 64 West of the 6th P.M. The applicant claims ownership of this land and control of the ground water in the above-described aquifers under this property. The ground water allocations from these aquifers will be used on the described property for the following beneficial uses: domestic, stock watering, irrigation, commercial and replacement. The maximum allowable annual amount of ground water in each aquifer underlying the described property will be allocated.

In accordance with Section 37-90-107(7), C.R.S., and the Designated Basin Rules, 2 CCR 410-1, the Colorado Ground Water Commission shall allocate ground water from the above-described aquifers based on ownership of the overlying land and an aquifer life of one hundred years. A preliminary evaluation of the applications by the Commission Staff finds the annual amount of water available for allocation from each of the described aquifers underlying the above-described property to be as follows: 24.6 acre-feet for the Laramie-Fox Hills, 29.1 acre-feet for the Arapahoe, 38.0 acre-feet for the Denver, and 18.6 acre-feet for the Dawson, subject to final staff evaluation. The estimated available annual acre-feet allocation amount for each aquifer indicated above may be increased or decreased by the Commission to conform to the actual aquifer characteristics, based upon site specific data. The amount for the Dawson aquifer represents a reduction in the initial annual amount determined to be available to allow for the annual withdrawal of a small-capacity well located on the described property area, permit no. 260301. In accordance with Rule 5.3.6 of the Designated

In accordance with Rule 5.3.6 of the Designated Basin Rules, the Commission Staff's preliminary evaluation of the applications finds the replacement water requirement status for the above aquifers underlying the above-described property to be as follows: nontributary for the Laramie-Fox Hills, nontributary for the Arapahoe, nontributary for the Denver, and not-nontributary (actual impact replacement) for the Dawson.

Dawson.

Upon Commission approval of these determinations of water right, well permits for wells to withdraw the allowed allocation from a specific aquifer shall be available upon application, subject to the conditions of the determination and the Designated Basin Rules and subject to approval by the Commission. Such wells must be completed in the specified aquifer and located on the above described 74.5 are property.

Any person wishing to object to the approval of these determinations of water right must do so in writing, briefly stating the nature of the objection and indicating, the above applicant, property description and the specific aquifers that are the subject of the objection. The objection must be accompanied by a \$10 fee and must be received by the Commission Staff, Colorado Ground Water Commission, \$18 Centennial Building, 1313 Sherman Street, Denver, Colorado 80203, by May 12, 2008,

First Publication April 3, 2008 Final Publication April 10, 2008 In Ranchland News Legal No. 12,842 RECEIVED

APR 1 1 2008

WATER RESOURCES STATE ENGINEER COLO



DEPARTMENT OF NATURAL RESOURCES

DIVISION OF WATER RESOURCES

May 20, 2008

Bill Ritter, Jr. Governor Harris D. Sherman Executive Director Dick Wolfe, P.E. Director

Alice Jolene Owens 18430 Lost Ranger Road Peyton, CO 80831

RE: Determination of Water Right

Dear Ms. Owens:

Enclosed are 2 copies of the Colorado Ground Water Commission's Findings and Order for Determination of Water Right No. **1588-BD**, for the allocation of ground water in the **Dawson** aquifer. This Findings and Order is the Commission's approval of your application for determination of rights to ground water in the above stated aquifer. This document contains important information about your water right and should be reviewed and retained for your records.

As indicated in the Order, a copy of this determination must be recorded by the applicant in the public records of the county – in which the overlying land is located – so that a title examination of the overlying land claimed in the application, or any part thereof, shall reveal this determination. An additional copy of the Findings and Order is enclosed for this purpose.

If you have any questions, please contact this office.

Sincerely,

Melissa A. Peterson, P.E. Water Resources Engineer Designated Basins Team

enclosures: a/s

220016204 PGS 8 2/4/2020 2:03 PM \$48.00 DF \$0.00

Electronically Recorded Official Records El Paso County CO Chuck Broerman, Clerk and Recorder

COLORADO GROUND WATER COMMISSION FINDINGS AND ORDER

IN THE MATTER OF AN APPLICATION FOR REPLACEMENT PLAN TO ALLOW THE WITHDRAWAL OF GROUND WATER FROM THE DAWSON AQUIFER IN THE KIOWA-BIJOU DESIGNATED GROUND WATER BASIN.

REPLACEMENT PLAN - DETERMINATION OF WATER RIGHT NO. 1588-BD

AQUIFER: DAWSON

APPLICANT: ALICE JOLENE OWENS

In compliance with Section 37-90-107.5, C.R.S. and the Designated Basin Rules, 2 CCR 410-1 ("Rules" or "Rule"), Alice Jolene Owens ("Applicant") submitted an application for a replacement plan to allow the withdrawal of ground water from the Dawson Aquifer that has been allocated by Determination of Water Right No. 1588-BD.

FINDINGS

- Pursuant to Section 37-90-107(7), C.R.S., in a Findings and Order dated May 20, 2008, the Ground Water Commission ("Commission") approved a Determination of a Right to an Allocation of Ground Water, No. 1588-BD, from the Dawson Aquifer ("Aquifer"), summarized as follows.
 - a. The determination quantified an amount of water from beneath 74.5 acres of overlying land generally described as part of the W ½ of the NW ¼ of Section 13, Township 11 South, Range 64 West, 6th P.M., in El Paso County.
 - b. The allowed average annual amount of withdrawal shall not exceed 19.4 acre-feet, which based on an aquifer life of one hundred years results in an amount of water allocated of 1,940 acre-feet (subject to adjustment by the Commission to conform to actual local aquifer characteristics).
 - c. The use of ground water is limited to the following beneficial uses: domestic, stock watering, irrigation, commercial, and replacement.
 - d. In accordance with Rule 5.3.6 the withdrawal of the subject ground water will, within one hundred years, deplete the flow of a natural stream or its alluvial aquifer at an annual rate greater than one-tenth of one percent of the annual rate of withdrawal, the ground water is considered to be not-nontributary, and Commission approval of a replacement plan providing for actual depletion of affected alluvial aquifers and adequate to prevent any material injury to existing water rights in such alluvial aquifers is required prior to approval of well permits for wells to withdraw the subject ground water.
- The subject water is Designated Ground water located within the boundaries of the Kiowa-Bijou Designated Ground Water Basin. The Commission has jurisdiction over the withdrawal of the water by large capacity wells that are permitted pursuant to section 37-90-107(7), C.R.S.
- 3. Withdrawal of the subject ground water would deplete the alluvial aquifer of the Kiowa-Bijou Designated Ground Water Basin, the alluvial aquifer of the Upper Big Sandy Designated Ground Water Basin, and the alluvial aquifer of the Upper Black Squirrel Creek Designated Ground Water Basin, all of which, according to Rules 5.2.4.2, 5.2.7.2, and 5.2.6.2,

Aquifer: Dawson

Applicant: Alice Jolene Owens

respectively, have been determined to be over appropriated. Such depletion would unreasonably impair existing large capacity alluvial rights withdrawing water from those alluvial aquifers.

- 4. Pursuant to Rule 5.6.1. A this plan must be adequate to prevent any material injury to water rights of other appropriators, which for purposes of this plan means large capacity wells withdrawing water from the alluvial aquifer of the Kiowa-Bijou Designated Ground Water Basin, the alluvial aquifer of the Upper Big Sandy Designated Ground Water Basin, and the alluvial aquifer of the Upper Black Squirrel Creek Designated Ground Water Basin.
- 5. Pursuant to Rule 5.3.6.2(C) the amount of replacement water shall provide for the depletion of alluvial water for the first 100 years due to all previous pumping and if pumping continues beyond 100 years, shall replace actual impact until pumping ceases.
- 6. The application for the replacement plan was received by the Commission on September 17, 2019.
- 7. The Applicant proposes to divert 3.36 acre-feet annually from the Dawson Aquifer for a period of 300 years through 7 wells to be located on 7 residential lots on a 38.8-acre parcel described as the SW ¼ of the NW ¼ of Section 13, Township 11 South, Range 64 West, 6th P.M., as shown on Exhibit B. Each Dawson Aquifer well is proposed to divert 0.48 acre-feet of water annually for in-house use in one single family dwelling, irrigation, stock watering, commercial, and replacement.
- 8. At a continuous withdrawal of 3.36 acre-feet annually for 300 years, depletions to the alluvial aquifer systems of the Kiowa-Bijou Designated Ground Water Basin, Upper Big Sandy Designated Ground Water Basin and Upper Black Squirrel Creek Designated Ground Water Basin would steadily increase to 0.214 acre-feet per year in the 300th year, which is equal to 6.36% of pumping, as shown in Exhibit A.
- 9. The Applicant proposes to provide 1.575 acre-feet per year of replacement water to the alluvial aquifer system of the Kiowa-Bijou Designated Ground Water Basin. The proposed source of replacement water is septic and leaching field return flows from the in-house use of the ground water to be pumped under the plan. The Applicant estimates that return flows from each lot will consist of 90% of the water used for in-house purposes. Assuming each lot uses an estimated annual amount of 0.25 acre-feet for in-house use, the return flow per lot would be 0.225 acre-feet annually, and the return flows under the plan would total 1.575 acre-feet per year for all 7 lots at full build out.
- 10. The subject property is located within the drainage of Kiowa Creek, and the return flows will flow to the alluvial aquifer of the Kiowa-Bijou Designated Ground Water Basin. The Applicant proposes to aggregate all replacements to the drainage in which the well or wells will operate, in accordance with Guideline 2007-1.
- 11. Pursuant to Rule 5.6.1.B this plan must be adequate to prevent unreasonable impairment of water quality. Pursuant to Rule 5.6.1.B.1.b, if the replacement source water is from an onsite wastewater treatment system permitted by a local health agency and the applicant demonstrates the source is in compliance with that permit there shall be a rebuttable presumption of no unreasonable impairment of water quality.
- 12. Pursuant to Rule 5.6.1.C this plan, including the proposed uses of the water withdrawn pursuant to the plan, must not be speculative, and must be technically and financially

Aquifer: Dawson

Applicant: Alice Jolene Owens

feasible and within the Applicant's ability to complete. The plan, including the proposed uses of the water withdrawn pursuant to the plan, is not speculative. The plan appears technically and financially feasible and within the Applicant's ability to complete.

- 13. Pursuant to Rule 5.6.1.D this plan must be able to be operated and administered on an ongoing and reliable basis. The plan appears to be able to be operated and administered on an ongoing and reliable basis.
- 14. Pursuant to Rule 5.6.1.F replacement source water must be physically and legally available in time, place and amount to prevent material injury. As determined in Determination of Water Right No. 1588-BD water is currently available in the amounts and for the number of years proposed to be diverted.
- 15. Pursuant to Rule 5.6.1.G the replacement source water must be legally available for use. Records in this office indicate that the Applicant controls the water right to be used as the source of replacement water, consisting of the Applicant's portion of the water allocated by Determination of Water Right No. 1588-BD, the Applicant's portion being 10.1 acre-feet of water per year (based on a 100 year aquifer life), and such water is legally available for use pursuant to this plan.
- 16. In accordance with Sections 37-90-107.5 and 37-90-112, C.R.S., the application was published in the Ranchland News newspaper on December 12, 2019 and December 19, 2019. No objections to the application were received within the time limit set by statute.
- 17. According to Rule 5.6.1:
 - a. The Applicant has the burden of proving the adequacy of the plan in all respects.
 - b. If the applicant meets its burden of proof, the Commission shall grant approval of the plan which shall include any terms and conditions established the Commission.
- 18. The Commission Staff has evaluated the application pursuant to Section 37-90-107.5, C.R.S., and the requirements of Rule 5.3.6.2(C) and Rule 5.6, finds that the requirements have been meet, and the plan may be approved to allow diversions from the Dawson Aquifer if operated subject to the conditions given below.

ORDER

In accordance with Section 37-90-107.5, C.R.S., and the Designated Basin Rules, the Colorado Ground Water Commission orders that the application for a replacement plan to allow the withdrawal of ground water from the Dawson Aquifer underlying 74.5 acres that are the subject of Determination of Water Right no. 1588-BD is approved subject to the following conditions:

- 19. The allowed use of ground water for the well(s) under this plan is in-house use in 1 single family dwelling, irrigation, stock watering, commercial, and replacement, by each of 7 wells to be located on 7 residential lots on a 38.8-acre parcel described as the SW ¼ of the NW ¼ of Section 13. Township 11 South, Range 64 West, 6th P.M., as shown on Exhibit B.
- 20. The allowed annual amount of ground water to be withdrawn from the aquifer by all wells operating under this plan shall not exceed 3.36 acre-feet. The allowed annual amount of water to be withdrawn from each on-lot well shall not exceed 0.48 acre-feet.

Aquifer: Dawson

Applicant: Alice Jolene Owens

21. A totalizing flow meter shall be installed on each well. The well owner shall maintain the meter in good working order.

- 22. Permanent records of all withdrawals of ground water from each well shall be recorded at least annually by the well owners, permanently maintained, and provided to the Commission.
- 23. Pumping under this plan is limited to a period of 300 years. The year of first use of this replacement plan shall be the calendar year of construction of a well permitted pursuant to this plan or permitting of an existing well pursuant to the plan.
- 24. Return flows from in-house use of ground water shall occur through individual on-lot non-evaporative septic systems located within the above described 38.8 acres described as the SW 1/4 of the NW 1/4 of Section 13, Township 11 South, Range 64 West, 6th P.M. The septic systems must be constructed and operated in compliance with a permit issued by a local health agency.
- 25. Replacement of depletions must be provided annually in the acre-feet amounts shown in Exhibit A. Annual replacement requirements may be computed by pro-rating between the values given on Exhibit A, or for simplicity may be taken as the amount shown in the next succeeding 5 year increment.
- 26. The Applicant or their successor(s) are responsible for ensuring that replacement water is provided to the alluvial aquifer as required by this plan. The annual replacement requirement and the annual amount of replacement water provided shall be calculated and reported on a form acceptable to the Commission. The annual amount of replacement water provided must be no less than the annual replacement requirement on a yearly basis. No credit shall be claimed by the Applicant for an oversupply of replacement water provided to the alluvium during previous years.
- 27. The Applicant must provide the required annual amount of replacement water for the first 100 years, or for as long as a well is operated pursuant to this plan, whichever is longer.
- 28. To assure adequate return flows, at least one well must be serving an occupied single-family dwelling that is generating return flows via a non-evaporative septic system before any irrigation or animal watering is allowed to be served by any of the wells.
- 29. So long as at least one well continues to pump and supply an occupied dwelling, the plan's required replacement obligations, shown in Exhibit A, will be met. Should all wells cease pumping for in-house use within the first 100 years, then:
 - a. Water from a well must be delivered directly into the ground in amounts sufficient to provide the required amount of replacement water, using a below ground recharge structure constructed in a manner that prevents evapotranspiration losses from occurring as a result of operation of the structure. OR
 - b. An amended or alternate replacement plan must be applied for and approved that will prevent injury to the water rights of other appropriators.
- 30. The Applicant (and their successors) must gather and maintain permanent records of all information pertaining to operation of this plan, which shall include, but is not be limited

Aguifer: Dawson

Applicant: Alice Jolene Owens

to, those items identified below. The Applicant must submit records to the Commission on forms acceptable to the Commission, on an annual basis for the previous calendar year, by February 15th of the following year.

- a. Identification of all well permits issued and wells constructed under this plan.
- b. The amount of water diverted by each well and all wells in total, both annually and cumulatively since operation of the plan began.
- c. The number of occupied dwellings served by each well.
- f. The return flows occurring from use of all wells operating under the plan, assuming 0.225 acre-feet per year per occupied single family dwelling (90% of the water used for in-house purposes) enters the alluvial aquifer as replacement water.
- g. Any other information the Commission deems relevant and necessary to operation, monitoring, accounting, or administration of the plan.
- 31. The Applicant (and their successors) are fully responsible for the operation, monitoring, and accounting of the replacement plan. In the event a lot with a well permitted or operating pursuant to this plan is sold, identification of the well that was sold and evidence that the new owner has been notified of their responsibilities under the replacement plan shall accompany that year's accounting.
- 32. Any covenants adopted for this subdivision should contain a description of the replacement plan, including the limitations on diversions and use of water for each well and lot, the requirement to meter and record all well pumping, and information on how records are to be reported and the plan is to be administered.
- 33. In the event the permitted well or wells are not operated in accordance with the conditions of this replacement plan, they shall be subject to administration, including orders to cease diverting ground water.
- 34. All terms and conditions of Determination of Water Right No. 1588-BD must be meet.
- 35. Pursuant to Rule 5.6.1. E, a copy of this Findings and Order shall be recorded by the Applicant in the clerk and recorder's records of □ Paso County, so that a title examination of the land on which the structures involved in this plan are located reveals the existence of this plan.

Dated this 24th day of January, 2020.

Twin & Lein

Kevin G. Rein, P.E. Executive Director

Colorado Ground Water Commission

By: Keith Vander Horst Keith Vander Horst, P.E.

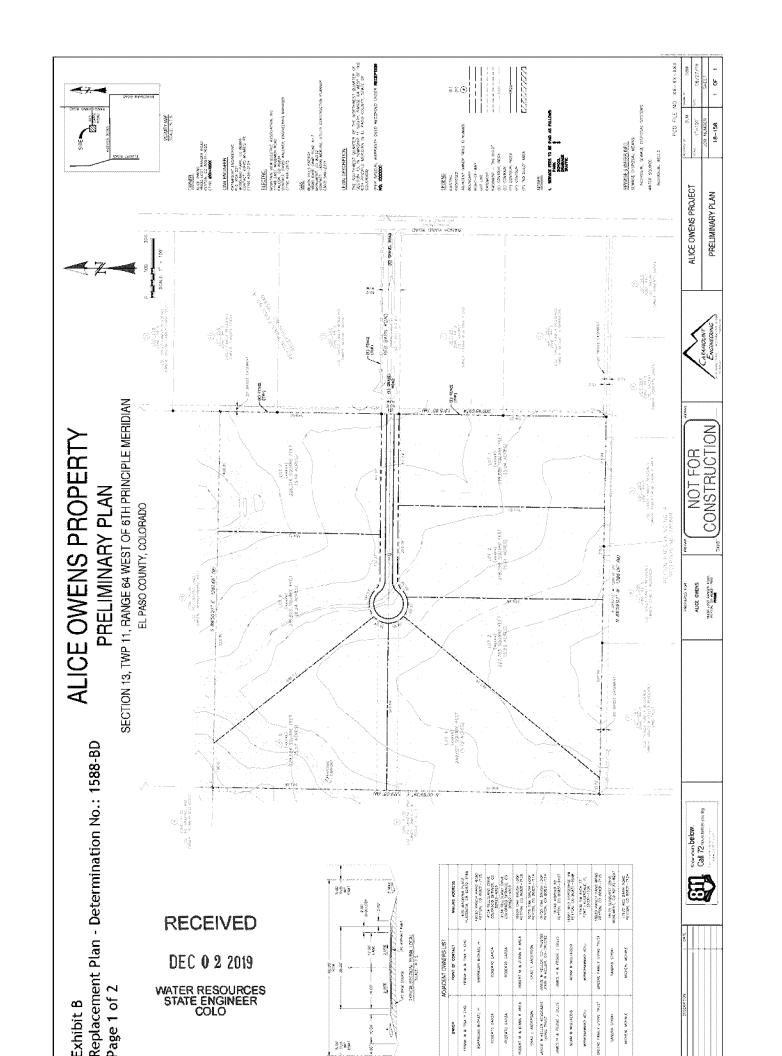
Chief of Water Supply, Designated Basins

F&O1588-BD-RP.docx Prepared by: wad

Replacement Plan - Determination No.: 1588-BD Page 1 of 1 Exhibit A

		Designal	Designated Basin Summary Table for Alice Jolene Owens	ble for A	lice Jolene Ow	rens	
		s in albu bulling rate of s	Fullipitig hate of 3.30 ad e-teet per year for 300 feats from the Dawson aquiler Section(s): Section 13, T11S, R64W, 6th P.M.	11S, R64	eats from the D IW, 6th P.M.	awsori aquiiei	
Year	Pumping (Q) (AF/YR)	Annual Depletion (q) (AF/YR)	Depletion as a % of Pumping (q/Q)	Year	Pumping (Q) (AF/YR)	Annual Depletion (q) (AF/YR)	Depletion as a % of Pumping (q/Q)
τC	3.4	0.000	0.01	155	3.4	0.112	3.34
10	3.4	0.001	0.03	160	3.4	0.116	3.45
15	3.4	0.002	90'0	165	3.4	0.120	3.57
50	3.4	0.004	0.12	170	3.4	0.124	3.68
25	3.4	0.006	0.19	175	3.4	0.128	3.79
30	3.4	0.009	27.0	180	3.4	0.131	3.91
35	3,4	0.012	26.0	185	3.4	0.135	4.02
40	3.4	0.016	0.48	190	3.4	0.139	4.13
45	3.4	0.020	65.0	195	3.4	0.142	4.24
20	3.4	0.024	0.71	200	3.4	0.146	4.35
22	3.4	0.028	0.83	205	3.4	0.150	4.46
99	3.4	0.032	96'0	210	3,4	0.153	4.56
65	3.4	0.036	1.09	215	3.4	0.157	4.67
70	3.4	0.041	1.2.1	220	3.4	0.160	4.77
75	3.4	0.045	1.34	225	3,4	0.164	4,88
80	3.4	0:020	1,47	230	3,4	0.167	4.98
85	3.4	0.054	1.60	235	3.4	0.171	5.09
06	3.4	0.058	1.73	240	3.4	0.174	5.19
92	3.4	0.063	1.86	245	3.4	0.178	5.29
100	3.4	0.067	66'1	250	3.4	0.181	5.39
105	3.4	0.071	2.12	255	3.4	0.185	5.49
110	3.4	0.075	2.24	260	3.4	0.188	5.59
115	3.4	0.080	28'2	265	3.4	0.191	5.69
120	3.4	0.084	5,49	270	3.4	0.194	5.79
125	3.4	0.088	79.7	275	3.4	0.198	5.88
130	3.4	0.092	2.74	280	3.4	0.201	5.98
135	3.4	0.096	2.86	285	3.4	0.204	6.08
140	3.4	0.100	2.98	290	3.4	0.207	6.17
145	3.4	0.104	3.10	295	3.4	0.211	6.27
150	3.4	0.108	3.22	300	3.4	0.214	6.36

Created by Wenli Dickinson, E.I.T. on November 13, 2019
Values for 'Depletion as a % of Pumping' (q/Q) are not calculated when the pumping rate (Q) is changed to anything but zero



Owens Property for Subdivision

