A PORTION OF SECTIONS 13 AND 24, TOWNSHIP 11 SOUTH, RANGE 65 SOUTH, AND A PORTION OF THE WEST HALF SECTON 19, TOWNSHIP 11 SOUTH, RANGE 64 WEST OF THE 6TH P.M. COUNTY OF EL PASO, STATE OF COLORADO

CONTACTS:

<u>DEVELOPER:</u>

WINSOME, LLC 1864 WOODMOOR DRIVE, SUITE 100 MONUMENT, CO 80132 TEL: (719) 476-0800 CONTÀCT: JOSEPH DESJARDIN

PLANNER/LANDSCAPE ARCHITECT:

619 N CASCADE AVENUE, SUITE 200 COLORADO SPRINGS, CO 80903 TEL: (719) 471-0073 EMAIL: ABARLOW@NESCOLORADO.COM CONTACT: ANDREA BARLOW

KIMLEY-HORN AND ASSOCIATES, INC. 2 NORTH NEVADA, SUITE 300 COLORADO SPRINGS, CO 80903 (719) 453-0180

KEVIN.KOFFORD@KIMLEY-HORN.COM

CONTACT: KEVIN KOFFORD

COLORADO SPRINGS, CO 80910 PLANNING REVIEWER:

TEL: (719) 520-6313 EMAIL: NINARUIZ@ELPASOCO.COM **ENGINEERING REVIEWER:** GILBERT LAFORCE

SURVEY: EDWARD JAMES SURVEYING, INC.

COLORADO SPRINGS, CO 80907

CONTACT: JONATHAN TESSIN

EL PASO COUNTY PLANNING

2880 INTERNATIONAL CIRCLE, SUITE

926 ELKTON DRIVE

TEL: (719) 576-1216

TEL: (719) 520-7945 GILBERTLAFORCE@ELPASOCO.COM

EPC DPW STORMWATER TEAM:

(719) 433-4863

(719) 520-6819 EMAIL: BRADWALTERS@ELPASOCO.COM

FALCONFIRE@FALCONFIREPD.ORG

COLORADO DEPARTMENT OF PUBLIC **HEALTH AND ENVIRONMENT:** WATER QUALITY CONTROL DIVISION 4300 CHERRY CREEK DRIVE SOUTH DENVER, CO 80246

Intersection sight distance (feet)^{1, 3}

Intersection sight distance measured from a point on the minor road at 13 feet back from the edge of the major road

pavement ("D") and measured from a height of eye at 3.5 feet on the minor road to a height of object at 3.5 feet on the

³ These values only apply to two-lane roads with stop control, all other situations require special design considerations.

LEGAL DESCRIPTION

COMMENCING AT THE WEST QUARTER CORNER OF SAID SECTION 24, SAID POINT BEING THE POINT OF BEGINNING: THENCE NOO"14'25"E ON THE WEST LINE OF THE NORTHWEST QUARTER OF SAID SECTION 24, SAID LINE ALSO BEING ON THE WEST BOUNDARY OF PARCEL 4, AS RECORDED UNDER RECEPTION NUMBER 218900072, A DISTANCE OF 2636.99 FEET TO THE NORTHWEST CORNER OF SAID SECTION 24; THENCE N89°21'38"E ON THE NORTH LINE OF THE NORTHWEST QUARTER OF SAID SECTION 24, A DISTANCE OF 2633.02 FEET TO THE NORTH QUARTER CORNER OF SAID SECTION 24; THENCE NOO°10'29"E ON THE WEST LINE OF THE SOUTH HALF OF THE SOUTH EAST QUARTER OF SECTION 13, TOWNSHIP 11 SOUTH, RANGE 65 WEST, A DISTANCE OF 1321.95 FEET TO THE NORTHWEST CORNER OF THE SOUTH HALF OF THE SOUTHEAST QUARTER OF SAID SECTION 13: THENCE N89°20'26"E ON THE NORTH LINE OF THE SOUTH HALF OF THE SOUTHEAST QUARTER OF SAID SECTION 13, A DISTANCE OF 1873.37 FEET; THENCE S00°34'43"W A DISTANCE OF 2,706.21 FEET; THENCE S89°15'17"E A DISTANCE OF 769.17 FEET TO A POINT ON THE WEST LINE OF SECTION 19 TOWNSHIP 11 SOUTH, RANGE 64 WEST THENCE S89°15'18"E A DISTANCE OF 1,158.32 FEET TO THE EAST LINE OF THE WEST HALF OF THE WEST HALF OF SAID SECTION 19; THENCE SOO"17'06"W ON THE EAST LINE OF THE WEST HALF OF THE WEST HALF OF SAID SECTION 19. A DISTANCE OF 3.838.66 FEET TO A POINT 30.00 FEET NORTH OF THE SOUTH LINE OF THE SOUTHWEST QUARTER OF SAID SECTION 19; THENCE S89°55'06"W, ON A LINE 30.00 FEET NORTH OF AND PARALLEL WITH THE SOUTH LINE OF THE SOUTHWEST QUARTER OF SAID SECTION 19, ON SAID NORTHERLY RIGHT-OF-WAY LINE, A DISTANCE OF 30.00 FEET TO A POINT ON THE BOUNDARY LINE PARCEL NUMBER RW-36 AS SHOWN IN THE WARRANTY DEED AS RECORDED UNDER RECEPTION NUMBER 213096397; THENCE ON THE BOUNDARY OF SAID PARCEL THE FOLLOWING (3) THREE COURSES:

NO0°17'06"E, 30.00 WEST OF AND PARALLEL WITH THE EAST LINE OF THE WEST HALF C Update. Based on table 2-21 the WEST HALF OF SAID SECTION 19, A DISTANCE OF 5.25 FEET trapolated intersection SSD for 60

2. N89°47'54"W A DISTANCE OF 368.05 FEET ph design speed is 665 feet. 3. S89°14'50"W A DISTANCE OF 603.68 FEET TO A POINT BEING 30.00 FEET NORTH OF TI LINE OF SOUTHWEST QUARTER OF SAID SECTION 19;

Ipdate the subsequent sheets

THENCE S89°55'06"W ON A LINE 30.00 FEET NORTH OF AND PARALLEL WITH THE SOUTH LINE accordingly SOUTHWEST QUARTER OF SAID SECTION 19, ON SAID NORTHERLY RIGHT-OF-WAY LINE A DISTANCE OF 173.03 FEET TO A POINT ON THE EAST LINE OF SAID SECTION 24: THENCE S89°30'15"W ON A LINE 30.00 NORTH OF AND PARALLEL WITH THE SOUTH LI

FEET TO A POINT ON THE WEST LINE OF THE SOUTH NO0°14'17"E ON THE WEST LINE OF SOUTHWEST QUAF Higher Functional Classification Roadway Design Speed OF BEGINNING.

CONTAINING A CALCULATED AREA OF 33,455,315 SQ COLORADO. **BENCHMARK**

A 2.5" ALUMINUM CAP BEING A 30 FOOT WITNESS C major road. SECTION 24, TOWNSHIP 11 SOUTH, RANGE 65 WEST (| 2 At local/local road intersections only, "D" shall be 10 feet and the sight distance shall be measured to the centerline of

BASIS OF BEARING

Know what's **below.**

Call before you dig.

THE WEST LINE OF THE NORTHWEST QUARTER OF SECTION 24, TOWNSHIP 11 SOUTH, RANGE 65 WEST OF THE 6TH/ PRINCIPAL MERIDIAN BEING MONUMENTED ON THE SOUTHERLY END BY A 2-1/2" ALUMINUM CAP STAMPED "LS 28658" AND AT THE NORTHERLY END BY A 3-1/2" ALUMINUM CAP STAMPED "LS 12103" BEING ASSUMED TO BEAR NOO°14'25"E A DISTANCE OF 2636.99 FEET AS SHOWN IN

LAND SURVEY PLAT RECORDED UNDER RECEPTION 218900072 RECORDS OF EL PASO COUNTY.

CHRISTINA FURCHAK

CHRISTINAFURCHAK@ELPASOCO.COM

EPC PCD INSPECTIONS SUPERVISOR: TEM: BRAD WALTERS

FALCON FIRE DEPARTMENT:

AREA: FAL D2 FIRE CHIEF T. HARWIG 7030 OLD MERIDIAN ROAD PAYTON, CO 80831 TEL: (719) 495-4050

TEL: (303) 692-3500

FILING 3 ODGEN ROAD WINSOME WAY AND HODGEN ROAD INTERSECTION VICINITY MAP 1"=2,000'

DESIGN CRITERIA

	HODGEN ROAD	WINSOME WAY
ROADWAY CLASSIFICATION	RURAL MINOR ARTERIAL	RURAL LOCAL (LOW VOLUME)
DESIGN SPEED	60 MPH	30 MPH
POSTED SPEED	55 MPH	30 MPH
€ GRADE (MIN./MAX.)	1.0%/6.0%	1.0%/8.0%
INTERSECTION GRADES (MIN./MAX.)	1.0%/4.0%	1.0%/4.0%
MINIMUM S.S.D HORIZONTAL	570'	200'
MINIMUM S.S.D. VERTICAL (CREST CURVE)/DESIGN K	570'/151	200'/19
MINIMUM S.S.D. VERTICAL (SAG CURVE)/DESIGN K	570'/136 Revise "extrar	e to 200'/37 polated"
MINIMUM S.S.D. INTERSECTION	3570' (INTERPOLATED)	200'
2021 DESIGN TRAFFIC	ADT= 4,000	ADT< 750 VPH
CLEAR ZONE DISTANCE	30'	7' R
DESIGN VEHICLE	WB-67	WB-50/SU- ≰0 ∨

ALL CRITERIA IS REFERENCED FROM THE EL PASO COUNTY ENGINEERING CRITERIA MANUAL ("ECM") UNLESS OTHERWISE STATED.

MOVEMENTS

- 1. SB-EB LEFT TURN (WINSOME WAY TO HODGEN ROAD)-SEE SHEET 2 2. SB-WB RIGHT TURN (WINSOME WAY TO HODGEN ROAD)-SEE SHEET 3 3. EB-NB LEFT TURN (HODGEN ROAD TO WINSOME WAY)- SEE SHEET 4
- 4. WB-NB RIGHT TURN (HODGEN ROAD TO WINSOME WAY)-SEE SHEET 5

SHEET INDE

SHEET TITLE	
COVER SHEET	
SB-EB LEFT TURN	
SB-WB RIGHT TURN	
EB-NB LEFT TURN	
WB-NB RIGHT TURN	
REMOVAL & RESET	
ROADWAY PLAN	
DETAILS	

triping notes.

OWNER'S STATEMENT

THE OWNER/DEVELOPER HAVE READ AND WILL COMPLY WITH THE REQUIREMENTS OF THE GRADING AND EROSION CONTROL PLAN AND ALL OF THE SPECIFIED IN THESE DETAILED PLANS AND SPECIFICATIONS

ld the County standard construction notes and standard signage an

OWNER SIGNATURE

JOE DESJARDIN, DIRECTOR OF ENTITLEMENTS

WINSOME, LLC 1864 WOODMOOR DRIVE, SUITE 100 MONUMENT, CO 80132

ENGINEER'S STATEMENT

THESE DETAILED PLANS AND SPECIFICATIONS WERE PREPARED UNDER MY DIRECTION AND SUPERVISION. SAID PLANS AND SPECIFICATIONS HAVE BEEN PREPARED ACCORDING TO THE CRITERIA ESTABLISHED BY THE COUNTY FOR DETAILED ROADWAY, DRAINAGE, GRADING AND EROSION CONTROL PLANS AND SPECIFICATIONS. AND SAID PLANS AND SPECIFICATIONS ARE IN CONFORMITY WITH APPLICABLE MASTER DRAINAGE PLANS AND MASTER TRANSPORTATION PLANS. SAID PLANS AND SPECIFICATIONS MEET THE PURPOSES FOR WHICH THE PARTICULAR ROADWAY AND DRAINAGE FACILITIES ARE DESIGNED AND ARE CORRECT TO THE BEST OF MY KNOWLEDGE AND BELIEF. I ACCEPT RESPONSIBILITY FOR ANY LIABILITY CAUSED BY ANY NEGLIGENT ACTS, ERRORS OR OMISSIONS ON MY PART IN PREPARATION OF THESE DETAILED PLANS AND SPECIFICATIONS.

VIN KOFFORD, PE (CO #57234) — KIMLEY—HORN AND ASSOCIATES, INC. DATE

EL PASO COUNTY

emove SU-40 and update the

bsequent sheets' Autoturn using

COUNTY PLAN REVIEW IS PROVIDED ONLY FOR GENERAL CONFORMANCE WITH COUNTY DESIGN CRITERIA. THE COUNTY IS NOT RESPONSIBLE FOR THE ACCURACY AND ADEQUACY OF THE DESIGN, DIMENSIONS, AND/OR ELEVATIONS WHICH SHALL BE CONFIRMED AT THE JOB SITE. THE COUNTY THROUGH THE APPROVAL OF THIS DOCUMENT ASSUMES NO RESPONSIBILITY FOR COMPLETENESS AND/OR ACCURACY OF THIS DOCUMENT. FILED IN ACCORDANCE WITH THE REQUIREMENTS OF THE EL PASO COUNTY LAND DEVELOPMENT CODE, DRAINAGE CRITERIA MANUAL VOLUMES 1 AND 2, AND ENGINEERING CRITERIA MANUAL, AS AMENDED.

IN ACCORDANCE WITH ECM SECTION 1.12, THESE CONSTRUCTION DOCUMENTS WILL BE VALID FOR CONSTRUCTION FOR A PERIOD OF 2 YEARS FROM THE DATE SIGNED BY THE EL PASO COUNTY ENGINEER. IF CONSTRUCTION HAS NOT STARTED WITHIN THOSE 2 YEARS, THE PLANS WILL NEED TO BE RESUBMITTED FOR APPROVAL, INCLUDING PAYMENT OF REVIEW FEES AT THE PLANNING AND COMMUNITY DEVELOPMENT DIRECTOR'S

JENNIFER IRVINE, PE COUNTY ENGINEER/ECM ADMINISTRATOR

PCD FILE NO. 2020-SF203

196106002

Kimley-Horn and Associates, In-

CALL UTILITY NOTIFICATION CENTER OF COLORADO 2-BUSINESS DAYS IN ADVANCE YOU DIG. GRADE. OR EXCAVATI HE MARKING OF UNDERGROUND MEMBER UTILITIES

EL PA CONS⁻

DESIGNED BY: KRI

DRAWN BY: KR

CHECKED BY: EJO

DATE: 1/28/202

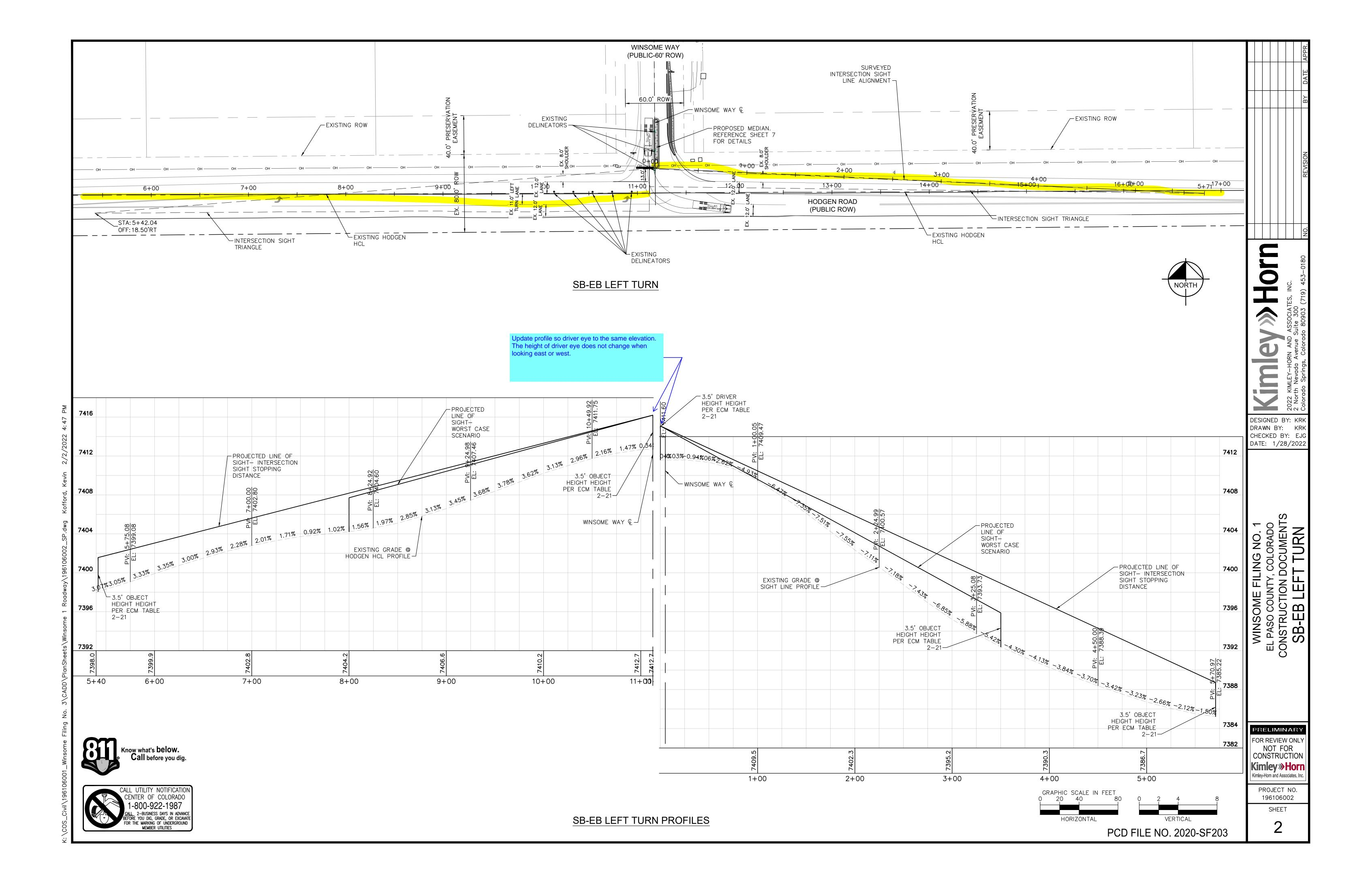
FILING NO. 1
NTY, COLORADO
ON DOCUMENTS
R SHEET

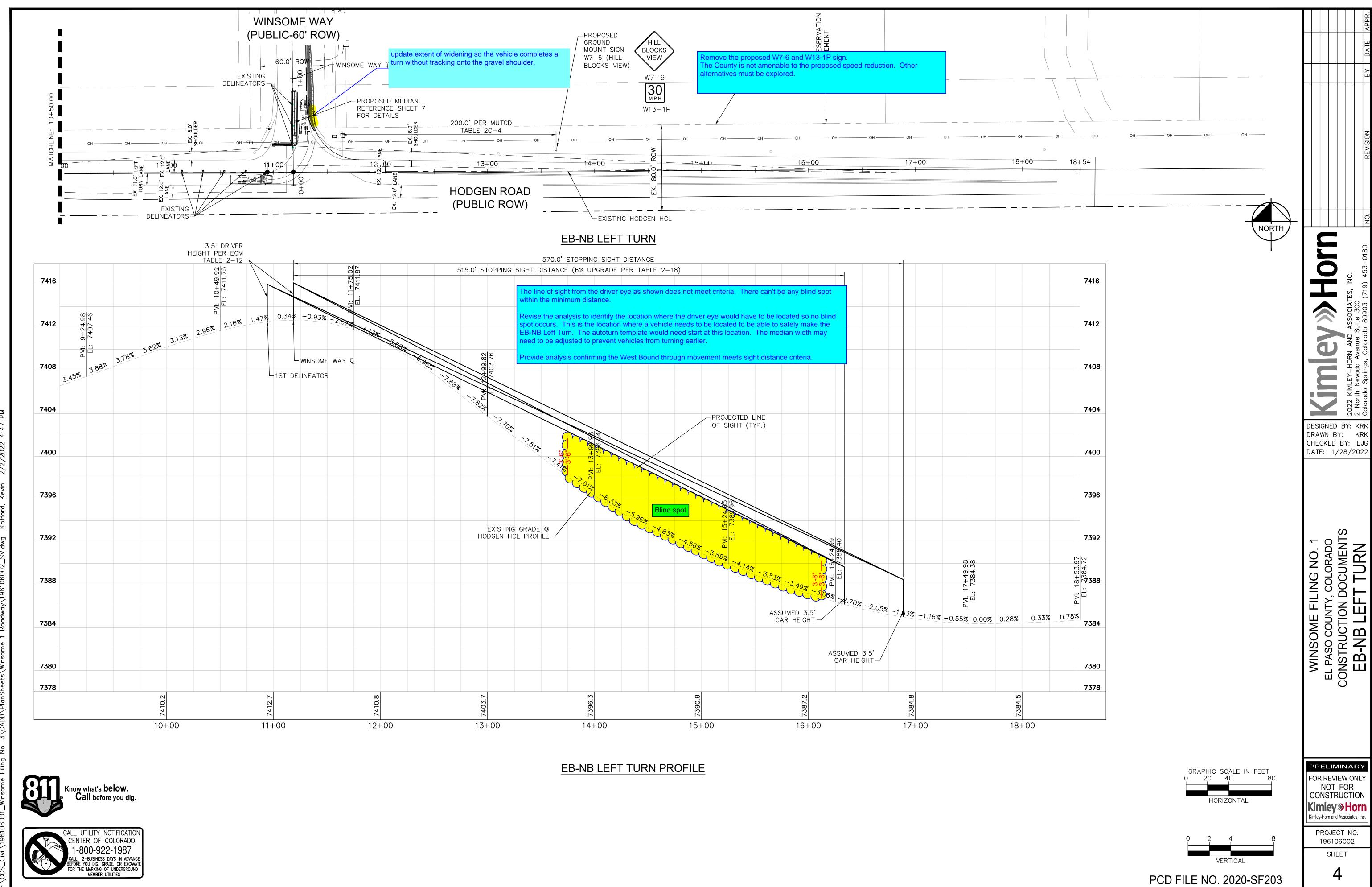
ER.

PRELIMINARY FOR REVIEW ONL' NOT FOR CONSTRUCTION **Kimley** » Horn

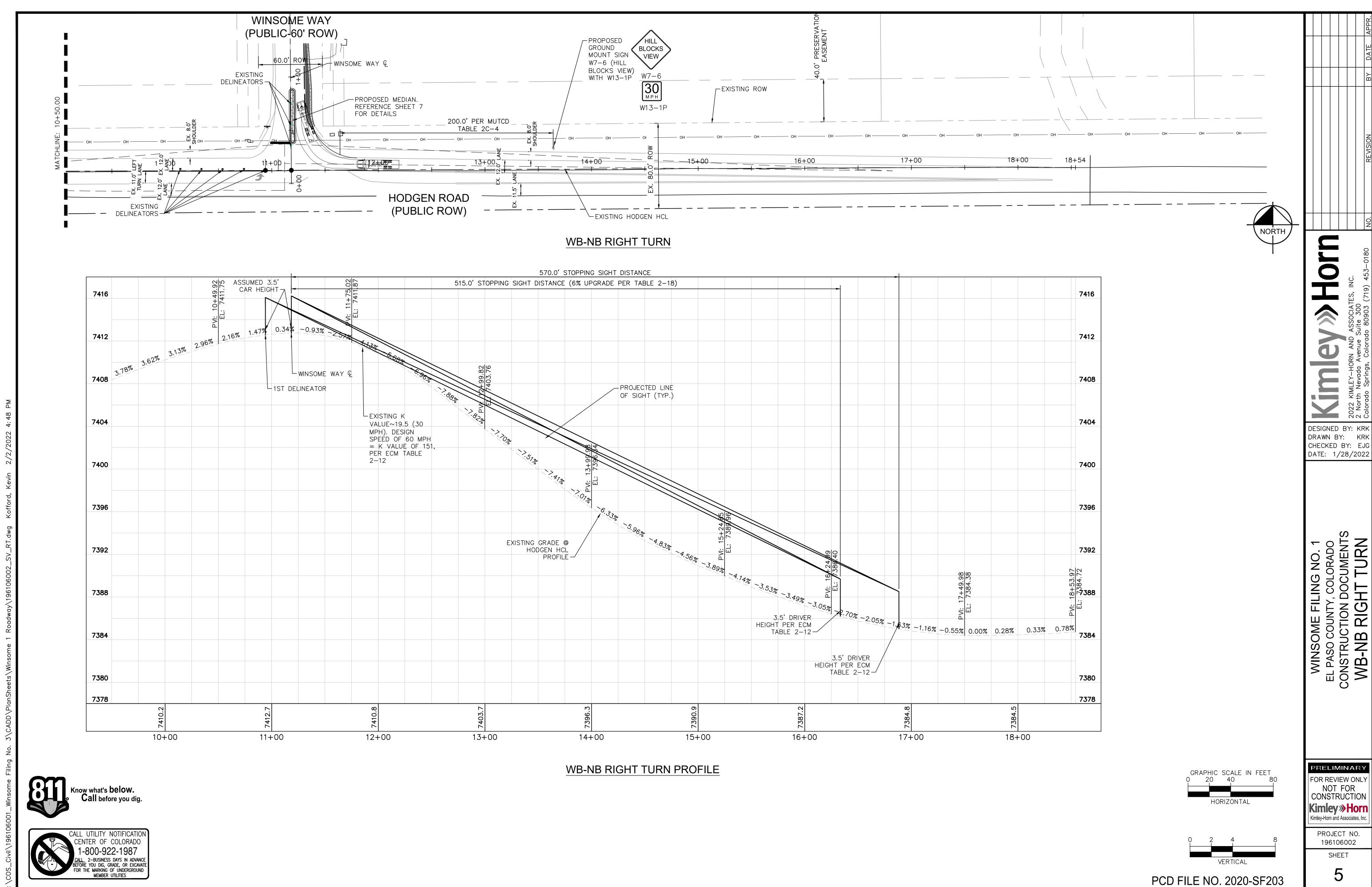
PROJECT NO.

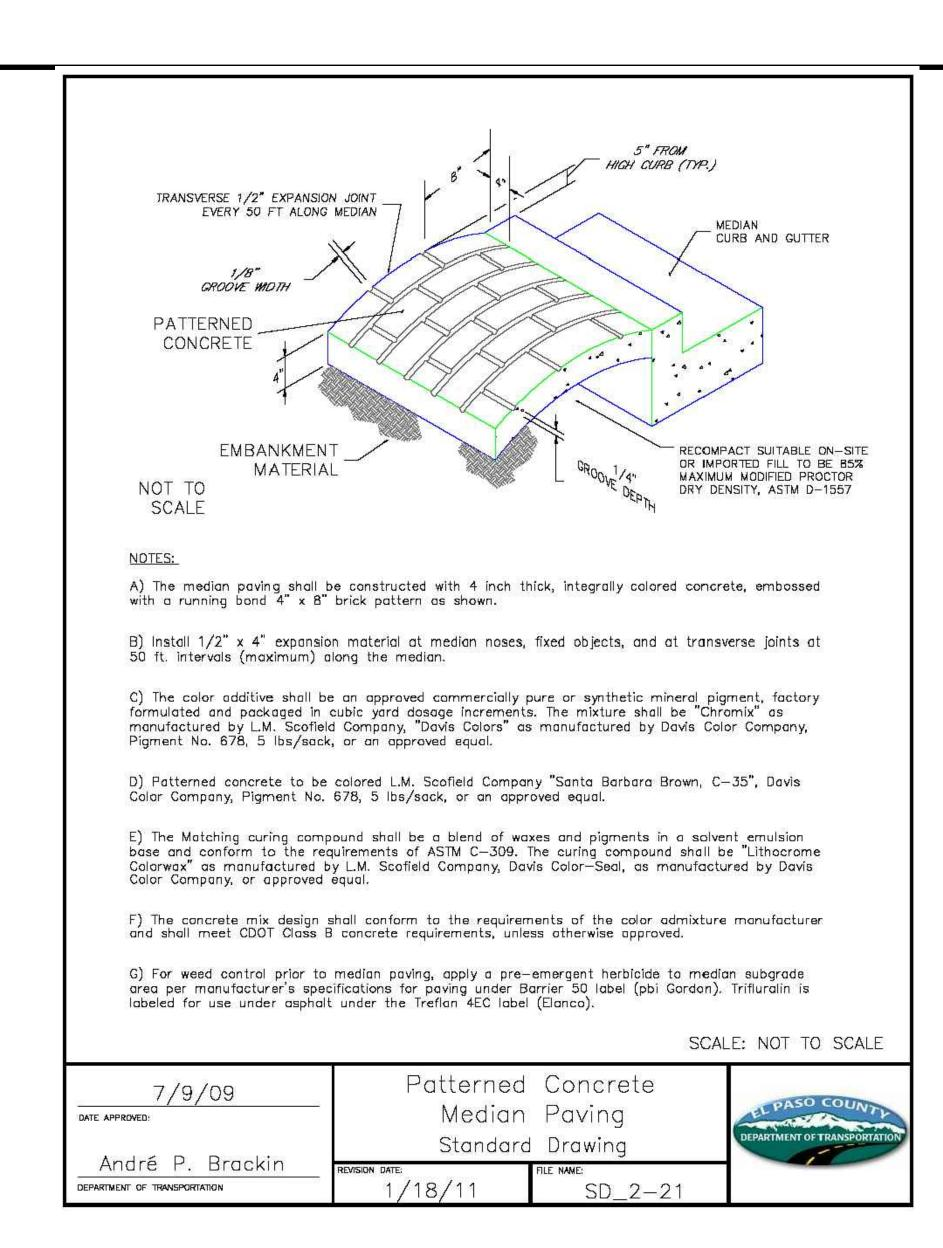
SHEET

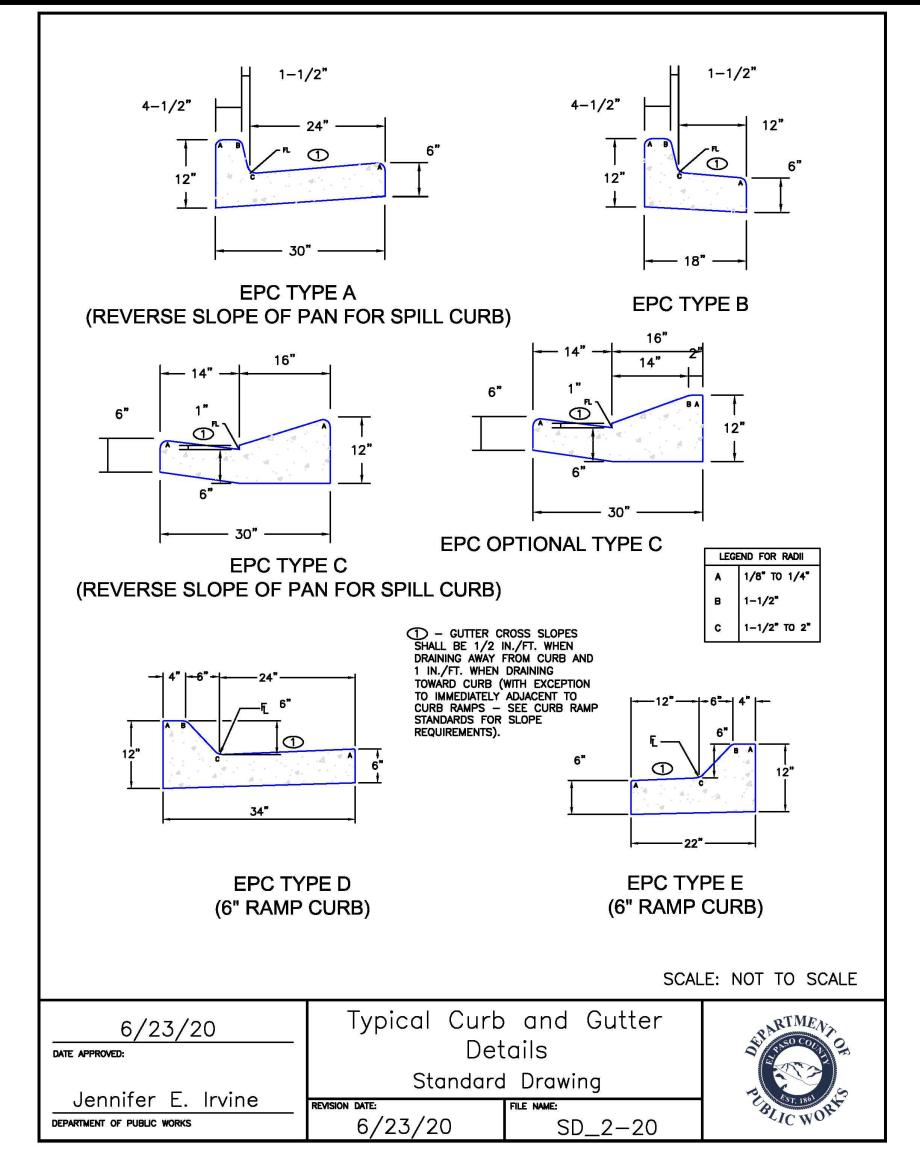




K:\COS Civil\196106001 Winsome Filing No. 3\CADD\







WINSOME FILING NO. 1
EL PASO COUNTY, COLORADO
CONSTRUCTION DOCUMENTS

回座手AILS

DESIGNED BY: KRK

DRAWN BY: KR

CHECKED BY: EJG

DATE: 1/28/2022

SHEET

PRELIMINARY
FOR REVIEW ONLY

NOT FOR CONSTRUCTION

Kimley » Horn Kimley-Horn and Associates, Inc.

PROJECT NO. 196106002