

SOLACE APARTMENTS FILING NO. 2 A REPLAT OF TRACT A, SOLACE APARTMENTS FILING NO. 1 SITE DEVELOPMENT PLAN AND FINAL PLAT LETTER OF INTENT

OWNER/APPLICANT

CS POWERS & GALLEY, LLC 510 S. NEIL STREET CHAMPAIGN, IL 61820 ATTN: –Dane Olmstead

ATTN: –Dane Olmstead PHONE: (734) 216-2577

EMAIL: dolmstead@jacksondearborn.com

ENGINEERING & PLANNING

KIMLEY-HORN AND ASSOCIATES, INC. 2. NORTH NEVADA AVENUE, SUITE 300 COLORADO SPRINGS, CO 80903

ATTN: Eric Gunderson, PE PHONE: (719) 453-0180

EMAIL: eric.gunderson@kimley-horn.com

SURVEYING

BARRON LAND, LLC 2790 N. ACADEMY, BOULEVARD, SUITE 311 COLORADO SPRINGS, CO 80917

ATTN: Spencer Barron PHONE: (719) 360-6827

EMAIL: spencer@barronland.com

REQUEST

On behalf of Jackson Dearborn Partners, request approval of the Site Development Plan (SDP) for Tract A to be re-platted as Lot 2 (Phase 2) and the approval of a 108-unit Multifamily development.

Approval of 7.685-acre the 'Cimarron Hills-Phase 2 Site Development Plan (hereafter, "Plan")', Tract A of approved Solace of Colorado Springs Final Plat (Document No. 221714877) in the RM-12 CAD-O Zone.

PROJECT DESCRIPTION

In compliance with Phase 1 client applicant is applying to continue the development of a single lot (7.680 AC) for a 108-unit multifamily development in the RM-12 Zone, Final development plans will include five (5) – three (3) story buildings, and uncovered surface parking, indoor/outdoor recreation amenities, and open spaces.

Phase 2 is in accordance with Resolution No. 17-118 approved by the Board of County Commissioners

PROPERTY LOCATION, ACREAGE, PARCEL ID INFO, & ZONING

The properties included in the final plat are located at the northwest corner of the Galley Road and Paonia Street intersection. The Plat includes Parcel No. 5407205046 (±13.75AC) known as Lot 1 and Parcel No. 5407205047 (±7.68AC) known as Tract A. Lot One has been approved by the county as Phase 1 to include 234 multifamily units. Subject to approval of a map amendment (re-plat), Tract A is to be identified as Lot 1 of Solace Apartments Filing No. 2, a replat of Tract A, Solace Apartments Filing No. 1 (Phase 2), and shall be for a 108-unit multifamily development.

Property Zone History

The property was rezoned to RM-12 (CAD-O) (Residential Multi-Dwelling, Commercial Airport Overlay District) in 2017 in accordance with Resolution No. 17-118. This Resolution noted that "multifamily development is appropriate at this location, despite being located within the ADNL subzone, as a result of the applicant using construction techniques to decrease indoor noise levels to 30 dB(A) or lower." The Resolution provided a list of conditions and notations of approval which have been observed with this project.

An Administrative Decision was issued July 3, 2017. This Decision pertained to the 125' setback along the north and east zoning district boundaries. As part of the rezone of this property, building setbacks established for the I2 zoning district for the front and rear increase to 125 feet adjacent to residential property. To mitigate potential impacts from the existing industrial properties, the rezone applicant elected to absorb the 125-foot setback requirement which would otherwise burden the neighboring I-2 zoned private properties, preventing them from any future construction.

Per the agreement and approval with Phase 1 (File No. 2032), the applicant also requests with Phase 2 findings of:

- Water sufficiency with respect to water quantity, quality and dependability
- Adequate method of wastewater disposal
- General conformance with the Your El Paso Master Plan through Resolution No. 17-118 approved by the Board of County Commissioners (BOCC)
- General conformance with the County Water Master Plan

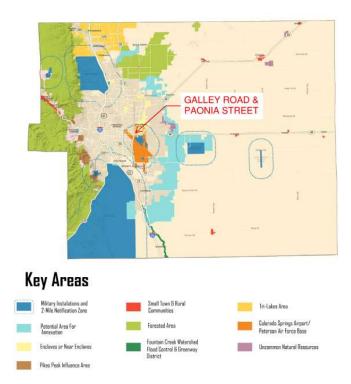
RM-12 ZONING COMPLIANCE:

Development of the site shall be in conformance with the zoning requirements of the RM-12 zone, including landscape buffering/screening requirements of the Code summarized below:

- Maximum density: 12 DU/AC
- Structural Setbacks (from property boundary):
 - Front 15-feetRear: 20-feetSide: 10-feet
- Max Lot Coverage: 70%
- Max Height: 40-feet
- Roadway Landscape Buffers:
 - Principal Arterial: 25-foot buffer/landscape setback (1 tree/25 feet)
 - Non-Arterial: 10 feet (1 tree/30 feet of future Tranquil Glen Grove frontage)
- Buffer Between Non-Residential, Multifamily Residential and Single-Family/Duplex Uses:
 - 15-feet along frontages adjacent to single-family residential uses
 - o 15-feet along residential boundary where compatibility is a concern
 - o 1 tree/25-feet of common property line
 - A minimum 1/3 trees shall be evergreen
- Internal Landscaping Requirements:
 - o A minimum of 15% of the lot or parcel shall be landscaped.
 - A minimum of one tree shall be provided for every 500 square feet of required internal landscape area.

YOUR EL PASO MASTER PLAN CONFORMANCE

The proposed final plat and site plan is in general conformance with the EL Paso County Master Plan as discussed in detail below. The Plat implements the existing RM-12 zone (*PCD File No. SF-20-032*) to create a legal zoning lot for proposed multifamily development. Findings of Master Plan conformance are/have been approved through the preliminary plan application. The Plat is also consistent with general Master Plan and approved Zone Change to implement the multifamily land use for the existing phase 1 and 2 project. Increased market demand for housing is reflected in and consistent with the recent residential infill developments in the county.



The project area lays within: **Enclaves or Near Enclaves** are areas of unincorporated El Paso County that are surrounded on all sides by an incorporated municipality, primarily the City of Colorado Springs. The largest enclave is Cimarron Hills, an urbanized community with nearly 18,000 residents, but there are a number of smaller enclaves around the project area

The enclaves are characterized by areas developed or partially developed in a manner that would require significant improvement for annexation. These include roadway improvements, storm-water improvements and utility infrastructure upgrades. Most enclave areas are accessed by (public)municipal roads, experience the impacts of urban

stormwater runoff, or are otherwise served

by one or more municipal (District) utilities. The character and intensity of new development or redevelopment in these enclaves shall match that of the development in the the surrounding area. This is consistent with the currently approved Phase 1 plans.

It is also recognized that the project area also lays with the **Colorado Springs Airport** overlay. The airport is the second largest in the State of Colorado with continually rising passenger totals and activity. Currently, large amounts of land adjacent to the airport are primed for commercial and industrial development, in part due to the establishment of a Commercial Aeronautical Zone (CAZ). The Board of County Commissioners approved the CAZ to attract local businesses and spur development on the available land. The County should continue to prioritize growth in this area to help expand the Employment Center in unincorporated El Paso County. While the focus is on the Employment Centers, the residential relationships with the Enclave land uses strengthens the county's development of live and work services. the Peterson Air Force Base also utilizes the Colorado Springs Airport for military flight operations and hosts various military activities critical to national security. The County and the pervious plan approvals have also coordinate with the two airport facilities and the related Airport Accident Potential Zone (APZ).

Since the original properties were rezoned to the current CS (Commercial Service) zone from M (Industrial) in 2004, the surrounding area has undergone a substantial change in character from primarily industrial/commercial land uses to a mixed use that comprises of

commercial/retail uses supporting a growing single-family residential market base in the area.

The approved of the RM-12 CAD-O zoning in 2017 (per the approved rezone through phase 1) and planned multifamily land uses and densities are consistent with that growing change in the character of the adjacent commercial, industrial, public and residential land uses. The zone changes over the years continue to fuel the development and redevelopment if the job-centered enclave.

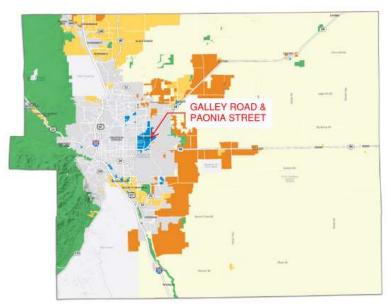


Placetypes



There has also been a substantial ongoing change in the character of the area's development and land use patterns creating a mixed land use character that incorporates commercial, industrial, single & multifamily densities centered at the Powers/Gallev intersection and adjacent corridors This development pattern is consistent with the location and primary and supporting land uses of the Employment Center Placetype and Military Reservation Buffer, shown on the Placetypes Map in the "Your El Paso County Master Plan".

Since the properties were rezoned to the current CS (Commercial Service) zone from M (Industrial) in 2004 and the 2017 zone change to RM-12, the surrounding area has undergone a substantial change in character from primarily industrial/commercial land uses to a mixed use comprised of commercial/retail uses supporting a growing the residential market base.



Areas of Change



Per the Master Plan, this area of the county is identified as a Transition area. This is a fully developed parts of the county that may completely or significantly change in character. In these areas, redevelopment is expected to be intense enough to transition the existing development setting to an entirely new type of development. for example, a failing strip of commercial development could be redeveloped with light industrial, or office uses that result in a transition to an employment hub or business park. Another example of such a transition would be if a blighted suburban neighborhood were to experience redevelopment with significant amounts of multifamily housing or commercial development of a

larger scale in line with a commercial center. As recognized with the previous approved zone change and Phase 1 plans, the area is a dynamic area of change that is be defined by new services and neighborhood opportunities.



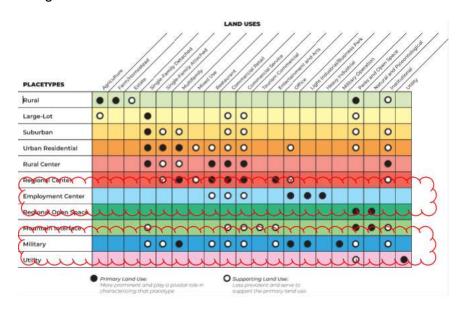
MASTER PLAN CONFORMITY (LAND USE & HOUSING)

Core Principle 1: Manage growth to ensure a variety of compatible land uses that preserve all character areas of the County.

Goal 1.1 - Ensure compatibility with established character and infrastructure capacity.

Land Use

The Your El Paso Master Plan locates this property within an Employment Center, this does now allow multi-family use, however, under the Military Reservation buffer placetype, higher density and multifamily residential uses are identified as a primary land use in this area designation.



The proposed multifamily uses and densities are compatible with the existing and approved residential, commercial, and industrial land use patterns. Plat and Site Development Plan approval will implement development consistent with the intent and goals of the Master Plan. Under the referenced under the Conditions and Notation of Approval item No. 4; Any future or subsequent development and/or use of the property shall be in accordance with the use, density, and dimensional standards of the RM-12 (Residential Multi-Dwelling) zoning district and the applicable sections of the Land <u>Development Code</u> and <u>Engineering Criteria Manual</u>.



Goal 1.3 - Encourage a range of development types to support a variety of land uses. (Addressed together with core principle and goals below)

Core Principle 2: Preserve and develop neighborhoods with a mix of housing types. Goal 2.1 - Promote development of a mix of housing types in identified areas. Goal 2.3 - Locate attainable housing that provides convenient access to goods, services, and employment.

The housing type in the area is characterized by higher urban residential densities including, but not limited to, single family detached & attached, townhome, and apartment densities. These have developed in support of the commercial retail uses surrounding the Powers/Galley intersection. (e.g., McElhinny Subdivision, G & H Subdivision, Creekside Center, Etc.)

The proposed multifamily housing development will provide an additional 108 apartment units to the available rental housing market supply. This housing will create opportunities for individuals and families to find attainable and affordable housing conveniently located near major transportation thoroughfares, which can connect them to employment centers, commercial/retail corridors and nodes, and recreational opportunities throughout the El Paso County region.

According to the Priority Development Areas Map in the Master Plan, the site is located within an Employment Center and Military Reservation Buffer Placetype. Some parts of Cimarron Hills are located in Accident Potential Zones (APZ) for the Colorado Springs Airport, the project recognizes that residential development has been discouraged in some cases in the area. Cimarronin Hills is an Urban Residential placetype, which includes all types of residential, commercial, and employment uses. This was reviewed and approved with Phase 1 of the projects that has defined the current phase of development.

As an identified Urban Residential Placetype, Phase 2 is in accordance with Phase 1 (Project File No. 2032), and approved Resolution No. 17-118. It is understood that the site is an airport overlay zone. Upon the approved Phase 1 Site Development Plan all construction will abide to the overlay regulations.

Consistent with the Master Plan, future development may impact the Peterson Airforce Base and the surrounding area. With that said, it is also understood that this development should consider providing workforce housing in order to broaden the level of housing affordability in the surrounding area and for the local employers. The project development also supports the County Opportunity Zones and Priority Development Areas. Project Objective:

"Overall, the County should prioritize higher-quality redevelopment of any primary or supporting land use for the Urban Residential place type as opportunities arise."

This section still contains errors.
Property is within Employment Center placetype.



The proposed multifamily densities are an appropriate transition at the Powers/Galley intersection which has an existing/approved land use mix of retail and service oriented commercial, light to heavy industrial, light manufacturing, and medium density multifamily uses.

The functionality of the site with respect to access, design, and building orientation. This site will be consistent and compatible with existing conditions such as location and massing of buildings relative to adjacent rights of way and view corridors. The location of community/resident amenities and recreation areas, site design which respects the location as a County/City gateway, as well as, enhancing the overall visual character attractiveness of the area through contemporary building facades and private architectural design standards.

WATER MASTER PLAN CONFORMANCE & CONSIDERATIONS

- Goal 1.1 Ensure an adequate water supply in terms of quantity, dependability and quality for existing and future development.
- Goal 6.0 Require adequate water availability for proposed development.
- Policy 6.0.8 Encourage development patterns and higher density, mixed use developments in appropriate locations that propose to incorporate meaningful water conservation measures.
- Policy 6.0.11

 Continue to limit urban level development to those areas served by centralized utilities.

The development area is located in Region 5 as identified on the El Paso County Water Master Plan Planning Regions Map and is within the Cherokee Metropolitan District (CMD) Service Area. Region 5 consists of areas served by CMD and is not expected to experience significant growth by 2060. However, the District may expand water and sewer service to growth areas outside of Region 5. Cherokee Metro District has sufficient supply and existing infrastructure in the area to serve this infill development. Water quality is good and Cherokee is in compliance with all regulatory limits.

Cherokee Metro District (District) has provided a letter of commitment, issued by the District on August 23, 2022, which is provided with this submittal. A new commitment letter from the District was required for Lot 2 (Phase 2) of this development. A finding of water sufficiency by the County Attorney and the State of Colorado Water Engineer was provided for Lot 1 (Phase 1) with the Preliminary Plan. The District will supply water to the proposed development via its existing water supply system via three connections discussed in the Water Resources Report prepared by JR Engineering. In accordance with the commitment letter provided by the Cherokee Metro District, the following will be the total water demand for Phase 2 which corresponds with 108 units. Irrigation allocation is sufficient for traditional grass landscaping for areas not covered in roads, walkways or structures



Type of Use	Demand (AF/yr)
Domestic	19.4
Irrigation	5.0
Total	24.4

FINAL PLAT DESCRIPTION

The Solace of Colorado Springs Preliminary Plan was approved to develop 348 units in two phases. Preliminary plan of Cimarron Hills Lot 1, Filing No. 1, (Phase 1) proposed 234 units and Lot 1, Filing No. 2 (Phase 2) consisting of 114 units. The Preliminary plan of Lot 1, Filing No. 2 (Phase 2) has been revised to consist of 108 units, combined for a reduced total of 342 units.

To begin the construction phase, Phase 2- a replat of Solace Apartment Filing No. 1- will be required. The development plan will also depict required on and off-site public and private transportation and circulation, stormwater, and/or utility improvements, buffering and screening, final grading and erosion control, and construction plans for on- and off-site improvements.

REVIEW/APPROVAL CRITERIA

- The subdivision is in substantial conformance with the approved preliminary plan;
 The subdivision boundaries are consistent with Solace of Colorado Springs
 Preliminary Plan (SP-20-001). The property is being platted with existing proposed
 densities provided from the current RM-12 zone. The property is currently a
 platted tract and not eligible for development under existing condition until a final
 replat is approved.
- The subdivision is consistent with the subdivision design standards and regulations, and meets all planning, engineering, and surveying requirements of the County for maps, data, surveys, analyses, studies, reports, plans, designs, documents, and other supporting materials;
 - The required reports and plans have been submitted for review against County Subdivision requirements including compliance with applicable LDC, ECM, DCM, and other applicable County, State, and/or federal regulatory requirements.
- 3. A sufficient water supply has been acquired in terms of quantity, quality, and dependability for the type of subdivision proposed, as determined in accordance with the standards set forth in the water supply standards [C.R.S. § 30-28-133(6)(a)] and the requirements of Chapter 8 of this Code;



Cherokee Metropolitan District has committed to provide a sufficient water supply in terms of quantity, quality and dependability needed to meet the domestic and irrigation demand of the proposed development.

- 4. A public sewage disposal system has been established and, if other methods of sewage disposal are proposed, the system complies with State and local laws and regulations, [C.R.S. § 30-28-133(6)(b)] and the requirements of Chapter 8 of this Code; Cherokee Metropolitan District has committed to provide wastewater disposal service that is adequate to meet the wastewater disposal and treatment demands of the proposed development.
- 5. All areas of the proposed subdivision which may involve soil or topographical conditions presenting hazards or requiring special precautions have been identified and that the proposed subdivision is compatible with such conditions [C.R.S. § 30-28-133(6)(c)]; Per studies provided in Phase 1; No areas have been identified as a hazardous soils or topographical concern. The site conditions do support the intended Multifamily use.
- 6. Adequate drainage improvements are proposed that comply with State Statute [C.R.S. § 30-28-133(3)(c)(VIII)] and the requirements of this Code and the ECM; Per the master drainage study provided and approved in Phase 1, all proposed improvements associated with Phase 2 have been accounted for with proposed storm sewer, detention ponds and drainage channels.
- 7. Legal and physical access is provided to all parcels by public rights-of-way or recorded easement, acceptable to the County in compliance with this Code and the ECM;

Per agreements of Phase 1, access to the site will be off Paonia Street, which will be extended north from Galley Road to Paonia Street south of Omaha Boulevard. Site access will be provided via two full movement access points along the extension of Paonia Street east of the residential development. Internal driveways will be private and have been designed to provide convenient and safe circulation throughout the site. Street names have been approved by the El Paso-Teller County 911 and are reflected on the Preliminary Plan and Final Plat of Solace Apartments Filing No. 1. A Transportation Impact Study ("TIS"), dated August 2020, prepared by FHU for the Preliminary Plan, assessed the trips generated by the proposed development in context of 2021 short-term and 2040 long-term background traffic.

Accordance with the TIS, the following is a summary of the findings and recommendations related to the analysis for the development:



- When constructed, this development would generate an estimated 2,547
 vehicle-trips during the day with 160 of these trips occurring during the AM
 peak and 195 trips occurring during the PM peak.
- No improvements to existing Paonia St north of the site are required.
- Based on the results of this analysis, current and future conditions at the intersection of Galley Rd and Paonia St would meet signal warrants. This intersection should be monitored to determine when signalization is necessary. An annual warrant study should be performed, starting with a study approximately 1 month after completion of the intersection reconstruction adding a new north leg. The warrant study should be based upon 10-12 hours of turning movement counts in order to provide actual rather than scaled values, and the evaluation should incorporate the most recent crash history. The proposed development is expected to generate approximately 9 percent of the traffic traveling through the intersection in the short term and 7 percent in the long term. Coordination with the Engineering Manager and/or County Engineer may be required to determine further responsibility of the developer.
- Consideration should be given to restricting the northbound left turn movement at the Galley Rd/Conrad St intersection to reduce congestion at this location.
- Auxiliary turn lanes should be installed along the southbound and eastbound approaches to the Galley Rd/Paonia St intersection and left turn lanes should be provided at the site accesses to Paonia St.
- When the intersection of Galley Rd and Paonia St is reconstructed with a new north leg as an unsignalized intersection, a crosswalk should be striped on the north leg of the intersection, and, when signalized, on the west leg of the intersection.
- McAuliffe Elementary School is within 2 miles of the project site; therefore, missing sidewalk gaps and improvements to existing sidewalks should be made for better access. A six-foot sidewalk will need to be constructed on the north side of Galley Rd between Powers Blvd and east of Paonia St.
- It is acknowledged that the unit count dropped for all these studies by 6 units, which would be less than the demand calculated for Phase 1 report, thus within compliance of any approved report.

Mountain Metropolitan Transit provides bus service in El Paso County. Currently there are existing bus stops located adjacent to the project site. Route #23 runs east/west on Galley Rd and has frequent stops that are less than 0.2 mile apart

8. Necessary services, including police and fire protection, recreation, utilities, and transportation systems, are or will be made available to serve the proposed subdivision;



Police protection is provided by the EL Paso County Sheriff. Fire protection and EMS emergency services are provided by Cimarron Hills Fire Department. Electric and gas services are provided by CSU.

Infrastructure Capacity (Utilities and Urban Services)

Necessary urban services to meet the multifamily demands are available and currently serving adjacent and nearby residential, commercial, industrial land uses and densities. Specific services include water/wastewater, fire protection, emergency ambulatory/medical service (EMS), police protection, public schools for compulsory education, public parks and recreation opportunities, and public drainage/transportation facilities and associated infrastructure.

Public services and utilities are, or will be, provided by the following

• Water & Wastewater Services: Cherokee Metropolitan District (CMD)

Natural Gas: Colorado Springs Utilities
 Electric Service: Colorado Springs Utilities

• Fire Protection: Cimarron Hills Fire Protection District

Public Schools: Colorado Springs District #11
 Library Services: Pikes Peak Library District:
 Roads: El Paso County Road and Bridge
 Police Protection: El Paso County Sheriff's Department
 Special District Services: Constitution Heights Metro District

• Parks, Trails, Open Spaces: El Paso County, City of Colorado Springs, CMD

• Interior Open Space: Owner/Developer

Utility and fire protection commitments and use specific service demands and delivery requirements will be provided at future subdivision phases for the multifamily project. The subsequent subdivision and site development plan submittal and review will include detailed reports and analysis of system or service deficiencies. Impacted service providers will outline respective infrastructure and/or operational needs, in order, to meet projected demands.

- The final plans provide evidence to show that the proposed methods for fire protection comply with Chapter 6 of this Code;
 The plans comply with applicable provisions of Chapter 6 for fire protection and access. Water supply demands for fire suppression will be coordinated with the
 - access. Water supply demands for fire suppression will be coordinated with the Cimarron Hills Fire Department.
- 10. Off-site impacts were evaluated and related off-site improvements are roughly proportional and will mitigate the impacts of the subdivision in accordance with applicable requirements of Chapter 8;
 - A Noise Attenuation report was prepared by ASTI Environmental (ASTI) and submitted with the Preliminary Plan. According to ASTI, "based on the data sources cited in this letter (report) and noise level calculations using HUD



methodology, the required 30 dB(A) reduction and less than 30 dB(A) interior noise will be attained by the proposed development.

11. Adequate public facilities or infrastructure, or cash-in-lieu, for impacts reasonably related to the proposed subdivision have been constructed or are financially guaranteed through the SIA so the impacts of the subdivision will be adequately mitigated;

All required subdivision improvements are financially guaranteed through the SIA to adequately mitigate the subdivision impacts.

- 12. The subdivision meets other applicable sections of Chapter 6 and 8; and The subdivision meets all other applicable Code sections of Chapter 6 and 8.
- 13. The extraction of any known commercial mining deposit shall not be impeded by this subdivision [C.R.S. §§ 34-1-302(1), et seq.]

 No extraction of any known commercial mining deposits will be impeded.