FLYING HORSE NORTH

PRELIMINARY PLAN

2 PARCELS OF LAND BEING A PORTION OF SECTIONS 34, 35, AND 36, TOWNSHIP 11 SOUTH, RANGE 66 WEST, AND A PORTION OF SECTIONS 30 AND 31, TOWNSHIP 11 SOUTH, RANGE 65 WEST OF THE SIXTH PRINCIPAL MERIDIAN, EL PASO COUNTY, COLORADO

LEGAL DESCRIPTION

A PARCEL OF LAND BEING ALL OF SECTION 36 TOWNSHIP 11 SOUTH, RANGE 66 WEST OF THE SIXTH PRINCIPAL MERIDIAN, AND A PORTION OF SECTIONS 30 AND 31, TOWNSHIP 11 SOUTH, RANGE 65 WEST OF THE SIXTH PRINCIPAL MERIDIAN, ALL IN EL PASO COUNTY, COLORADO, BEING MORE PARTICULARLY DESCRIBED AS FOLLOWS:

BASIS OF BEARINGS: THE SOUTH LINE OF THE NORTHEAST QUARTER OF THE SOUTHWEST QUARTER OF SECTION 3, TOWNSHIP 12 SOUTH, RANGE 66 WEST OF THE SIXTH PRINCIPAL MERIDIAN, BEING MONUMENTED AT THE WEST END BY A 2" ALUMINUM CAP STAMPED "24964" AND THE EAST END BY A 2 1/2" ALUMINUM CAP STAMPED "CCES LLC PLS 30118", IS ASSUMED TO BEAR S89°51'39"E, A

COMMENCING AT THE NORTHWEST CORNER OF SECTION 36, TOWNSHIP 11 SOUTH, RANGE 66 WEST OF THE SIXTH PRINCIPAL MERIDIAN, EL PASO COUNTY, COLORADO, SAID POINT BEING THE POINT OF

THENCE N89°06'04"E, ON THE SOUTHERLY BOUNDARY OF HIGH FOREST RANCH FILING NO. 2, RECORDED UNDER RECEPTION NO. 202134767, RECORDS OF EL PASO COUNTY, COLORADO AND THE NORTH LINE

OF NORTHWEST QUARTER OF THE NORTHWEST QUARTER OF SECTION 36. TOWNSHIP 11 SOUTH, RANGE 66 WEST OF THE SIXTH PRINCIPAL MERIDIAN, EL PASO COUNTY, COLORADO, A DISTANCE OF 1332.12 FEET TO THE SOUTHEASTERLY CORNER OF SAID HIGH FOREST RANCH FILING NO. 2, SAID POINT BEING THE WEST SIXTEENTH CORNER OF SAID SECTION 36; THENCE N89°07'00"E, ON THE NORTH LINE OF THE NORTHEAST QUARTER OF THE NORTHWEST QUARTER OF SAID SECTION 36, A DISTANCE OF 1331.92 FEET TO THE NORTH QUARTER CORNER OF SAID THENCE N89°01'18"E, ON THE NORTH LINE OF THE NORTHWEST QUARTER OF THE NORTHEAST QUARTER OF SAID SECTION 36. A DISTANCE OF 1331.92 FEET TO THE EAST SIXTEENTH CORNER OF SAID THENCE N89°03'58"E, ON THE NORTH LINE OF THE NORTHEAST QUARTER OF THE NORTHEAST QUARTER OF SAID SECTION 36, A DISTANCE OF 1332.09 FEET TO THE NORTHEAST CORNER OF SAID SECTION 36; THENCE N89°06'20"E, ON THE NORTH LINE OF THE NORTHWEST QUARTER OF THE NORTHWEST QUARTER OF SECTION 31, TOWNSHIP 11 SOUTH, RANGE 65 WEST OF THE SIXTH PRINCIPAL MERIDIAN, EL PASO COUNTY, COLORADO, A DISTANCE OF 1474-13 FEET TO THE WEST SIXTEENTH CORNER OF SAID SECTION 31 THENCE NO0°08'36"E, ON THE WEST LINE OF THE SOUTHEAST QUARTER OF THE SOUTHWEST QUARTER OF SECTION 30, TOWNSHIP 11 SOUTH, RANGE 65 WEST OF THE SIXTH PRINCIPAL MERIDIAN, EL PASO COUNTY, COLORADO, A DISTANCE OF 1325.48 FEET TO THE SOUTHWEST SIXTEENTH CORNER OF SAID SECTION 30; THENCE N89°03'20"E, ON THE NORTH LINE OF SAID SOUTHEAST QUARTER OF THE SOUTHWEST QUARTER OF SECTION 30, A DISTANCE OF 920.27 FEET TO THE SOUTHWEST CORNER OF THE EASTERLY TWELVE (12) ACRES OF THE NORTHEAST QUARTER OF THE SOUTHWEST QUARTER OF SAID SECTION 30; THENCE N00°08'15"E, ON THE WEST LINE OF SAID EASTERLY (12) TWELVE ACRES OF THE NORTHEAST QUARTER OF THE SOUTHWEST QUARTER OF SECTION 30, A DISTANCE OF 1326.26 FEET TO THE NORTHWESTERLY CORNER OF SAID EAST (12) TWELVE ACRES OF THE NORTHEAST QUARTER OF THE SOUTHWEST QUARTER OF SECTION 30, SAID POINT BEING ON THE NORTH LINE OF SAID NORTHEAST QUARTER OF THE SOUTHWEST QUARTER OF SECTION 30 (HELD MONUMENTS DEPICTED ON LAND SURVEY PLAT DEPOSITED UNDER RECEPTION NO. 91000488 BY BERGE-BREWER & ASSOCIATES, INC ON JULY

THENCE N89°01'31"E, ON THE NORTH LINE OF SAID NORTHEAST QUARTER OF THE SOUTHWEST QUARTER OF SECTION 30, A DISTANCE OF 399.42 FEET TO THE CENTER QUARTER OF SAID SECTION 30; THENCE NO0°08'48"E, ON THE WEST LINE OF THE NORTHEAST QUARTER OF SAID SECTION 30, A DISTANCE OF 2604.74 FEET TO A POINT ON THE SOUTHERLY BOUNDARY OF A PARCEL OF LAND DESCRIBED IN A DOCUMENT RECORDED UNDER RECEPTION NO. 210081316; THENCE ON SAID SOUTHERLY BOUNDARY, THE FOLLOWING (3) THREE COURSES

1. N88°58'45"E, A DISTANCE OF 2270.00 FEET;

3. N88°58'45"E, A DISTANCE OF 299.96 FEET TO A POINT ON A LINE 30.00 FEET WEST OF AND PARALLEL TO THE EAST LINE OF SAID NORTHEAST QUARTER OF SECTION 30:

THENCE S00°00'48"W, ON SAID PARALLEL LINE, A DISTANCE OF 2595.64 FEET TO A POINT ON A LINE 30.00 FEET WEST OF AND PARALLEL TO THE EAST LINE OF THE SOUTHEAST QUARTER SAID SECTION 30; THENCE S00°00'53"W, ON SAID PARALLEL LINE, A DISTANCE OF 2656.67 FEET TO A POINT ON THE SOUTH LINE OF THE SOUTHEAST QUARTER OF THE SOUTHEAST QUARTER OF SAID SECTION 30;

THENCE S89°04'37"W, ON SAID SOUTH LINE, A DISTANCE OF 1290.01 FEET TO THE EAST SIXTEENTH CORNER OF SAID SECTION 31; THENCE S00°00'11"E, ON THE EAST LINE OF THE NORTHWEST QUARTER OF THE NORTHEAST QUARTER OF SAID SECTION 31, A DISTANCE OF 1326.67 FEET TO THE NORTHEAST SIXTEENTH CORNER OF SAID THENCE N89°08'21"E, ON THE NORTH LINE OF THE SOUTHEAST QUARTER OF THE NORTHEAST QUARTER OF SAID SECTION 31, A DISTANCE OF 1289.57 FEET TO A POINT ON A LINE 30.00 FEET WEST OF AND PARALLEL TO THE EAST LINE OF SAID SOUTHEAST QUARTER OF THE NORTHEAST QUARTER OF SECTION 31; THENCE S00°00'54"W, ON SAID PARALLEL LINE, A DISTANCE OF 1328.09 FEET TO A POINT ON THE SOUTH LINE OF THE SOUTHEAST QUARTER OF THE NORTHEAST QUARTER OF SAID SECTION 31, SAID POINT BEING ON THE NORTHERLY BOUNDARY OF COUNTRY VIEW ESTATES, RECORDED UNDER RECEPTION NO. 99011204; THENCE S89°11'15"W, ON SAID SOUTH LINE AND THE NORTHERLY BOUNDARY OF SAID COUNTRY VIEW ESTATES AND ITS WESTERLY EXTENSION, A DISTANCE OF 2608.28 FEET TO THE CENTER QUARTER CORNER THENCE S89°11'00"W, ON THE SOUTH LINE OF THE SOUTHEAST QUARTER OF THE NORTHWEST QUARTER OF SAID SECTION 31, A DISTANCE OF 1320,84 FEET TO THE CENTER-WEST SIXTEENTH CORNER OF SAID THENCE S00°00'34"W, ON THE EAST LINE OF THE NORTHWEST QUARTER OF THE SOUTHWEST QUARTER OF SAID SECTION 31, A DISTANCE OF 1329.16 FEET TO THE SOUTHWEST SIXTEENTH CORNER OF SAID SECTION 31, SAID POINT BEING ON THE NORTHERLY BOUNDARY OF PALMER DIVIDE. RECORDED UNDER RECEPTION NO. 205084216: THENCE S89°24'17"W, ON THE SOUTH LINE OF SAID NORTHWEST QUARTER OF THE SOUTHWEST QUARTER OF SECTION 31 AND SAID NORTHERLY BOUNDARY OF PALMER DIVIDE AND ITS WESTERLY EXTENSION, A DISTANCE OF 1440.81 FEET TO THE SOUTH SIXTEENTH CORNER OF SAID SECTION 31; HENCE S00°28'30"E, ON THE EAST LINE OF THE SOUTHEAST QUARTER OF THE SOUTHEAST QUARTER OF SAID SECTION 36, A DISTANCE OF 1323.57 FEET TO THE SOUTHEAST CORNER OF SAID SECTION 36, SAID POINT ALSO BEING THE NORTHEASTERLY CORNER OF EDMONDS SUBDIVISION, RECORDED IN PLAT BOOK H-3 AT PAGE 60; THENCE S89°20'59"W. ON THE SOUTH LINE OF THE SOUTHEAST QUARTER OF SAID SECTION 36. THE NORTHERLY BOUNDARY OF SAID EDMONDS SUBDIVISION AND THE NORTHERLY BOUNDARY OF CATHEDRAL PINES SUBDIVISION FILING NO. 2, RECORDED UNDER RECEPTION NO. 205164426, A DISTANCE OF 2674.51 FEET TO THE SOUTH QUARTER CORNER OF SAID SECTION 36; THENCE S89°20'35"W, ON THE SOUTH LINE OF THE SOUTHWEST QUARTER OF SAID SECTION 30, CONTINUING ON SAID NORTHERLY BOUNDARY OF CATHEDRAL PINES SUBDIVISION FILING NO. 2 AND ON THE NORTHERLY BOUNDARY OF CATHEDRAL PINES SUBDIVISION FILING NO. 3, RECORDED UNDER RECEPTION NO. 206712390, A DISTANCE OF 2674.51 FEET TO THE SOUTHWEST CORNER OF SAID SECTION 36; THENCE N00°14'34"W, ON THE WEST LINE OF SAID SECTION 36, A DISTANCE OF 5269.38 FEET TO THE POINT OF BEGINNING.

IN ADDITION TO: WEST PARCEL

WEST PARCEL

A PARCEL OF LAND BEING A PORTION OF SECTIONS 34 AND 35, TOWNSHIP 11 SOUTH, RANGE 66 WEST OF THE SIXTH PRINCIPAL MERIDIAN, EL PASO COUNTY, COLORADO, BEING MORE PARTICULARLY DESCRIBED

BASIS OF BEARINGS: THE EAST LINE OF SECTION 35, TOWNSHIP 11 SOUTH, RANGE 66 WEST OF THE SIXTH PRINCIPAL MERIDIAN, BEING MONUMENTED AT THE NORTH END BY A 2 1/2" ALUMINUM CAP STAMPED "22564" AND THE SOUTH END BY A 2 1/2" ALUMINUM CAP STAMPED "9132", IS ASSUMED TO BEAR S00°14'34"E, A DISTANCE OF 5269.38 FEET.

COMMENCING AT THE NORTHEAST CORNER OF SECTION 35, TOWNSHIP 11 SOUTH, RANGE 66 WEST OF THE SIXTH PRINCIPAL MERIDIAN, EL PASO COUNTY, COLORADO, SAID POINT BEING THE POINT OF

THENCE S00°14'34"E, ON THE EAST LINE OF SAID SECTION 35, A DISTANCE OF 523.85 FEET TO A POINT ON CURVE; THENCE ON THE ARC OF A CURVE TO THE LEFT WHOSE CENTER BEARS \$33°01'51"W, HAVING A DELTA OF 38°24'48", A RADIUS OF 535.00 FEET AND A DISTANCE OF 358.69 FEET TO A POINT OF TANGENT;

THENCE S84°37'03"W, A DISTANCE OF 175.44 FEET TO A POINT OF CURVE;

THENCE ON THE ARC OF A CURVE TO THE RIGHT HAVING A DELTA OF 11°13'59", A RADIUS OF 615.00 FEET AND A DISTANCE OF 120.57 FEET TO A POINT OF TANGENT; THENCE N84°08'58"W, A DISTANCE OF 684.98 FEET TO A POINT OF CURVE;

THENCE ON THE ARC OF A CURVE TO THE RIGHT HAVING A DELTA OF 25°13'51", A RADIUS OF 615.00 FEET AND A DISTANCE OF 270.82 FEET TO A POINT OF TANGENT; THENCE N58°55'07"W, A DISTANCE OF 166.51 FEET TO A POINT OF CURVE;

IHENCE ON THE ARC OF A CURVE TO THE LEFT HAVING A DELTA OF 31°18'40", A RADIUS OF 535.00 FEET AND A DISTANCE OF 292.37 FEET TO A POINT OF TANGENT; THENCE S89°46'13"W, A DISTANCE OF 1674.58 FEET TO A POINT OF CURVE; THENCE ON THE ARC OF A CURVE TO THE LEFT HAVING A DELTA OF 24°52'43", A RADIUS OF 1960.00 FEET AND A DISTANCE OF 851.06 FEET TO A POINT OF TANGENT;

THENCE S64°53'30"W, A DISTANCE OF 459.47 FEET TO A POINT OF CURVE; THENCE ON THE ARC OF A CURVE TO THE RIGHT HAVING A DELTA OF 21°22'27", A RADIUS OF 1040.00 FEET AND A DISTANCE OF 387.97 FEET TO A POINT OF TANGENT

THENCE S86°15'57"W, A DISTANCE OF 692.41 FEET TO A POINT OF CURVE;

THENCE ON THE ARC OF A CURVE TO THE LEFT HAVING A DELTA OF 51°05'38", A RADIUS OF 535.00 FEET AND A DISTANCE OF 477.09 FEET TO A POINT OF TANGENT; THENCE S35°10'18"W, A DISTANCE OF 291.93 FEET TO A POINT OF CURVE;

IHENCE ON THE ARC OF A CURVE TO THE RIGHT HAVING A DELTA OF 53°07'49", A RADIUS OF 615.00 FEET AND A DISTANCE OF 570.29 FEET TO A POINT OF TANGENT; THENCE S88°18'07"W, A DISTANCE OF 160.75 FEET TO A POINT ON THE EASTERLY RIGHT OF WAY LINE OF STATE HIGHWAY 83; THENCE NO1°41'53"W, ON SAID EASTERLY RIGHT OF WAY LINE A DISTANCE OF 90.00 FEET TO THE SOUTHWESTERLY CORNER OF LOT 1 AS PLATTED IN WESCOTT FIRE STATION NO. 3, RECORDED UNDER

RECEPTION NO. 212713192 RECORDS OF EL PASO COUNTY, COLORADO,

THENCE ON THE SOUTHERLY, EASTERLY AND NORTHERLY BOUNDARY OF SAID LOT 1 THE FOLLOWING (5) FIVE COURSES;

1.N88°18'07"E, A DISTANCE OF 165.75 FEET TO A POINT OF CURVE;

2.ON THE ARC OF A CURVE TO THE LEFT HAVING A DELTA OF 54°10'43", A RADIUS OF 460.00 FEET AND A DISTANCE OF 434.97 FEET TO A POINT OF REVERSE CURVE; 3.ON THE ARC OF A CURVE TO THE RIGHT HAVING A DELTA OF 15°19'05", A RADIUS OF 560.00 FEET AND A DISTANCE OF 149.72 FEET TO A POINT ON CURVE; 4 N38°00'00"W. A DISTANCE OF 141 67 FEFT

5.S88°20'00"W, A DISTANCE OF 587.56 FEET TO A POINT ON THE EASTERLY RIGHT OF WAY OF SAID STATE HIGHWAY 83:

THENCE ON SAID EASTERLY RIGHT OF WAY THE FOLLOWING (3) THREE COURSES;

1.N01°41'53"W, A DISTANCE OF 446.49 FEET;

2.N00°02'53"W, A DISTANCE OF 245.49 FEET TO A POINT ON CURVE; 3.ON THE ARC OF A CURVE TO THE RIGHT WHOSE CENTER BEARS S87°06'46"E, HAVING A DELTA OF 07°31'38", A RADIUS OF 1380.65 FEET AND A DISTANCE OF 181.38 FEET TO A POINT ON CURVE, SAID POINT BEING THE SOUTHWESTERLY CORNER OF HIGH FOREST RANCH FILING NO. 1, RECORDED UNDER RECEPTION NO. 201036672, SAID POINT ALSO BEING ON THE NORTH LINE OF THE NORTHWEST QUARTER OF THE NORTHEAST QUARTER OF SECTION 34, TOWNSHIP 11 SOUTH, RANGE 66 WEST OF THE SIXTH PRINCIPAL MERIDIAN, EL PASO COUNTY, COLORADO;

THENCE N89°54'54"E, ON THE SOUTHERLY BOUNDARY OF SAID HIGH FOREST RANCH FILING NO. 1, AND SAID NORTH LINE OF THE NORTHWEST QUARTER OF THE NORTHEAST QUARTER OF SECTION 34, A DISTANCE OF 584.61 FEET TO THE EAST SIXTEENTH CORNER OF SAID SECTION 34; THENCE S89°57'36"E, ON THE NORTH LINE OF THE NORTHEAST QUARTER OF THE NORTHEAST QUARTER OF SAID SECTION 34 AND CONTINUING ON SAID SOUTHERLY BOUNDARY OF HIGH FOREST RANCH FILING NO. 1, A DISTANCE OF 1319.30 FEET TO THE NORTHEAST CORNER OF SAID SECTION 34; THENCE N89°46'13"E, CONTINUING ON SAID SOUTHERLY BOUNDARY OF HIGH FOREST RANCH FILING NO. 1 AND ON THE NORTH LINE OF THE NORTHWEST QUARTER OF SECTION 35, TOWNSHIP 11 SOUTH, RANGE 66 WEST OF THE SIXTH PRINCIPAL MERIDIAN, EL PASO COUNTY, COLORADO, A DISTANCE OF 2660.56 FEET TO THE NORTH QUARTER CORNER OF SAID SECTION 35; THENCE N89°45'50"E, CONTINUING ON SAID SOUTHERLY BOUNDARY OF HIGH FOREST RANCH FILING NO. 1, ON THE NORTH LINE OF THE NORTHEAST QUARTER OF SAID SECTION 35 AND THE SOUTHERLY BOUNDARY OF HIGH FOREST RANCH FILING NO. 2, RECORDED UNDER RECEPTION NO. 202134767, A DISTANCE OF 2048.33 FEET;

THENCE ON SAID SOUTHERLY BOUNDARY OF HIGH FOREST RANCH FILING NO. 2, THE FOLLOWING (5) FIVE COURSES:

1.N44°21'15"E, A DISTANCE OF 120.12 FEET; 2.N27°42'44"E, A DISTANCE OF 30.37 FEET

3.N83°51'56"E, A DISTANCE OF 62.76 FEET: 4 S79°32'21"E A DISTANCE OF 69 45 FEET 5.S46°40'23"E, A DISTANCE OF 153.82 FEET TO A POINT ON SAID NORTH LINE OF THE NORTHEAST QUARTER OF SAID SECTION 35;

THENCE N89°48'10"E, ON SAID SOUTHERLY BOUNDARY OF HIGH FOREST RANCH FILING NO. 2 AND SAID NORTH LINE OF THE NORTHEAST QUARTER OF SECTION 35, A DISTANCE OF 270.47 FEET TO THE POINT OF

CONTAINING A CALCULATED AREA OF 70.926 ACRES.

LEGAL DESCRIPTION STATEMENT:

I, DOUGLAS P. REINELT, A LICENSED PROFESSIONAL LAND SURVEYOR IN THE STATE OF COLORADO, DO HEREBY STATE THAT THE ABOVE LEGAL WAS PREPARED UNDER MY RESPONSIBLE CHARGE AND ON THE BASIS OF MY KNOWLEDGE, INFORMATION AND BELIEF, IS CORRECT

DOUGLAS P. REINELT, PROFESSIONAL LAND SURVEYOR COLORADO P.L.S. NO. 30118 FOR AND ON BEHALF OF CLASSIC CONSULTING

ENGINEERS AND SURVEYORS

GENERAL NOTES:

1. All roads will be asphalt with gravel shoulders. 2. Drainage easements will be shown on Final Plats

3. Purchasers of lots within this subdivision are hereby alerted that these lots contain storm water conveyance paths. Said purchasers acknowledge acceptance of these flows onto, and through, these lots. the purchaser of these lots shall be responsible for maintaining these paths and for providing measures to eliminate erosion, if such should occur. 4. This property is subject to the findings summary and conclusions of a geologic hazard report prepared by Entech dated february 22, 2016. A copy of said report has been

submitted with the zone change request for Flying Horse North PUD. Contact the El Paso County Land use review team, if you would like to review said report. 5. Development Requirements: Maximum lot coverage: twenty (20) percent

Maximum building height: thirty-five (35) feet. The golf clubhouse or recreational facility may have a maximum height of forty-five (45) feet. C. Setback minimums:

a. Front yard: thirty (30) feet minimum b. Side yard: ten (10) feet minimum

Corner lot: the side yard setback for the side street yard shall be twenty (20) feet minimum c. Rear yard: thirty-five (35) feet minimum

Minimum Lot Size: 2.5 Acres Accessory buildings must comply with the setbacks established above, except that the rear yard setback may be reduced to twenty (20) feet for any lots that do not abut a public street or the golf course. Accessory structures are governed by architectural covenants regarding building colors and materials to be consistent with the primary

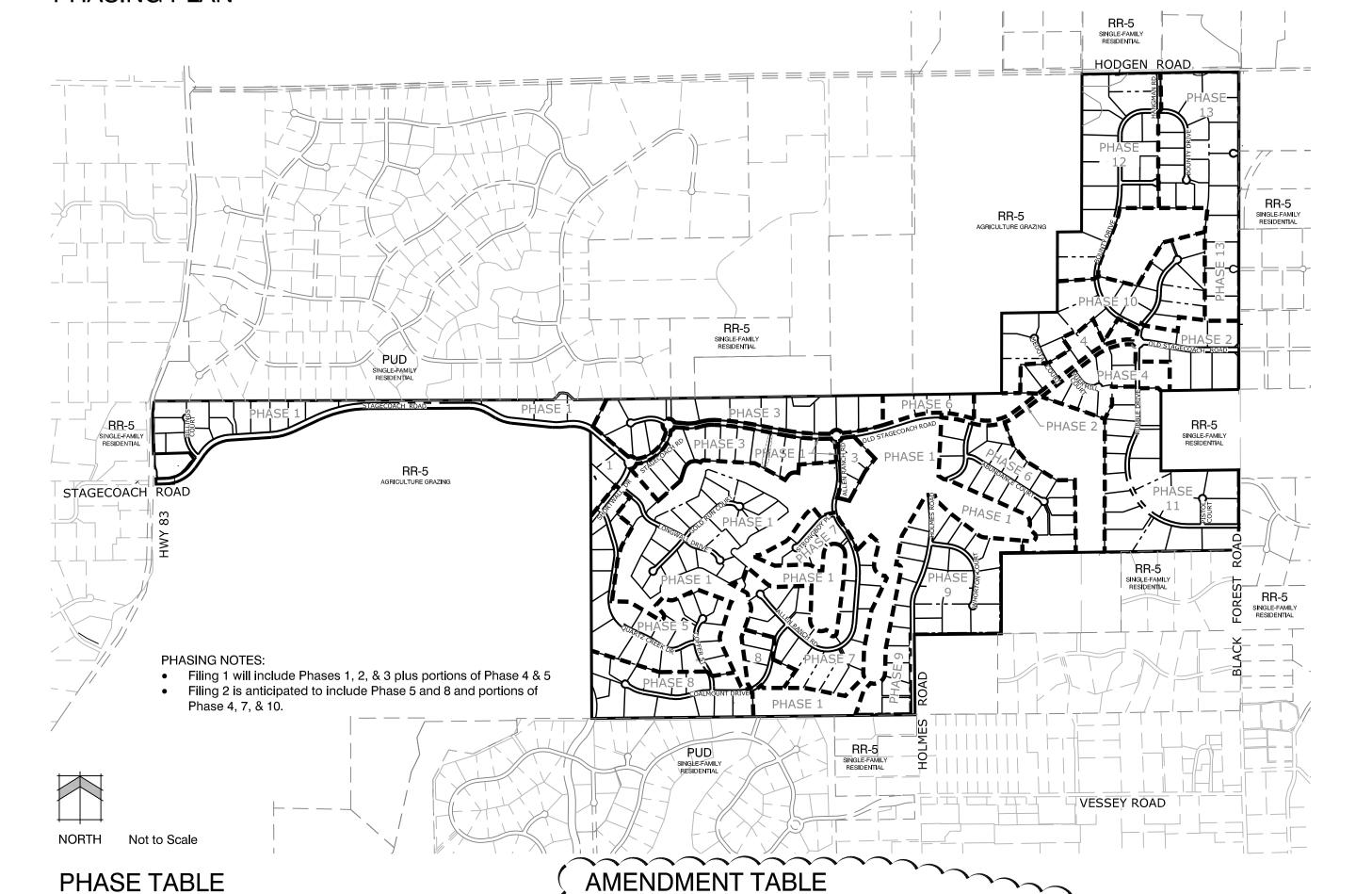
7. Lots 6-8 shall only be accessed off of Stagecoach Raod from the shared private access easement. 8. Lots 6-15, 41-44, & 73: Driveway design must provide for turnaround on lot to preclude vehicles from backing onto Stagecoach Road. No other lots may have direct access to

6. All development of lots are subject to the development guidelines and provisions of the approved PUD Resolution File No#216145436 and PUD Rec. 217032585.

9. Lot access restrictions will be shown on Final Plats.

10. Final Plats may contain more than one phase and may not be sequenced as shown on the Phasing Plan Diagram.

PHASING PLAN



OWNER / MAINT.

PHASE NO.	NUMBER OF LOTS	ACREAGE		INDEX	DATE	REVISIONS
1	(39)	377		<u> </u>	02-12-2019	Added lot line, splits Lot 35 into two lots (35 & 36) Lot number 36 no longer omitted. Corrections to Phase Table
2	7	44				
3	29)	116	(
4	15	46	'ummunum			
5	22	75				
6	23	73				
7	27	87				
8	16	61				
9	28	96				
10	20	79				
11	20	96				
12	17	92				
13	20	84				

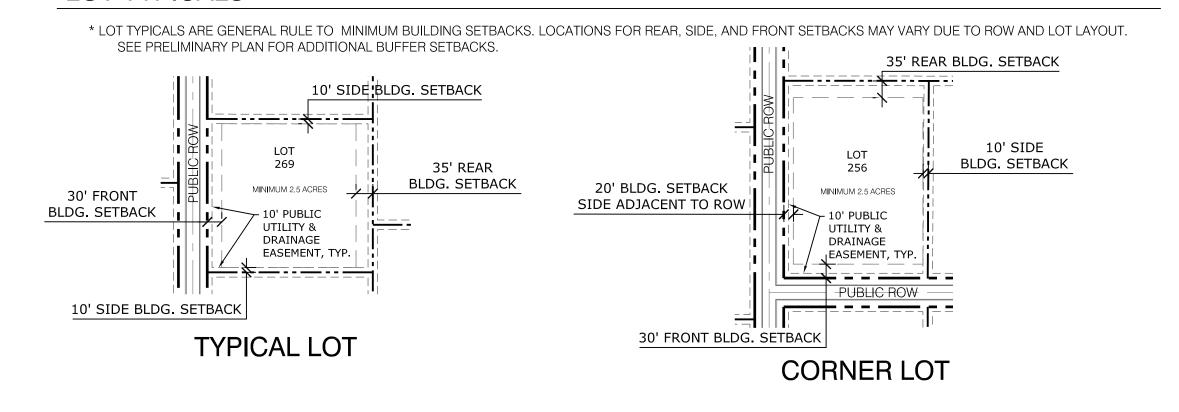
TRACT TABLE

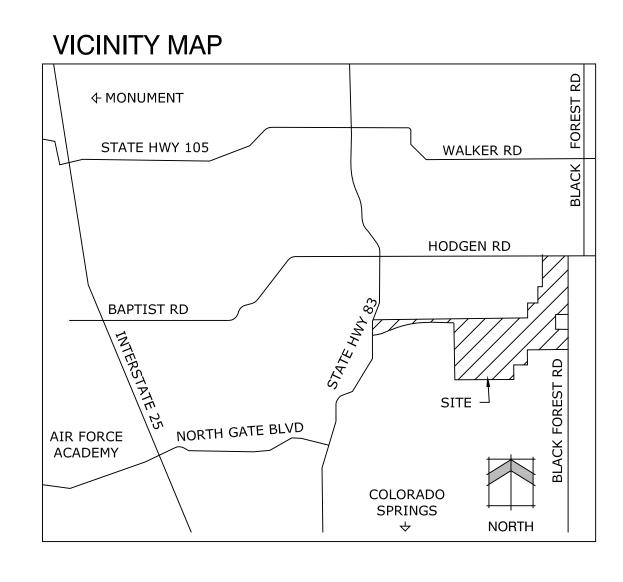
TRACT NO.

110.01.110.	OOL / ALLOWED OTHOG TOTILE		
FILING 1			
Α	A OPEN SPACE		
С	OPEN SPACE	HOA	
B, E, F, H, I	DRAINAGE AND OPEN SPACE / DRAINAGE STRUCTURE	НОА	
D, G	FUTURE RIGHT OF WAY / STREET	EPC	
J, K, L, M	J, K, L, M GOLF COURSE / CLUB HOUSE, MAINTENANCE BUILDING, RESTROOMS, SHELTERS		
N, O	SIGN / SIGNS	HOA	
P, Q	ADDL. RIGHT OF WAY DESIGNATION (BLACK FOREST) / STREET	EPC	
R	ADDL. RIGHT OF WAY DESIGNATION (HWY 83) / STREET	CDOT	
FUTURE FILINGS			
S, T, U, V	GOLF COURSE / CLUB HOUSE, MAINTENANCE BUILDING, RESTROOMS, SHELTERS	OWNER OF RECORD	
W	W DRAINAGE AND OPEN SPACE / DRAINAGE STRUCTURES		
X, Y	DRAINAGE AND OPEN SPACE / DRAINAGE STRUCTURES	HOA	
Z, AA	OPEN SPACE	HOA	
BB, CC, DD	BB, CC, DD OPEN SPACE, FUTURE PARK / RESTROOMS, SHELTERS, MAINTENANCE BUILDINGS		
EE, FF	EE, FF FUTURE RIGHT OF WAY / STREET		
GG, HH, II, JJ, KK, LL, MM	ADDL. RIGHT OF WAY DESIGNATION (BLACK FOREST) / STREET	EPC	
	OWNERSHIP OF ALL TRACTS TO BE CONVEYED BY SEPARATE INSTRUMENT		

USE / ALLOWED STRUCTURES

LOT TYPICALS*





SITE DATA

OWNER / SUBDIVIDER:

PRI2 LLC 6385 Corporate Drive, Suite 200 Colorado Springs, CO 80919

APPLICANT:

N.E.S. Inc. 619 N Cascade Ave., Suite 200 Colorado Springs, CO 80903

SITE ACREAGE: **ZONING:**

PROPOSED LAND USE:

PUD 985.0 AC, 283 Lots, Residential Lots: Gross Density: 0.200 DU/AC

1417.751 AC

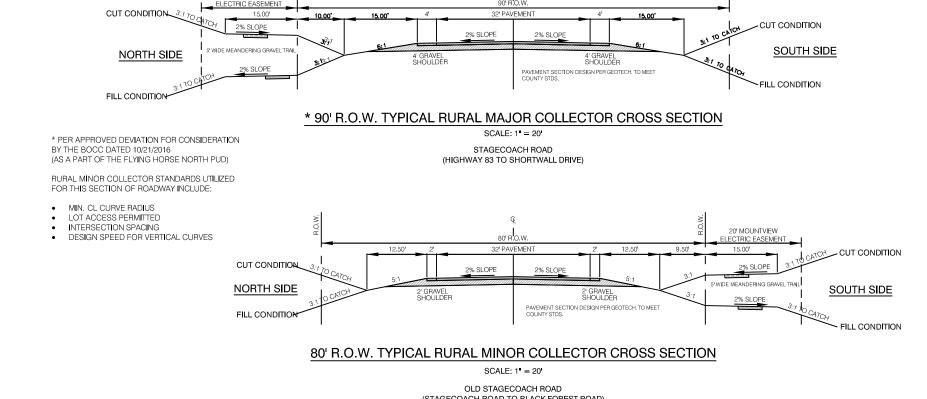
208.0 AC

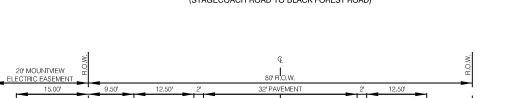
Net Density: 0.287 DU/AC -Minimum lot size: 2.50 AC Open Space Tracts: 324.1 AC, 22.8% of site

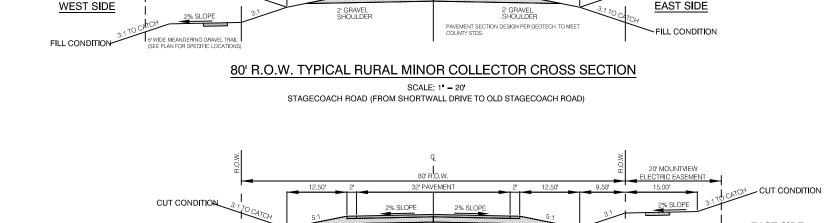
-Private Open Spaces: 6.6 AC

-Recreation (Golf):

STREET SECTIONS

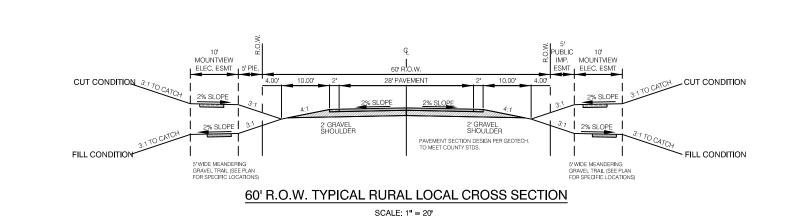






80' R.O.W. TYPICAL RURAL MINOR COLLECTOR CROSS SECTION SHORTWALL DRIVE

SHOULDER



SHEET INDEX

Cover Sheet Sheet 1 of 6: PP Overall Site Plan Sheet 2 of 6: PP1 Preliminary Plan and Street Sections Sheet 3 of 6: PP2 Preliminary Plan Sheet 4 of 6: PP3 Preliminary Plan Sheet 5 of 6: PP4 Preliminary Plan & Street Sections Sheet 6 of 6:

Land Planning Landscape Architecture 619 N. Cascade Avenue, Suite 200 Colorado Springs, CO 80903 Tel. 719.471.0073

Fax 719.471.0267

www.nescolorado.com

© 2012. All Rights Reserved.

FLYING HORSE

PRELIMINARY PLAN MINOR AMENDMENT


PROJECT MGR: J. MAYNARD, J. ROMERO PREPARED BY: K. MARSHALL

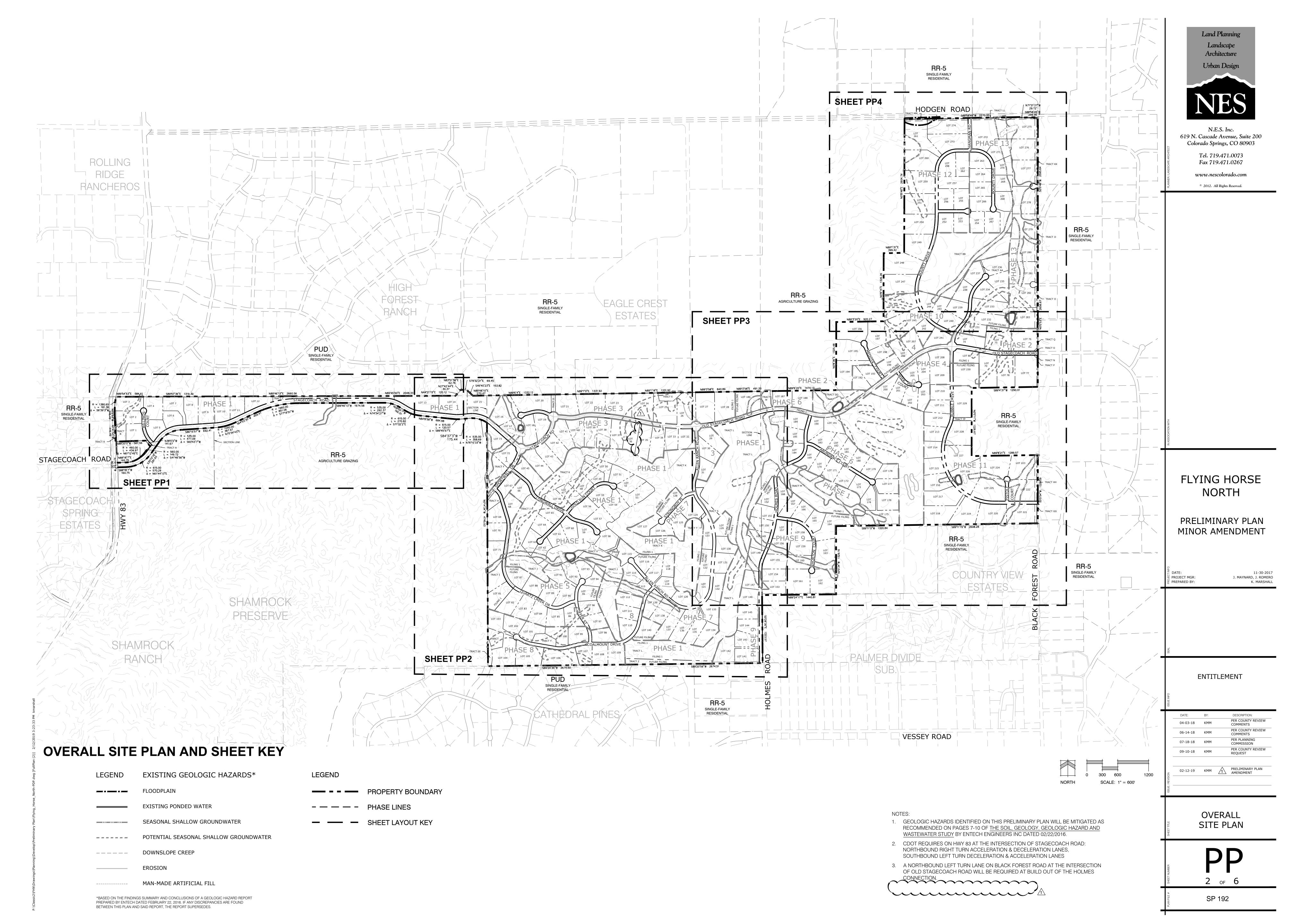
ENTITLEMENT

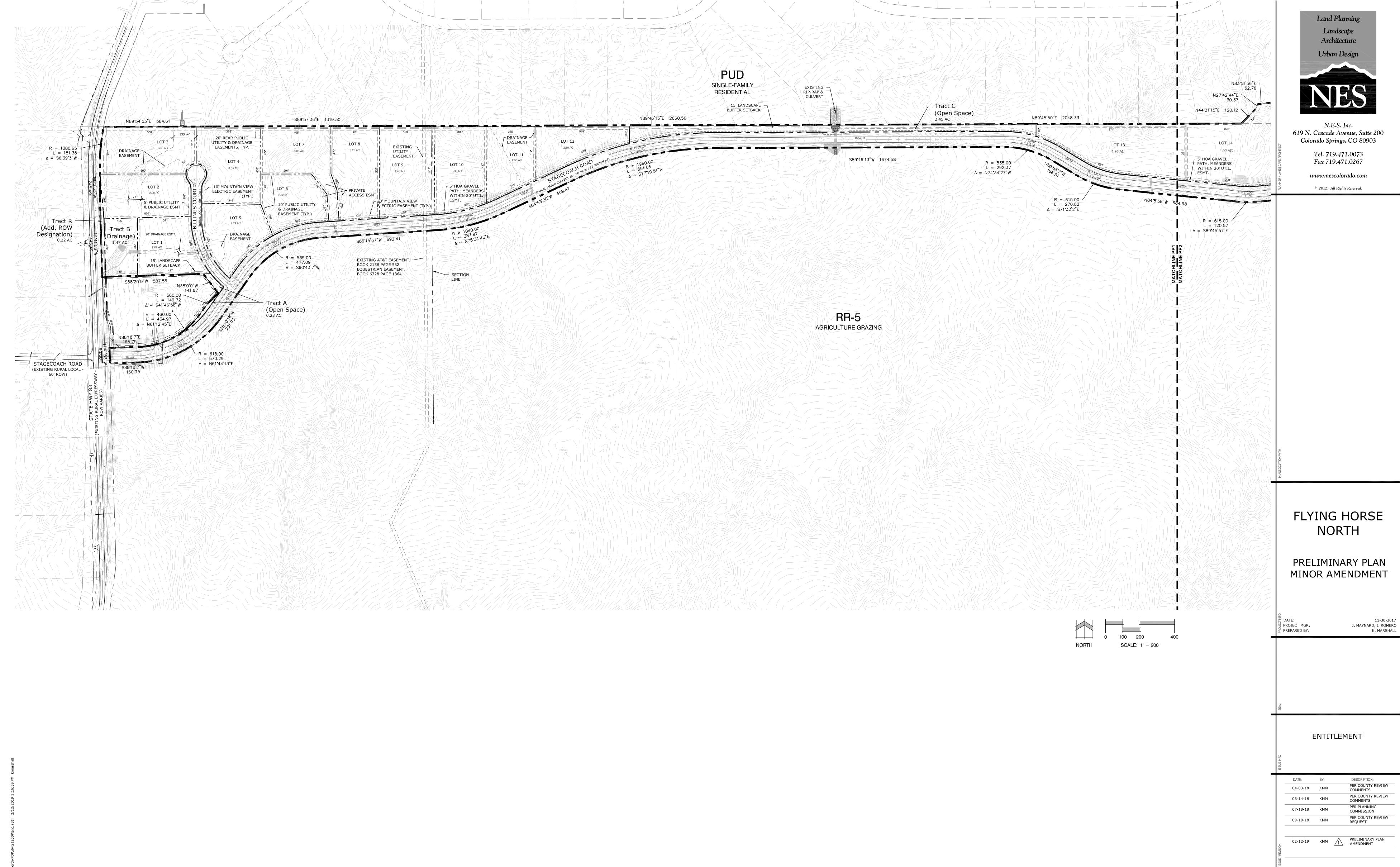
DESCRIPTION: PER COUNTY REVIEW 04-03-18 KMM COMMENTS PER COUNTY REVIEW 06-14-18 KMM COMMENTS PER PLANNING 07-18-18 KMM PER COUNTY REVIEW 09-10-18 KMM REQUEST

PRELIMINARY PLAN

COVER SHEET







PRELIMINARY PLAN

SP 192

