ENG-SF22025-R1-CDs.pdf Markup Summary

8/29/2022 2:47:18 PM (1)



Subject: Cloud+ Page Index: 1

Date: 8/29/2022 2:47:18 PM Author: eschoenheit

Color: Layer: Space:

PCD File # 22-025

8/29/2022 2:50:12 PM (1)



Subject: Cloud+ Page Index: 1

Date: 8/29/2022 2:50:12 PM

Author: eschoenheit

Color: Layer: Space:

These GEC plan standard notes are not needed on the Construction Drawings. The are listed on the GEC plan. Can remove

8/29/2022 3:14:41 PM (1)



Subject: Cloud+ Page Index: 2


Date: 8/29/2022 3:14:41 PM

Author: eschoenheit

Color: Layer: Space:

Adjust to meet K value of 37

8/29/2022 3:24:57 PM (1)



Subject: Cloud+ Page Index: 2

Date: 8/29/2022 3:24:57 PM **Author:** eschoenheit

Color: Layer: Space:

Add posted speed 25mph

8/30/2022 11:02:40 AM (1)



Subject: Cloud+ Page Index: 2

Date: 8/30/2022 11:02:40 AM

Author: eschoenheit

Color: Layer: Space:

Add Plat note that Lot #5 will require an Engineer approved site plan to include drainage Extend drainage easement area to account for 30" RCP pipe into Lot #4 and ponding area

Show riprap detail

8/30/2022 2:47:24 PM (1)



Subject: Cloud+ Page Index: 2

Date: 8/30/2022 2:47:24 PM

Author: eschoenheit

Color: Layer: Space:

Recommend adding inlet protection or create a intercept collection basin

8/31/2022 12:16:59 PM (1)



Subject: Callout Page Index: 2

Date: 8/31/2022 12:16:59 PM


Author: dsdrice

Color: Layer: Space:

Provide mailbox pullout details. Mailbox should not

be in a snow storage area

8/31/2022 12:18:53 PM (1)



Subject: Callout Page Index: 2

Date: 8/31/2022 12:18:53 PM

Author: dsdrice

Color: Layer: Space:

Provide specific ditch cross-sections

8/31/2022 12:21:34 PM (1)



Subject: Callout Page Index: 2

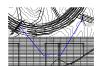
Date: 8/31/2022 12:21:34 PM

Author: dsdrice

Color: Layer: Space:

Show headwater ponding area and easement

8/31/2022 12:22:37 PM (1)



Subject: Callout Page Index: 2

Date: 8/31/2022 12:22:37 PM

Author: dsdrice

Color: Layer: Space:

Provide culvert profiles

8/31/2022 12:22:57 PM (1)



Subject: Callout Page Index: 2

Date: 8/31/2022 12:22:57 PM

Author: dsdrice Color:

Layer: Space: show drainage easement

8/31/2022 12:23:27 PM (1)



Subject: Callout Page Index: 2

Date: 8/31/2022 12:23:27 PM

Author: dsdrice

Color: Layer:
Space:

Adjust overlapping text

8/31/2022 12:23:56 PM (1)



Subject: Callout Page Index: 2

Date: 8/31/2022 12:23:56 PM

Author: dsdrice

Color: Layer: Space:

Adjust cul-de-sac grade to meet criteria

8/31/2022 12:25:14 PM (1)



Subject: Callout Page Index: 2

Date: 8/31/2022 12:25:14 PM

Author: dsdrice Color:

Layer: Space: Label existing road grade. Why are there 2 lines?

8/31/2022 12:26:46 PM (1)



Subject: Callout Page Index: 2

Date: 8/31/2022 12:26:46 PM

Author: dsdrice

Color: Layer: Space:

Roadside ditches will need permanent erosion protection. Address in FDR and show on plan and

ditch cross-sections.

8/31/2022 12:35:33 PM (1)



Subject: Text Box Page Index: 2

Date: 8/31/2022 12:35:33 PM

Author: dsdrice

Color: Layer: Space:

Show and label water lines. Plans with district approval blocks will be required

8/31/2022 12:37:30 PM (1)



Subject: Callout Page Index: 1

Date: 8/31/2022 12:37:30 PM

Author: dsdrice Color: Layer: Space:

Provide plans for north cul-de-sac also

8/31/2022 12:37:51 PM (1)

Subject: Text Box Page Index: 1

Cursory comments

Date: 8/31/2022 12:37:51 PM

Author: dsdrice

Color: Layer: Space:

Cursory comments