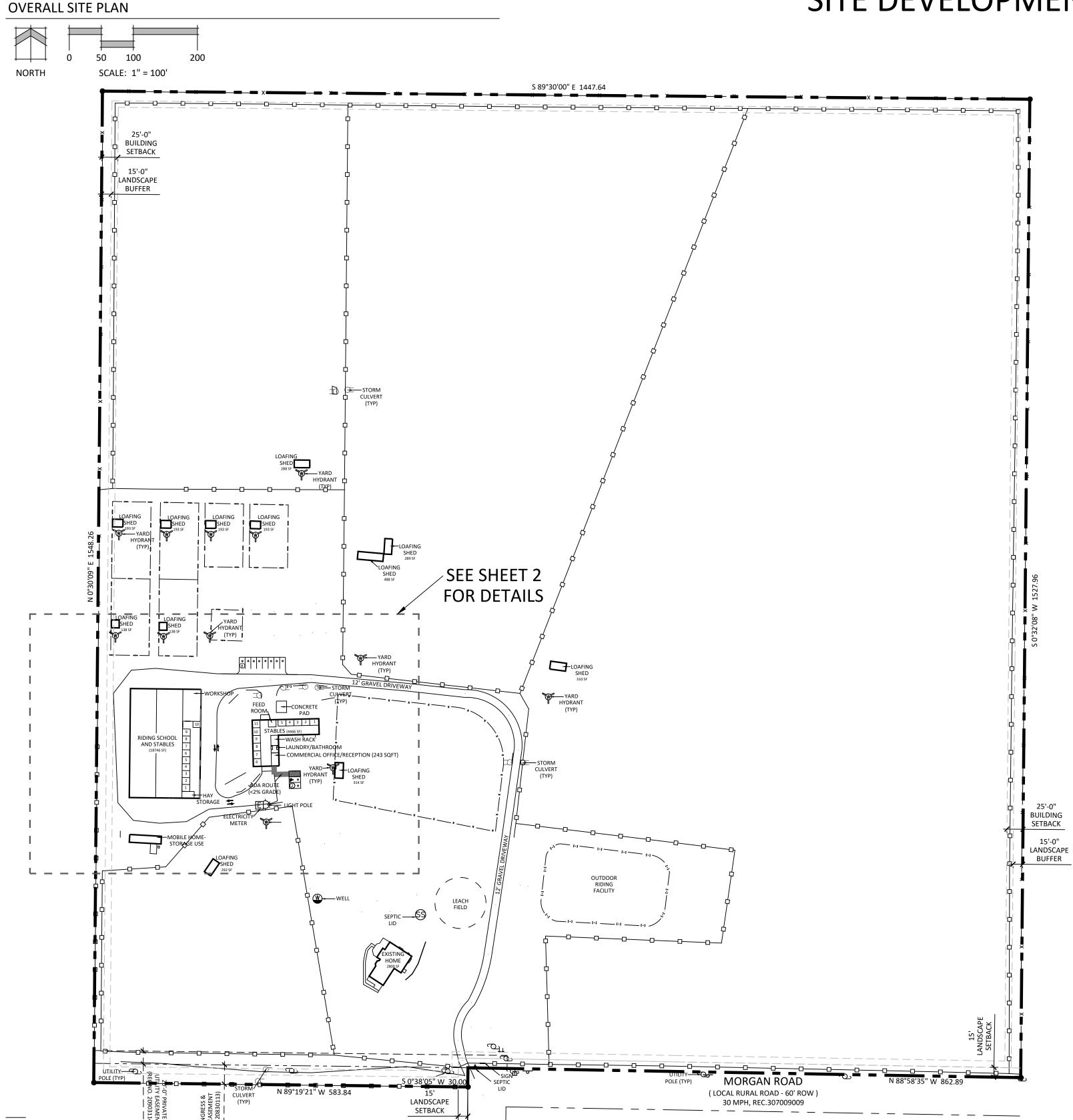
# LILLYWOOD SHOW STABLES RIDING ACADEMY

A PORTION OF THE SOUTHWEST QUARTER OF SECTION 15, TOWNSHIP 11 SOUTH, RANGE 65 WEST OF THE 6TH P.M., EL PASO COUNTY, COLORADO

## EL PASO COUNTY, COLORADO

# SITE DEVELOPMENT PLAN



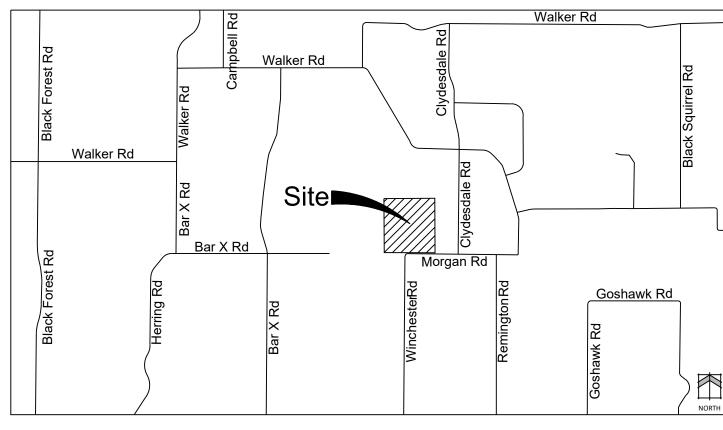
# LEGEND

BARBED WIRE FENCE, 53'

WIRE FENCE, 53'

—— 1-1 —— 1-1 —— SPLIT RAIL FENCE, 53

#### VICINITY MAP



#### LEGAL DESCRIPTION

A portion of the Southwest one-quarter of Section 15, Township 11 South, Range 65 West of the 6th P.M., El Paso County, Colorado, more particularly described as follows:

Beginning at the Southwest corer of Lot 13, Block 2, Willow Springs Estates (Plat Book H-2 Page 54) said point also being on the Northerly right of way line of Morgan Road (60 feet right of way) (all bearings in this description are relative to those platted in said estates); thence North 88 degrees 58 minutes 35 seconds West along the Southerly line of said Lot 13, as extended, and coincident with the Northerly right of way line, 862.89 feet to a point on the Westerly right of way line Winchester Road (60 feet right of way), as extended; thence South 00 degrees 38 minutes 05 seconds West along said Westerly right of way line extension, 30.00 feet to the Northeast corner of Lot 15, Rampart View (plat Book P-3, thence North 89 degrees 19 minutes 21 seconds West along the North boundary line of said Rampart View, 583.84 feet to the Southeast corner of a tract of land recorded in Book 2634 at Page 42 thence North 00 degrees 30 minutes 09 seconds East (North 00 degrees 30 minutes 00 seconds East of record) along the Easterly lines of the tracts of land recorded in said Book 2634 at Page 42 and Book 2487 at Page 768, 1548.26 feet; thence South 89 degrees 30 minutes 00 seconds East, 1447.64 feet to a point on a boundary line of said Willow Springs Estates; thence South 00 degrees 32 minutes 08 seconds West (South 00 degrees 30 minutes 00 seconds West of record) along said boundary line, 1527.96 feet to the Point of Beginning, County of El Paso, State of Colorado.

#### **GENERAL NOTES**

- ALL LIGHTING FIXTURES SHALL HAVE FULL CUT-OFF SHIELDING OR FIXTURES TO REDUCE OFF-SITE LIGHTING IMPACTS.
   ACCORDING TO THE CURRENT EFFECTIVE FEDERAL EMERGENCY MANAGEMENT AGENCY FLOOD INSURANCE RATE MAP (FIRM NO,
- 08041C0310G DATED 12/7/2018), THE SUBJECT PROPERTY IS LOCATED OUTSIDE THE BOUNDARY OF THE 100 YEAR FLOODPLAIN.

  3. THE PARTIES RESPONSIBLE FOR THIS PLAN HAVE FAMILIARIZED THEMSELVES WITH ALL CURRENT ACCESSIBILITY CRITERIA AND SPECIFICATIONS AND THE PROPOSED PLAN REFLECTS ALL SITE ELEMENTS REQUIRED BY THE APPLICABLE ADA DESIGN STANDARDS AND GUIDELINES AS PUBLISHED BY THE UNITED STATES DEPARTMENT OF JUSTICE. APPROVAL OF THIS PLAN BY EL PASO COUNTY DOES NOT ASSURE COMPLIANCE WITH THE ADA OR ANY REGULATIONS OR GUIDELINES ENACTED OR PROMULGATED UNDER OR WITH RESPECT

#### SITE SUMMARY

Property address: Colorado Springs CO, 80908 Property tax schedule number: 5115000007 Single Family Residential/Riding Academy and Stables Existing Land use: Proposed land use: Riding Academy Current Zoning: Total gross building square footage: 25381 sqft Landscaping %: Impermeable surface %: . Maximum Allowed Building Height: Proposed Building Height: Lot area coverage calculation: 26429 sqft/51.62 Acres= 1.2% **Building Setbacks:** 25 ft Landscape Setback: Morgan Road: 1 parking space/5 horse stalls Required: 4 spaces ADA Required:

## PROJECT TEAM

OWNER/APPLICANT:

Lucky Lilly Land Company LLC

Matt Barnet

9210 Morgan Rd

Colorado Springs, CO 80908

Matt.Barnett@GMX.com

(719) 330-0862

CONSULTANT:

N.E.S. Inc.

Andrea Barlow
619 N. Cascade Ave., Suite 200

Colorado Springs, CO 80903


ABarlow@NESColorado.com

(719) 471-0073

10 spaces, 1 ADA Accessible

### SHEET INDEX

Sheet 1 of 2: Site Development Plan Cover Sheet 2 of 2: Site Development Plan



www.nescolorado.com

© 2012. All Rights Reserved.

# LILLYWOOD SHOW STABLES RIDING ACADEMY

SITE DEVELOPMENT PLAN
9210 MORGAN RD

COLORADO SPRINGS CO, 80908

PROJECT 1	DATE: PROJECT MO PREPARED I			3/14/24 TROLLER ROMAN
STAMP				
FO				
ISSUE INFO				
	DATE:	BY:	DESCRIPTION:	

SITE DEVELOPMENT PLAN COVER

1 of 2

## LILLYWOOD SHOW STABLES RIDING ACADEMY A PORTION OF THE SOUTHWEST QUARTER OF SECTION 15, TOWNSHIP 11 SOUTH, RANGE 65 WEST OF THE 6TH P.M., EL PASO COUNTY, COLORADO EL PASO COUNTY, COLORADO FLOOR PLAN LOAFING LOAFING YARD SHED SHED HYDRANT N.E.S. Inc. 619 N. Cascade Avenue, Suite 200 138 SF 138 SF Colorado Springs, CO 80903 (TYP) Tel. 719.471.0073 Fax 719.471.0267 www.nescolorado.com 9'-0"(TYP) © 2012. All Rights Reserved. - YARD 0 0 0 0 **HYDRANT** 18'-0"( 8 (TYP) 12' GRAVEL DRIVEWAY STORM -WORKSHOP **CULVERT** (TYP) **FEED** -CONCRETE ROOM PAD LILLYWOOD SHOW STABLES 3 RIDING STABLES (4466 SF) **ACADEMY** RIDING SCHOOL SITE DEVELOPMENT PLAN -WASH RACK 9210 MORGAN RD COLORADO SPRINGS CO, 80908 AND STABLES -LAUNDRY/BATHROOM (18746 SF) COMMERCIAL OFFICE/RECEPTION (243 SQFT) DATE: PROJECT MGR: 3/14/24 E. TROLLER YARD W -LOAFING **HYDRANT** SHED (TYP) 314 SF ADA ROUTE (<2% GRADE) HAY STORAGE LIGHT POLE **ELECTRICITY METER** MOBILE HOME-SITE DEVELOPMENT PLAN STORAGE USE LOAFING SHED 292 SF