


THE RESERVE AT CORRAL BLUFFS SUBDIVIS FILING NO. 3 Construction Drawings El Paso County, Colorado

PREPARED FOR:

Corral Ranches Development Company 1830 Coyote Point Drive Colorado Springs, CO 80904 DESIGN E THESE DE DIRECTIO

PREPARED BY:



19 East Willamette Avenue Colorado Springs, Colorado 80903 NOVEMBER 2020

AGENCIES/CONTACTS

			· · · · · · · · · · · · · · · · · · ·	
२:	CORRAL RANCHES DEVELOPMENT COMPANY 1830 COYOTE POINT DRIVE COLORADO SPRINGS, CO 80904 MR. JAKE KUNSTLE	GAS DEPARTMENT:	BLACK HILLS ENERGY MR. GEORGE PETERSON (719) 393–6625	IN ACCOF WILL BE \ SIGNED B
	(719) 964–5941	ELECTRIC DEPARTMENT:	MOUNTAIN VIEW ELECTRIC ASSOCIATION 11140 E. WOODMEN ROAD	STARTED FOR APPI
NEER:	JPS ENGINEERING, INC. 19 E. WILLAMETTE AVENUE COLORADO SPRINGS, CO 80903		COLORADO SPRINGS, CO 80908 MR. DAVE WALDNER (719) 495–2283	COMMUN
	MR. JOHN P. SCHWAB, P.E. (719) 477-9429	TELEPHONE COMPANY:	QWEST COMMUNICATIONS (LOCATORS) (800) 922-1987	FILED IN A LAND DEV CRITERIA
ADS GE:	EL PASO COUNTY PCD 2880 INTERNATIONAL CIRCLE		А.Т. & Т.	
	COLORADO SPRINGS, CO 80910 MR. GILBERT LAFORCE, P.E.		(LOCATORS) (719) 635-3674	JENNIFER
	(719) 520-7945	FIRE DEPARTMENT:	FALCON FIRE DISTRICT FIRE MARSHAL (719) 495–4050	COUNTY

ENGINEERING RECORD DRAWINGS	©	JPS
	N	19 E. Willamette Ave. Colorado Springs, CO
'ISION		80903 PH: 719-477-9429 FAX: 719-471-0766
		www.jpsengr.com
SHEET INDEX	Z	
G1 TITLE SHEET G2 GENERAL NOTES & TYPICAL SECTION	NOISION O	
C1 GRADING & EROSION CONTROL PLAN C2 EROSION CONTROL NOTES & DETAILS C3.1 RAIN GARDEN A1 PLAN & DETAILS		NOTIFICATION COLORADO 22-198 DAYS IN ADVANCI ADE, OR EXCAVA OF UNDERGROUND
C3.2 RAIN GARDEN A2 PLAN & DETAILS PP2 HOOFPRINT ROAD PLAN & PROFILE STA: 13+50 TO 25+50	Construction of the	
PP3 HOOFPRINT ROAD PLAN & PROFILE STA: 25+50 TO 39+00 PP5 SOLBERG COURT PLAN & PROFILE	SUB	CALL UTILITY CENTER OF CENTER OF BOO 90 00 CHL 2-BUSINESS ILL 2-BUSINESS RE YOU DIG, GI A THE MARKING RE MEMBER
STA: 13+00 TO 24+50 SD1 CULVERT PROFILE	5	
SOLBERG CT. EOG PLAN & PROFILE	С Ц	DATE 6/25/18 12/19/19 6/23/20 8/12/20 11/18/20
		Red Red
DESIGN ENGINEER'S STATEMENT: THESE DETAILED PLANS AND SPECIFICATIONS WERE PREPARED UNDER MY		
DIRECTION AND SUPERVISION. SAID PLANS AND SPECIFICATIONS HAVE BEEN PREPARED ACCORDING TO THE CRITERIA ESTABLISHED BY THE COUNTY FOR DETAILED ROADWAY, DRAINAGE, GRADING AND EROSION CONTROL PLANS AND SPECIFICATIONS, AND SAID PLANS AND SPECIFICATIONS ARE IN CONFORMITY		EVISION S S S S S
WITH APPLICABLE MASTER DRAINAGE PLANS AND SPECIFICATIONS ARE IN CONFORMINY PLANS. SAID PLANS AND SPECIFICATIONS MEET THE PURPOSES FOR WHICH THE PARTICULAR ROADWAY AND DRAINAGE FACILITIES ARE DESIGNED AND ARE	B A	R COMMENTS COMMENTS COMMENTS COMMENTS
CORRECT TO THE BEST OF MY KNOWLED GE AND BELIEF. I ACCEPT RESPONSIBILITY FOR ANY LIABIL IS CAUSED BY ANY NEGLIGENT ACTS, ERRORS OR OMISSIONS ON MY PART IN PERSARATION OF THESE DETAILED PLANS AND		COUNTY C FILING NO. COUNTY C COUNTY C
SPECIFICATIONS. JOHN P. SCHWAB, P.E. #29891	0	
OWNER/DEVELOPER'S STATEMENT:	C	
I, THE OWNER/DEVELOPER HAVE READ AND WILL COMPLY WITH ALL OF THE REQUIREMENTS SPECIFIED IN THESE DETAILED PLANS AND SPECIFICATIONS.	L V	
JAKE KUNSTLE, MANAGER CORRAL RANCHES DEVELOPMENT COMPANY		
1830 COYOTE POINT DRIVE COLORADO SPRINGS, COLORADO 80904		
EL PASO COUNTY: COUNTY PLAN REVIEW IS PROVIDED ONLY FOR GENERAL CONFORMANCE WITH		SHE
COUNTY DESIGN CRITERIA. THE COUNTY IS NOT RESPONSIBLE FOR THE ACCURACY AND ADEQUACY OF THE DESIGN, DIMENSIONS, AND/OR ELEVATIONS WHICH SHALL BE CONFIRMED AT THE JOB SITE. THE COUNTY THROUGH THE APPROVAL OF THIS DOCUMENT ASSUMES NO RESPONSIBILITY FOR COMPLETENESS AND/OR ACCURACY OF THIS DOCUMENT.	С Ш	
IN ACCORDANCE WITH ECM SECTION 1.12, THESE CONSTRUCTION DOCUMENTS WILL BE VALID FOR CONSTRUCTION FOR A PERIOD OF 2 YEARS FROM THE DATE SIGNED BY THE EL PASO COUNTY ENGINEER. IF CONSTRUCTION HAS NOT		
STARTED WITHIN THOSE 2 YEARS, THE PLANS WILL NEED TO BE RESUBMITTED FOR APPROVAL, INCLUDING PAYMENT OF REVIEW FEES AT THE PLANNING AND COMMUNITY DEVELOPMENT DIRECTORS DISCRETION.		
CRITERIA MANUAL AS AMENDED. APPROVED	HORZ. SCALE:	NA DRAWN: MSP NA DESIGNED: JPS
	SURVEYED: CREATED: PROJECT NO: 0811	WA CHECKED: JPS /12 LAST MODIFIED: /12 MODIFIED BY:
PCD File No. SF20-7	SHEET:	G1
	<u> </u>	

	ENGINEERING RECORD DRAWINGS
	THESE RECORD DRAWINGS HAVE BEEN PREPARED, IN
	THEY ARE NOT INTENDED TO REPRESENT IN DETAIL, T
	CONSTRUCTION. THE ENGINEER WILL NOT BE RESPORT
	INCORPORATED INTO THE RECORD DRAWINGS. REFE
	John P. Schwab Date: <u>5/2/23</u>
	JOHN P. SCHWAB, PE# 29891
COUNTY GENERAL NOTES:	FOR AND ON BEHALF OF JPS ENGINEERING, INC.

1. ALL DRAINAGE AND ROADWAY CONSTRUCTION SHALL MEET THE STANDARDS AND SPECIFICATIONS OF THE CITY OF COLORADO SPRINGS/EL PASO COUNTY DRAINAGE CRITERIA MANUAL, VOLUMES AND 2. AND THE EL PASO COUNTY ENGINEERING CRITERIA MANUAL.

2. CONTRACTOR SHALL BE RESPONSIBLE FOR THE NOTIFICATION AND FIELD NOTIFICATION OF ALL EXISTING UTILITIES, WHETHER SHOWN ON THE PLANS OR NOT, BEFORE BEGINNING CONSTRUCTION. LOCATION OF EXISTING UTILITIES SHALL BE VERIFIED BY THE CONTRACTOR PRIOR TO CONSTRUCTION. CALL 811 TO CONTACT THE UTILITY NOTIFICATION CENTER OF COLORADO (UNCC).

3. CONTRACTOR SHALL KEEP A COPY OF THESE APPROVED PLANS, THE GRADING AND EROSION CONTROL PLAN, THE STORMWATER MANAGEMENT PLAN (SWMP), THE SOILS AND GEOTECHNICAL REPORT. AND THE APPROPRIATE DESIGN AND CONSTRUCTION STANDARDS AND SPECIFICATIONS AT THE JOB SITE AT ALL TIMES. INCLUDING THE FOLLOWING: A. EL PASO COUNTY ENGINEERING CRITERIA MANUAL (ECM)

B. CITY OF COLORADO SPRINGS/EL PASO COUNTY DRAINAGE CRITERIA MANUAL, VOLUMES 1 AND 2

C. COLORADO DEPARTMENT OF TRANSPORTATION (CDPW) STANDARD SPECIFICATIONS FOR ROAD AND BRIDGE CONSTRUCTION D. CDPW M & S STANDARDS

4. NOT WITH STANDING ANYTHING DEPICTED IN THESE PLANS IN WORDS OR GRAPHIC REPRESENTATION, ALL DESIGN AND CONSTRUCTION RELATED TO ROADS, STORM DRAINAGE AND EROSION CONTROL SHALL CONFORM TO THE STANDARDS AND REQUIREMENTS OF THE MOST RECENT VERSION OF THE RELEVANT ADOPTED EL PASO COUNTY STANDARDS, INCLUDING THE LAND DEVELOPMENT CODE. THE DRAINAGE CRITERIA MANUAL. AND THE DRAINAGE CRITERIA MANUAL VOLUME 2. ANY DEVIATIONS FROM REGULATIONS AND STANDARDS MUST BE REQUESTED, AND APPROVED, IN WRITING. ANY MODIFICATIONS NECESSARY TO MEET CRITERIA AFTER-THE-FACT WILL BE ENTIRELY THE DEVELOPER'S RESPONSIBILITY TO RECTIFY.

5. IT IS THE DESIGN ENGINEER'S RESPONSIBILITY TO ACCURATELY SHOW EXISTING CONDITIONS, BOTH ONSITE AND OFFSITE, ON THE CONSTRUCTION PLANS. ANY MODIFICATIONS NECESSARY DUE TO CONFLICTS, OMISSIONS, OR CHANGED CONDITIONS WILL BE ENTIRELY THE DEVELOPER'S RESPONSIBILITY TO RECTIFY.

6. CONTRACTOR SHALL SCHEDULE A PRE-CONSTRUCTION MEETING WITH EL PASO COUNTY PLANNING AND COMMUNITY DEVELOPMENT (PCD) - INSPECTIONS, PRIOR TO STARTING CONSTRUCTION.

7. IT IS THE CONTRACTOR'S RESPONSIBILITY TO UNDERSTAND THE REQUIREMENTS OF ALL JURISDICTIONAL AGENCIES AND TO OBTAIN ALL REQUIRED PERMITS. INCLUDING BUT NOT LIMITED TO EL PASO COUNTY EROSION AND STORMWATER QUALITY CONTROL PERMIT (ESQCP), REGIONAL BUILDING FLOODPLAIN DEVELOPMENT PERMIT, U.S. ARMY CORPS OF ENGINEERS-ISSUED 401 AND/OR 404 PERMITS, AND COUNTY AND STATE FUGITIVE DUST PERMITS.

8. CONTRACTOR SHALL NOT DEVIATE FROM THE PLANS WITHOUT FIRST OBTAINING WRITTEN APPROVAL FROM THE DESIGN ENGINEER AND PCD. CONTRACTOR SHALL NOTIFY THE DESIGN ENGINEER IMMEDIATELY UPON DISCOVERY OF ANY ERRORS OR INCONSISTENCIES.

9. ALL STORM DRAIN PIPE SHALL BE CLASS III RCP WITH CLASS B BEDDING UNLESS OTHERWISE NOTED AND APPROVED BY PCD.

10. CONTRACTOR SHALL COORDINATE GEOTECHNICAL TESTING PER ECM STANDARDS. PAVEMENT DESIGN SHALL BE APPROVED BY EL PASO COUNTY PCD PRIOR TO PLACEMENT OF CURB AND GUTTER AND PAVEMENT.

11. ALL CONSTRUCTION TRAFFIC MUST ENTER/EXIT THE SITE AT APPROVED CONSTRUCTION ACCESS POINTS.

12. SIGHT VISIBILITY TRIANGLES AS IDENTIFIED IN THE PLANS SHALL BE PROVIDED AT ALL INTERSECTIONS. OBSTRUCTIONS GREATER THAN 18 INCHES ABOVE FLOWLINE ARE NOT ALLOWED WITHIN SIGHT TRIANGLES.

13. SIGNING AND STRIPING SHALL COMPLY WITH EL PASO COUNTY DPW AND MUTCD CRITERIA.

14. CONTRACTOR SHALL OBTAIN ANY PERMITS REQUIRED BY EL PASO COUNTY DPW. INCLUDING WORK WITHIN THE RIGHT-OF-WAY AND SPECIAL TRANSPORT PERMITS.

15. THE LIMITS OF CONSTRUCTION SHALL REMAIN WITHIN THE PROPERTY LINE UNLESS OTHERWISE NOTED. THE OWNER/DEVELOPER SHALL OBTAIN WRITTEN PERMISSION AND EASEMENTS. WHERE REQUIRED, FROM ADJOINING PROPERTY OWNER(S) PRIOR TO ANY OFF-SITE DISTURBANCE, GRADING, OR CONSTRUCTION.

PROJECT GENERAL NOTES:

1. EXISTING CONTOUR DATA PROVIDED BY OWNER CONSISTS OF AERIAL TOPOGRAPHIC SURVEY DATA PROVIDED BY LWA LAND SURVEYING. JPS ENGINEERING TAKES NO RESPONSIBILITY FOR THE ACCURACY OF EXISTING TOPOGRAPHIC MAPPING.

2. STATIONING IS AT CENTERLINE UNLESS OTHERWISE NOTED. ALL ELEVATIONS ARE AT EDGE OF ASPHALT (EOA) UNLESS OTHERWISE NOTED. ALL DIMENSIONS ARE FROM EDGE OF ASPHALT TO EDGE OF ASPHALT UNLESS OTHERWISE NOTED.

3. PROPOSED CONTOURS SHOWN ARE TO FINISHED GRADE.

- 4. LENGTHS SHOWN FOR STORM SEWER PIPES ARE TO CENTER OF MANHOLE.
- 5. CONTRACTOR SHALL REMOVE AND DISPOSE OF ALL EXISTING STRUCTURES, DEBRIS, WASTE AND OTHER UNSUITABLE FILL MATERIAL FOUND WITHIN THE LIMITS OF EXCAVATION.
- 6. MATCH INTO EXISTING GRADES AT 3:1 MAX CUT AND FILL SLOPES.

7. REVEGETATION OF ALL DISTURBED AREAS SHALL BE DONE WITH SPECIFIED SEED MIX WITHIN 60 DAYS AFTER FINE GRADING IS COMPLETE.

8. EROSION CONTROL SHALL CONSIST OF SILT FENCE AND HAY BALES AS SHOWN ON THE DRAWING. AND TOPSOIL WITH GRASS SEED, WHICH WILL BE WATERED UNTIL VEGETATION HAS BEEN REESTABLISHED.

9. THE EROSION CONTROL MEASURES OUTLINED ON THIS PLAN ARE THE RESPONSIBILITY OF THE DEVELOPER TO MONITOR AND REPLACE, REGRADE, AND REBUILD AS NECESSARY UNTIL VEGETATION IS REESTABLISHED.

10. EROSION CONTROL MEASURES SHALL BE IMPLEMENTED IN A MANNER THAT WILL PROTECT ADJACENT PROPERTIES AND PUBLIC FACILITIES FROM THE ADVERSE EFFECTS OF EROSION AND SEDIMENTATION AS A RESULT OF CONSTRUCTION AND EARTHWORK ACTIVITIES WITHIN THE PROJECT SITE.

11. ADDITIONAL EROSION CONTROL MEASURES MAY BE REQUIRED AS DETERMINED BY SITE CONDITIONS.

12. THE CONTRACTOR WILL TAKE THE NECESSARY PRECAUTIONS TO PROTECT EXISTING UTILITIES FROM DAMAGE DUE TO THIS OPERATION. ANY DAMAGE TO THE UTILITIES WILL BE REPAIRED AT THE CONTRACTOR'S EXPENSE, AND ANY SERVICE DISRUPTION WILL BE SETTLED BY THE CONTRACTOR.

13. ALL BACKFILL, SUB-BASE, AND/OR BASE COURSE MATERIAL SHALL BE COMPACTED PER EL PASO COUNTY AND CDPW STANDARDS AND SPECIFICATIONS.

14. ALL FINISHED GRADES SHALL HAVE A MINIMUM 1.0% SLOPE TO PROVIDE POSITIVE DRAINAGE.

15. WHERE PROPOSED SLOPES CONFLICT WITH PROPOSED SPOT ELEVATIONS. SPOT ELEVATIONS SHALL GOVERN.

16. CONTRACTOR SHALL OBTAIN ALL REQUIRED PERMITS PRIOR TO BEGINNING WORK.

17. ELECTRONIC FILE OF SITE DRAWING IS AVAILABLE FROM ENGINEER FOR CONSTRUCTION STAKING PURPOSES.

PART. ON THE BASIS OF INFORMATION COMPILED BY OTHERS. THE EXACT LOCATION, TYPE OF COMPONENT, NOR MANNER OF NSIBLE FOR ANY ERRORS OR OMISSIONS WHICH HAVE BEEN ER TO ORIGINAL DRAWINGS FOR SIGNATURES AND SEALS.

COUNTY SIGNING AND STRIPING NOTES:

1. ALL SIGNS AND PAVEMENT MARKINGS SHALL BE IN COMPLIANCE WITH THE CURRENT MANUAL ON UNIFORM TRAFFIC CONTROL DEVICES (MUTCD).

2. REMOVAL OF EXISTING PAVEMENT MARKINGS SHALL BE ACCOMPLISHED BY A METHOD THAT DOES NOT MATERIALLY DAMAGE THE PAVEMENT. THE PAVEMENT MARKINGS SHALL BE REMOVED TO THE EXTENT THAT THEY WILL NOT BE VISIBLE UNDER DAY OR NIGHT CONDITIONS. AT NO TIME WILL IT BE ACCEPTABLE TO PAINT OVER EXISTING PAVEMENT MARKINGS.

3. ANY DEVIATION FROM THE STRIPING AND SIGNING PLAN SHALL BE APPROVED BY EL PASO COUNTY PLANNING AND COMMUNITY DEVELOPMENT DEPARTMENT.

4. ALL SIGNS SHOWN ON THE SIGNING AND STRIPING PLAN SHALL BE NEW SIGNS. EXISTING SIGNS MAY REMAIN OR BE REUSED IF THEY MEET CURRENT EL PASO COUNTY AND MUTCO STANDARDS.

5. STREET NAME AND REGULATORY STOP SIGNS SHALL BE ON THE SAME POST AT INTERSECTIONS.

6. ALL REMOVED SIGNS SHALL BE DISPOSED OF IN A PROPER MANNER BY THE CONTRACTOR.

7. ALL STREET NAME SIGNS SHALL HAVE 'D' SERIES LETTERS, WITH LOCAL ROADWAY SIGNS BEING 4" UPPER-LOWER CASE LETTERING ON 8" BLANK AND NON-LOCAL ROADWAY SIGNS BEING 6" LETTERING, UPPER-LOWER CASE ON 12" BLANK, WITH A WHITE BORDER THAT IS NOT RECESSED. MULTI-LANE ROADWAYS WITH SPEED LIMITS OF 40 MPH OR HIGHER SHALL HAVE 8" UPPER-LOWER CASE LETTERING ON 18" BLANK WITH A WHITE BORDER THAT IS NOT RECESSED. THE WIDTH OF THE NON-RECESSED WHITE BORDERS SHALL MATCH PAGE 255 OF THE 2012 MUTCD "STANDARD HIGHWAY SIGNS".

8. ALL TRAFFIC SIGNS SHALL HAVE A MINIMUM HIGH INTENSITY PRISMATIC GRADE SHEETING.

9. ALL LOCAL RESIDENTIAL STREET SIGNS SHALL BE MOUNTED ON A 1.75" X 1.75" SQUARE TUBE SIGN POST AND STUB POST BASE. FOR OTHER APPLICATIONS, REFER TO THE CDPW STANDARD S-614-8 REGARDING USE OF THE P2 TUBULAR STEEL POST SLIPBASE DESIGN.

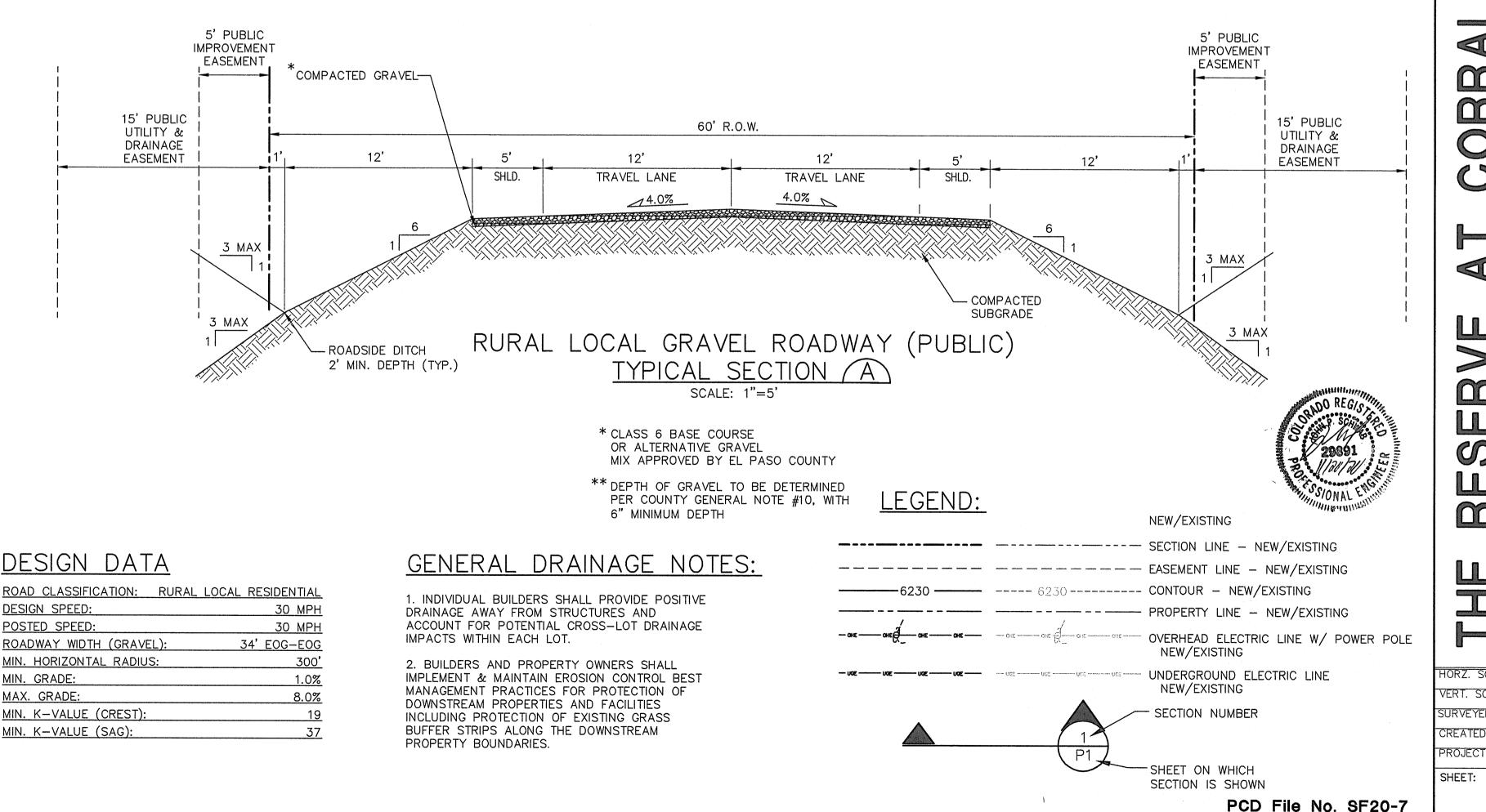
10. ALL SIGNS SHALL BE SINGLE SHEET ALUMINUM WITH 0.100" MINIMUM THICKNESS.

11. ALL LIMIT LINES/STOP LINES, CROSSWALK LINES, PAVEMENT LEGENDS, AND ARROWS SHALL BE A MINIMUM 125 MIL THICKNESS PREFORMED THERMOPLASTIC PAVEMENT MARKINGS WITH TAPERED LEADING EDGES PER CDPW STANDARD S-627-1. WORD AND SYMBOL MARKINGS SHALL BE THE NARROW TYPE. STOP BARS SHALL BE 24" IN WIDTH. CROSSWALKS LINES SHALL BE 12" WIDE AND 8' LONG PER CDPW S-627-1.

12. ALL LONGITUDINAL LINES SHALL BE A MINIMUM 15MIL THICKNESS EPOXY PAINT. ALL NON-LOCAL RESIDENTIAL ROADWAYS SHALL INCLUDE BOTH RIGHT AND LEFT EDGE LINE STRIPING AND ANY ADDITIONAL STRIPING AS REQUIRED BY CDPW S-627-1.

13. THE CONTRACTOR SHALL NOTIFY EL PASO COUNTY PLANNING AND COMMUNITY DEVELOPMENT DEPARTMENT (719) 520-6819 PRIOR TO AND UPON COMPLETION OF SIGNING AND STRIPING.

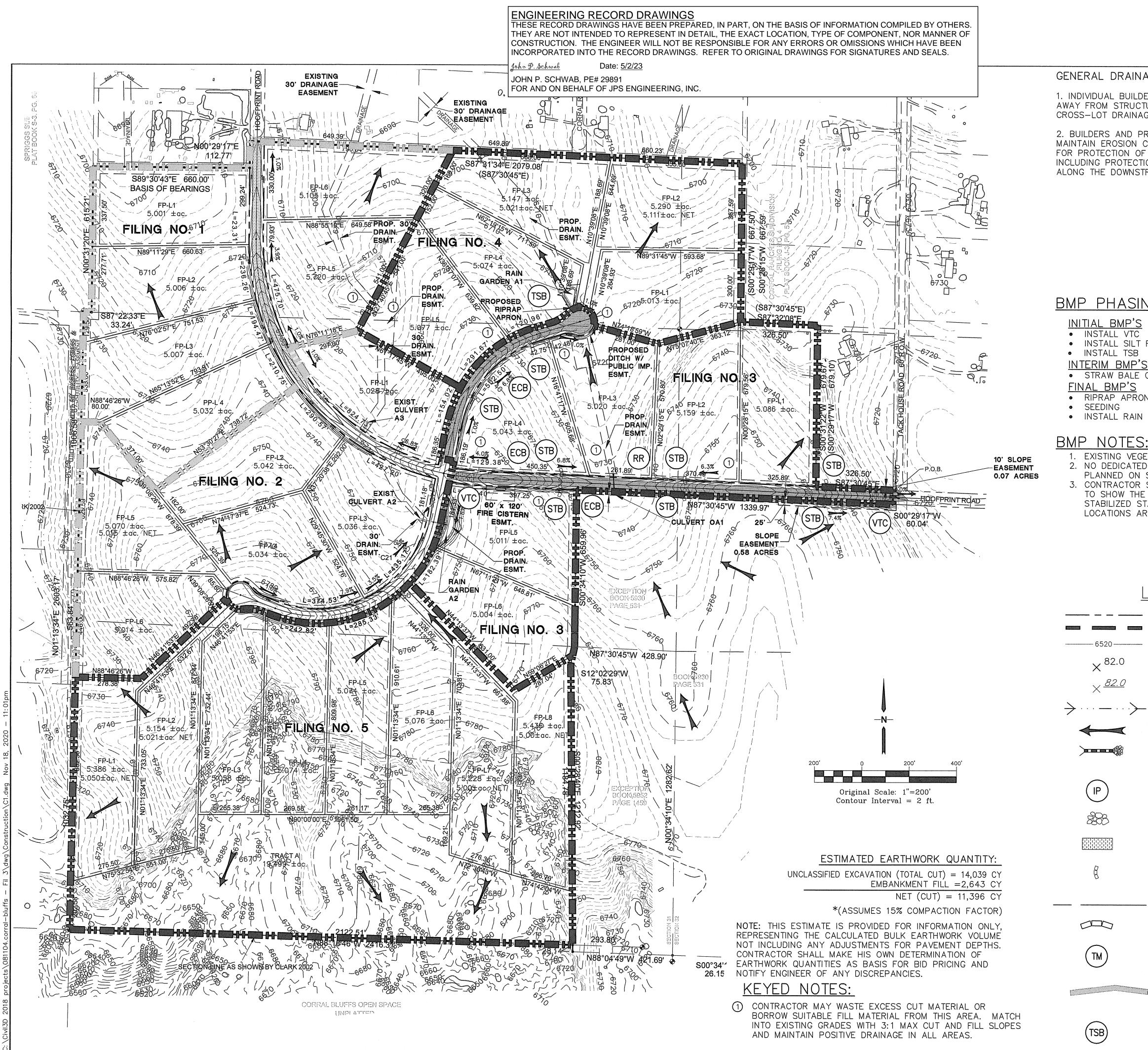
14. THE CONTRACTOR SHALL OBTAIN A WORK IN THE RIGHT OF WAY PERMIT FROM THE EL PASO COUNTY DEPARTMENT OF PUBLIC WORKS PRIOR TO ANY SIGNAGE OR STRIPING WORK WITHIN AN EXISTING EL PASO COUNTY ROADWAY.



SUBDIVISION FIL. NO	Col 809 PH: FA>			s Days in Advance	GRADE, OR EXCAVATE	
ORRAL BLUFFS	REVISION BY DATE	COUNTY COMMENTS JPS 6/25/18	FILING NO. 3 SUBMITTAL JPS 12/19/19	COUNTY COMMENTS JPS 6/23/20	COUNTY COMMENTS JPS 7/31/20	COUNTY COMMENTS JPS 11/18/20
RESERVE AT CO	No.			TVDICAL CECTION		$\overline{\nabla}$
RT. SCALE: N RVEYED:		CHE LAS	GNE CKEI	D: DDIFI 11	ED: 718/	ISP JPS JPS /20 ISP

G2

Пл



GENERAL DRAINAGE NOTES:

1. INDIVIDUAL BUILDERS SHALL PROVIDE POSITIVE DRAINAGE AWAY FROM STRUCTURES AND ACCOUNT FOR POTENTIAL CROSS-LOT DRAINAGE IMPACTS WITHIN EACH LOT.

2. BUILDERS AND PROPERTY OWNERS SHALL IMPLEMENT & MAINTAIN EROSION CONTROL BEST MANAGEMENT PRACTICES FOR PROTECTION OF DOWNSTREAM PROPERTIES AND FACILITIES INCLUDING PROTECTION OF EXISTING GRASS BUFFER STRIPS ALONG THE DOWNSTREAM PROPERTY BOUNDARIES.

BMP PHASING

 INSTALL VTC • INSTALL SILT FENCE • INSTALL TSB INTERIM BMP'S • STRAW BALE CHECK DAMS RIPRAP APRONS • INSTALL RAIN GARDENS

1. EXISTING VEGETATION CONSISTS OF NATIVE GRASSES 2. NO DEDICATED ASPHALT OR CONCRETE BATCH PLANTS ARE PLANNED ON SITE 3. CONTRACTOR SHALL UPDATE AND ANNOTATE THE SWMP MAPS TO SHOW THE LOCATION OF THE CONSTRUCTION TRAILER, STABILIZED STAGING AREA, CWA AND OTHER ITEMS AS THESE LOCATIONS ARE DETERMINED ON SITE.

6520	EGEND BOUNDARY LINES DRAINAGE BASIN BOUNDARY EXISTING CONTOUR PROPOSED SPOT ELEVATION	
× ^{82.0} < <u><i>82.0</i></u> — · · · · · · · · · · · ·	(FLOWLINE) EXISTING SPOT ELEVATION (FLOWLINE) DRAINAGE CHANNEL	
	PROPOSED FLOW DIRECTION ARROW PROPOSED CULVERT W/ FLARED END SECTIONS	
P) 88	INLET PROTECTION	
3	VEHICLE TRACKING CONTROL PAD VTC STRAW BALE BARRIER STB @ 300' SPACING	
	SILT FENCE SF STRAW BALES	
M	TEMPORARY SEED AND MULCH ON DISTURBED SLOPES EROSION CONTROL BLANKET DITCH LINING	HORZ. S VERT. S SURVEYI
SB	(ERONET-S150 OR EQUAL)	PROJEC SHEET:

AEVERVE AL CC	No.					$\overline{\checkmark}$
	. REVISION	COUNTY COMMENTS	FILING NO. 3 SUBMITTAL	COUNTY COMMENTS	COUNTY COMMENTS	COUNTY COMMENTS
) し し	BY DATE	JPS 6/25/18	JPS 12/19/19	JPS 6/23/20	JPS 8/12/20	JPS 11/18/20
				SINE	BEFORE YOU DIG, GRADE, OR EXCAVATE FOR THE MARKING OF UNDERGROUND	MEMBER UTILITIES.
SC	Cole 809 PH: FAX		o Sp 19-4 9-4	rings 77– 71–(s, CC 9429 0766)

PCD File No. SF20-7 EPC 12/16/2020

STANDARD NOTES FOR EL PASO COUNTY GRADING AND EROSION CONTROL PLANS:

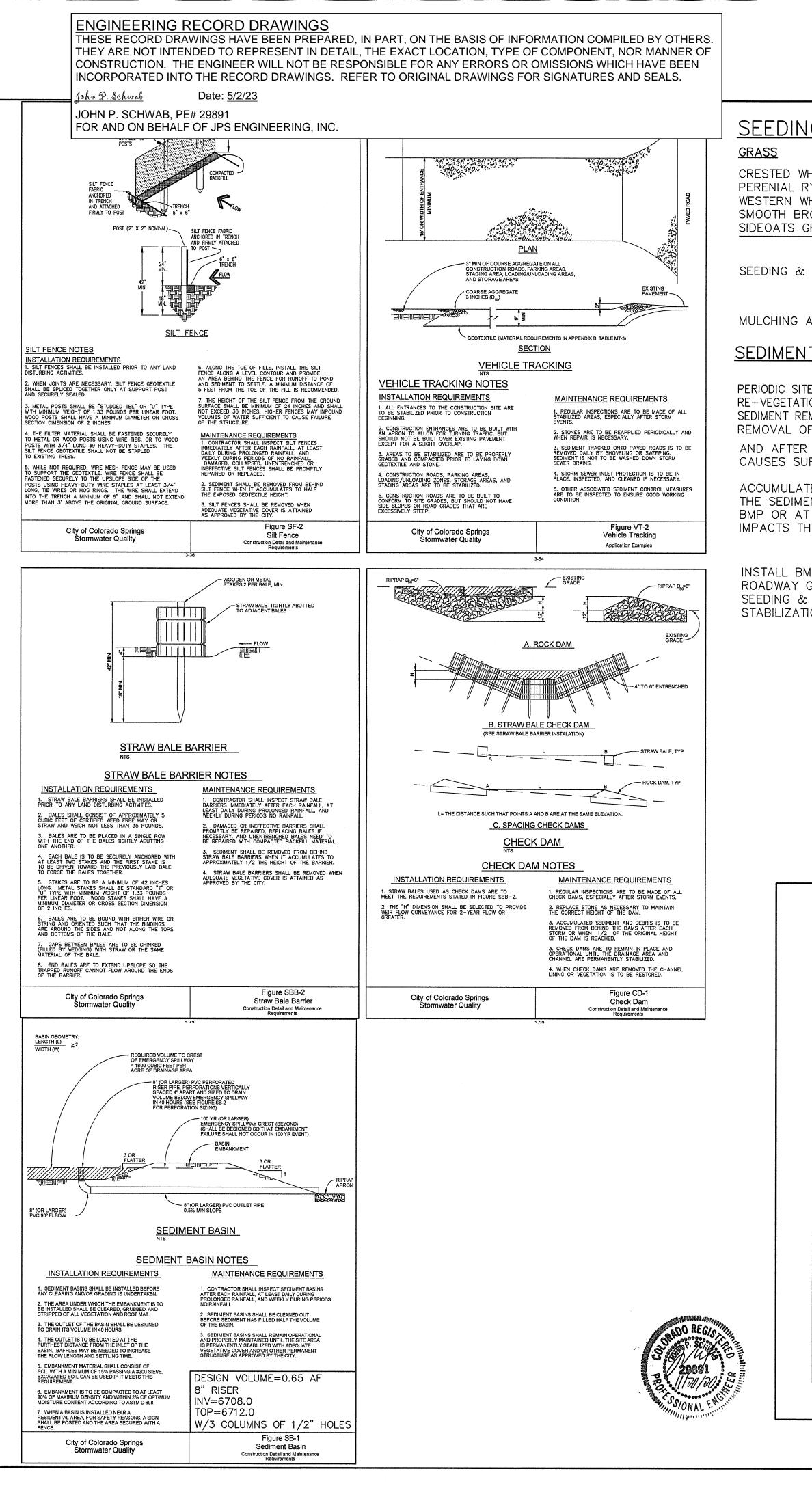
- REVISED 7/02/19 1. STORMWATER DISCHARGES FROM CONSTRUCTION SITES SHALL NOT CAUSE OR THREATEN TO CAUSE POLLUTION, CONTAMINATION, OR DEGRADATION OF STATE WATERS. ALL WORK AND EARTH DISTURBANCE SHALL BE DONE IN A MANNER
- THAT MINIMIZES POLLUTION OF ANY ON-SITE OR OFF-SITE WATERS, INCLUDING WETLANDS. 2. NOTWITHSTANDING ANYTHING DEPICTED IN THESE PLANS IN WORDS OR GRAPHIC REPRESENTATION, ALL DESIGN AND CONSTRUCTION RELATED TO ROADS, STORM DRAINAGE AND EROSION CONTROL SHALL CONFORM TO THE STANDARDS AND REQUIREMENTS OF THE MOST RECENT VERSION OF THE RELEVANT ADOPTED EL PASO COUNTY STANDARDS, INCLUDING THE LAND DEVELOPMENT CODE, THE ENGINEERING CRITERIA MANUAL, THE DRAINAGE CRITERIA MANUAL, AND THE DRAINAGE CRITERIA MANUAL VOLUME 2. ANY DEVIATIONS FROM REGULATIONS AND STANDARDS MUST BE REQUESTED, AND APPROVED, IN WRITING.
- 3. A SEPARATE STORMWATER MANAGEMENT PLAN (SMWP) FOR THIS PROJECT SHALL BE COMPLETED AND AN EROSION AND STORMWATER QUALITY CONTROL PERMIT (ESQCP) ISSUED PRIOR TO COMMENCING CONSTRUCTION. MANAGEMENT OF THE SWMP DURING CONSTRUCTION IS THE RESPONSIBILITY OF THE DESIGNATED QUALIFIED STORMWATER MANAGER OR CERTIFIED EROSION CONTROL INSPECTOR. THE SWMP SHALL BE LOCATED ON SITE AT ALL TIMES DURING CONSTRUCTION AND SHALL BE KEPT UP TO DATE WITH WORK PROGRESS AND CHANGES IN THE FIELD.
- 4. ONCE THE ESQCP IS APPROVED AND A 'NOTICE TO PROCEED' HAS BEEN ISSUED, THE CONTRACTOR MAY INSTALL THE INITIAL STAGE EROSION AND SEDIMENT CONTROL MEASURES AS INDICATED ON THE APPROVED GEC. A PRECONSTRUCTION MEETING BETWEEN THE CONTRACTOR, ENGINEER, AND EL PASO COUNTY WILL BE HELD PRIOR TO ANY CONSTRUCTION. IT IS THE RESPONSIBILITY OF THE APPLICANT TO COORDINATE THE MEETING TIME AND PLACE WITH COUNTY STAFF.
 5. CONTROL MEASURES MUST BE INSTALLED PRIOR TO COMMENCEMENT OF ACTIVITIES. THAT COULD CONTRIBUTE POLLUTANTS TO
- CONTROL MEASURES MUST BE INSTALLED PRIOR TO COMMENCEMENT OF ACTIVITIES THAT COULD CONTRIBUTE POLLUTANTS TO STORMWATER. CONTROL MEASURES FOR ALL SLOPES, CHANNELS, DITCHES, AND DISTURBED LAND AREAS SHALL BE INSTALLED IMMEDIATELY UPON COMPLETION OF THE DISTURBANCE.
 ALL TEMPORARY SEDIMENT AND EROSION CONTROL MEASURES SHALL BE MAINTAINED AND REMAIN IN EFFECTIVE ORERATING.
- 6. ALL TEMPORARY SEDIMENT AND EROSION CONTROL MEASURES SHALL BE MAINTAINED AND REMAIN IN EFFECTIVE OPERATING CONDITION UNTIL PERMANENT SOIL EROSION CONTROL MEASURES ARE IMPLEMENTED AND FINAL STABILIZATION IS ESTABLISHED. ALL PERSONS ENGAGED IN LAND DISTURBANCE ACTIVITIES SHALL ASSESS THE ADEQUACY OF CONTROL MEASURES AT THE SITE AND IDENTIFY IF CHANGES TO THOSE CONTROL MEASURES ARE NEEDED TO ENSURE THE CONTINUED EFFECTIVE PERFORMANCE OF THE CONTROL MEASURES. ALL CHANGES TO TEMPORARY SEDIMENT AND EROSION CONTROL MEASURES MUST BE INCORPORATED INTO THE STORMWATER MANAGEMENT PLAN.
- TEMPORARY STABILIZATION SHALL BE IMPLEMENTED ON DISTURBED AREAS AND STOCKPILES WHERE GROUND DISTURBING CONSTRUCTION ACTIVITY HAS PERMANENTLY CEASED OR TEMPORARILY CEASED FOR LONGER THAN 14 DAYS.
 FINAL STABILIZATION MUST BE IMPLEMENTED AT ALL APPLICABLE CONSTRUCTION SITES. FINAL STABILIZATION IS ACHIEVED WHEN ALL GROUND DISTURBING ACTIVITIES ARE COMPLETE AND ALL DISTURBED AREAS EITHER HAVE A UNIFORM VEGETATIVE COVER WITH INDIVIDUAL PLANT DENSITY OF 70 PERCENT OF PRE-DISTURBANCE LEVELS ESTABLISHED OR EQUIVALENT
- PERMANENT ALTERNATIVE STABILIZATION METHOD IS IMPLEMENTED. ALL TEMPORARY SEDIMENT AND EROSION CONTROL MEASURES SHALL BE REMOVED UPON FINAL STABILIZATION AND BEFORE PERMIT CLOSURE. 9. ALL PERMANENT STORMWATER MANAGEMENT FACILITIES SHALL BE INSTALLED AS DESIGNED IN THE APPROVED PLANS. ANY PROPOSED CHANGES THAT AFFECT THE DESIGN OR FUNCTION OF PERMANENT STORMWATER MANAGEMENT STRUCTURES MUST
- BE APPROVED BY THE ECM ADMINISTRATOR PRIOR TO IMPLEMENTATION. 10. EARTH DISTURBANCES SHALL BE CONDUCTED IN SUCH A MANNER SO AS TO EFFECTIVELY MINIMIZE ACCELERATED SOIL EROSION AND RESULTING SEDIMENTATION. ALL DISTURBANCES SHALL BE DESIGNED, CONSTRUCTED, AND COMPLETED SO THAT THE EXPOSED AREA OF ANY DISTURBED LAND SHALL BE LIMITED TO THE SHORTEST PRACTICAL PERIOD OF TIME. PRE-EXISTING VEGETATION SHALL BE PROTECTED AND MAINTAINED WITHIN 50 HORIZONTAL FEET OF A WATERS OF THE STATE UNLESS SHOWN TO BE INFEASIBLE AND SPECIFICALLY BEQUESTED AND APPROVED
- UNLESS SHOWN TO BE INFEASIBLE AND SPECIFICALLY REQUESTED AND APPROVED. 11. COMPACTION OF SOIL MUST BE PREVENTED IN AREAS DESIGNATED FOR INFILTRATION CONTROL MEASURES OR WHERE FINAL STABILIZATION WILL BE ACHIEVED BY VEGETATIVE COVER. AREAS DESIGNATED FOR INFILTRATION CONTROL MEASURES SHALL ALSO BE PROTECTED FROM SEDIMENTATION DURING CONSTRUCTION UNTIL FINAL STABILIZATION IS ACHIEVED. IF COMPACTION PREVENTION IS NOT FEASIBLE DUE TO SITE CONSTRAINTS, ALL AREAS DESIGNATED FOR INFILTRATION AND VEGETATION CONTROL MEASURES MUST BE LOOSENED PRIOR TO INSTALLATION OF THE CONTROL MEASURE(S).
- 12. ANY TEMPORARY OR PERMANENT FACILITY DESIGNED AND CONSTRUCTED FOR THE CONVEYANCE OF STORMWATER AROUND, THROUGH, OR FROM THE EARTH DISTURBANCE AREA SHALL BE A STABILIZED CONVEYANCE DESIGNED TO MINIMIZE EROSION AND THE DISCHARGE OF SEDIMENT OFF SITE.
- 13. CONCRETE WASH WATER SHALL BE CONTAINED AND DISPOSED OF IN ACCORDANCE WITH THE SWMP. NO WASH WATER SHALL BE DISCHARGED TO OR ALLOWED TO ENTER STATE WATERS, INCLUDING ANY SURFACE OR SUBSURFACE STORM DRAINAGE SYSTEM OR FACILITIES. CONCRETE WASHOUTS SHALL NOT BE LOCATED IN AN AREA WHERE SHALLOW GROUNDWATER MAY BE PRESENT, OR WITHIN 50 FEET OF A SURFACE WATER BODY, CREEK OR STREAM.
- 14. DURING DEWATERING OPERATIONS OF UNCONTAMINATED GROUND WATER MAY BE DISCHARGED ON SITE, BUT SHALL NOT LEAVE THE SITE IN THE FORM OF SURFACE RUNOFF UNLESS AN APPROVED STATE DEWATERING PERMIT IS IN PLACE. 15. EROSION CONTROL BLANKETING OR OTHER PROTECTIVE COVERING SHALL BE USED ON SLOPES STEEPER THAN 3:1.
- 16. CONTRACTOR SHALL BE RESPONSIBLE FOR THE REMOVAL OF ALL WASTES FROM THE CONSTRUCTION SITE FOR DISPOSAL IN ACCORDANCE WITH LOCAL AND STATE REGULATORY REQUIREMENTS. NO CONSTRUCTION DEBRIS, TREE SLASH, BUILDING
- MATERIAL WASTES OR UNUSED BUILDING MATERIALS SHALL BE BURIED, DUMPED, OR DISCHARGED AT THE SITE. 17. WASTE MATERIALS SHALL NOT BE TEMPORARILY PLACED OR STORED IN THE STREET, ALLEY, OR OTHER PUBLIC WAY, UNLESS IN ACCORDANCE WITH AN APPROVED TRAFFIC CONTROL PLAN. CONTROL MEASURES MAY BE REQUIRED BY EL PASO COUNTY ENGINEERING IF DEEMED NECESSARY, BASED ON SPECIFIC CONDITIONS AND CIRCUMSTANCES.
- 18. TRACKING OF SOILS AND CONSTRUCTION DEBRIS OFF-SITE SHALL BE MINIMIZED. MATERIALS TRACKED OFF-SITE SHALL BE CLEANED UP AND PROPERLY DISPOSED OF IMMEDIATELY.
- 19. THE OWNER/DEVELOPER SHALL BE RESPONSIBLE FOR THE REMOVAL OF ALL CONSTRUCTION DEBRIS, DIRT, TRASH, ROCK, SEDIMENT, SOIL, AND SAND THAT MAY ACCUMULATE IN ROADS, STORM DRAINS AND OTHER DRAINAGE CONVEYANCE SYSTEMS AND STORMWATER APPURTENANCES AS A RESULT OF SITE DEVELOPMENT.
- 20. THE QUANTITY OF MATERIALS STORED ON THE PROJECT SITE SHALL BE LIMITED, AS MUCH AS PRACTICAL, TO THAT QUANTITY REQUIRED TO PERFORM THE WORK IN AN ORDERLY SEQUENCE. ALL MATERIALS STORED ON-SITE SHALL BE STORED IN A NEAT, ORDERLY MANNER, IN THEIR ORIGINAL CONTAINERS, WITH ORIGINAL MANUFACTURER'S LABELS.
- 21. NO CHEMICAL(S) HAVING THE POTENTIAL TO BE RELEASED IN STORMWATER ARE TO BE STORED OR USED ONSITE UNLESS PERMISSION FOR THE USE OF SUCH CHEMICAL(S) IS GRANTED IN WRITING BY THE ECM ADMINISTRATOR. IN GRANTING APPROVAL FOR THE USE OF SUCH CHEMICAL(S), SPECIAL CONDITIONS AND MONITORING MAY BE REQUIRED.
- 22. BULK STORAGE OF ALLOWED PETROLEUM PRODUCTS OR OTHER ALLOWED LIQUID CHEMICALS IN EXCESS OF 55 GALLONS SHALL REQUIRE ADEQUATE SECONDARY CONTAINMENT PROTECTION TO CONTAIN ALL SPILLS ONSITE AND TO PREVENT ANY SPILLED MATERIALS FROM ENTERING STATE WATERS, ANY SURFACE OR SUBSURFACE STORM DRAINAGE SYSTEM OR OTHER FACILITIES. 23. NO PERSON SHALL CAUSE THE IMPEDIMENT OF STORMWATER FLOW IN THE CURB AND GUTTER OR DITCH EXCEPT WITH
- APPROVED SEDIMENT CONTROL MEASURES. 24. OWNER/DEVELOPER AND THEIR AGENTS SHALL COMPLY WITH THE "COLORADO WATER QUALITY CONTROL
- 24. OWNER/DEVELOPER AND THEIR AGENTS SHALL COMPLY WITH THE "COLORADO WATER QUALITY CONTROL ACT" (TITLE 25, ARTICLE 8, CRS), AND THE "CLEAN WATER ACT" (33 USC 1344), IN ADDITION TO THE REQUIREMENTS OF THE LAND DEVELOPMENT CODE, DCM VOLUME II AND THE ECM APPENDIX I. ALL APPROPRIATE PERMITS MUST BE OBTAINED BY THE CONTRACTOR PRIOR TO CONSTRUCTION (1041, NPDES, FLOODPLAIN, 404, FUGITIVE DUST, ETC.). IN THE EVENT OF CONFLICTS BETWEEN THESE REQUIREMENTS AND OTHER LAWS, RULES, OR REGULATIONS OF OTHER FEDERAL, STATE, LOCAL, OR COUNTY AGENCIES. THE MOST RESTRICTIVE LAWS, RULES, OR REGULATIONS SHALL APPLY.
- 25. ALL CONSTRUCTION TRAFFIC MUST ENTER/EXIT THE SITE ONLY AT APPROVED CONSTRUCTION ACCESS POINTS.
- 26. PRIOR TO CONSTRUCTION THE PERMITTEE SHALL VERIFY THE LOCATION OF EXISTING UTILITIES.
- 27. A WATER SOURCE SHALL BE AVAILABLE ON SITE DURING EARTHWORK OPERATIONS AND SHALL BE UTILIZED AS REQUIRED TO MINIMIZE DUST FROM EARTHWORK EQUIPMENT AND WIND. 28. THE SOILS REPORT FOR THIS SITE HAS BEEN PREPARED BY ENTECH ENGINEERING, INC., DATED DEC. 11, 2019 AND SHALL BE
- CONSIDERED A PART OF THESE PLANS. 29. AT LEAST TEN (10) DAYS PRIOR TO THE ANTICIPATED START OF CONSTRUCTION, FOR PROJECTS THAT WILL DISTURB ONE (1) ACRE OR MORE, THE OWNER OR OPERATOR OF CONSTRUCTION ACTIVITY SHALL SUBMIT A PERMIT APPLICATION FOR STORMWATER DISCHARGE TO THE COLORADO DEPARTMENT OF PUBLIC HEALTH AND ENVIRONMENT, WATER QUALITY DIVISION. THE APPLICATION CONTAINS CERTIFICATION OF COMPLETION OF A STORMWATER MANAGEMENT PLAN (SWMP), OF WHICH THIS GRADING AND EROSION CONTROL PLAN MAY BE A PART. FOR INFORMATION OR APPLICATION MATERIALS CONTACT:

COLORADO DEPARTMENT OF PUBLIC HEALTH AND ENVIRONMENT WATER QUALITY CONTROL DIVISION

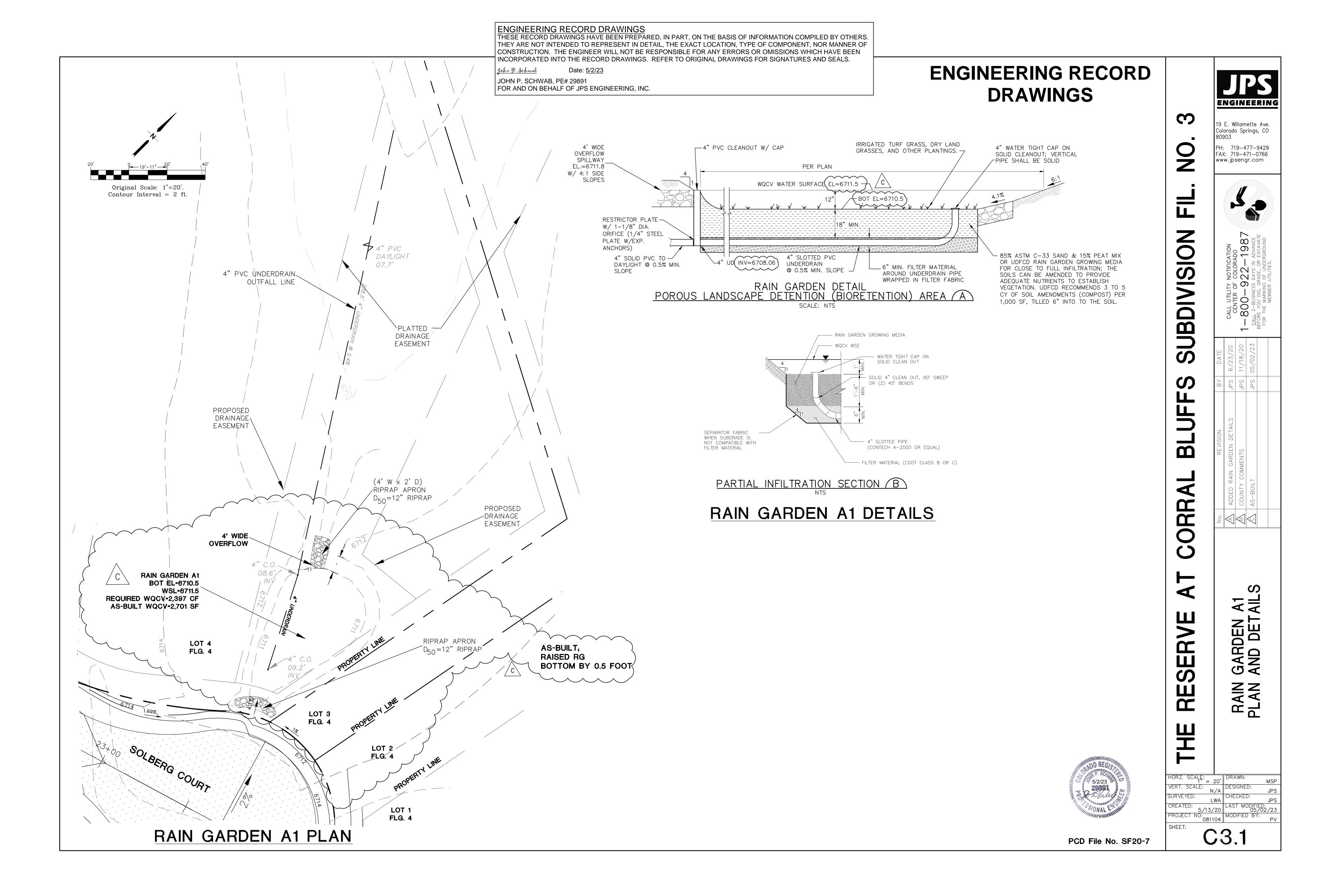
WATER QUALITY CONTROL

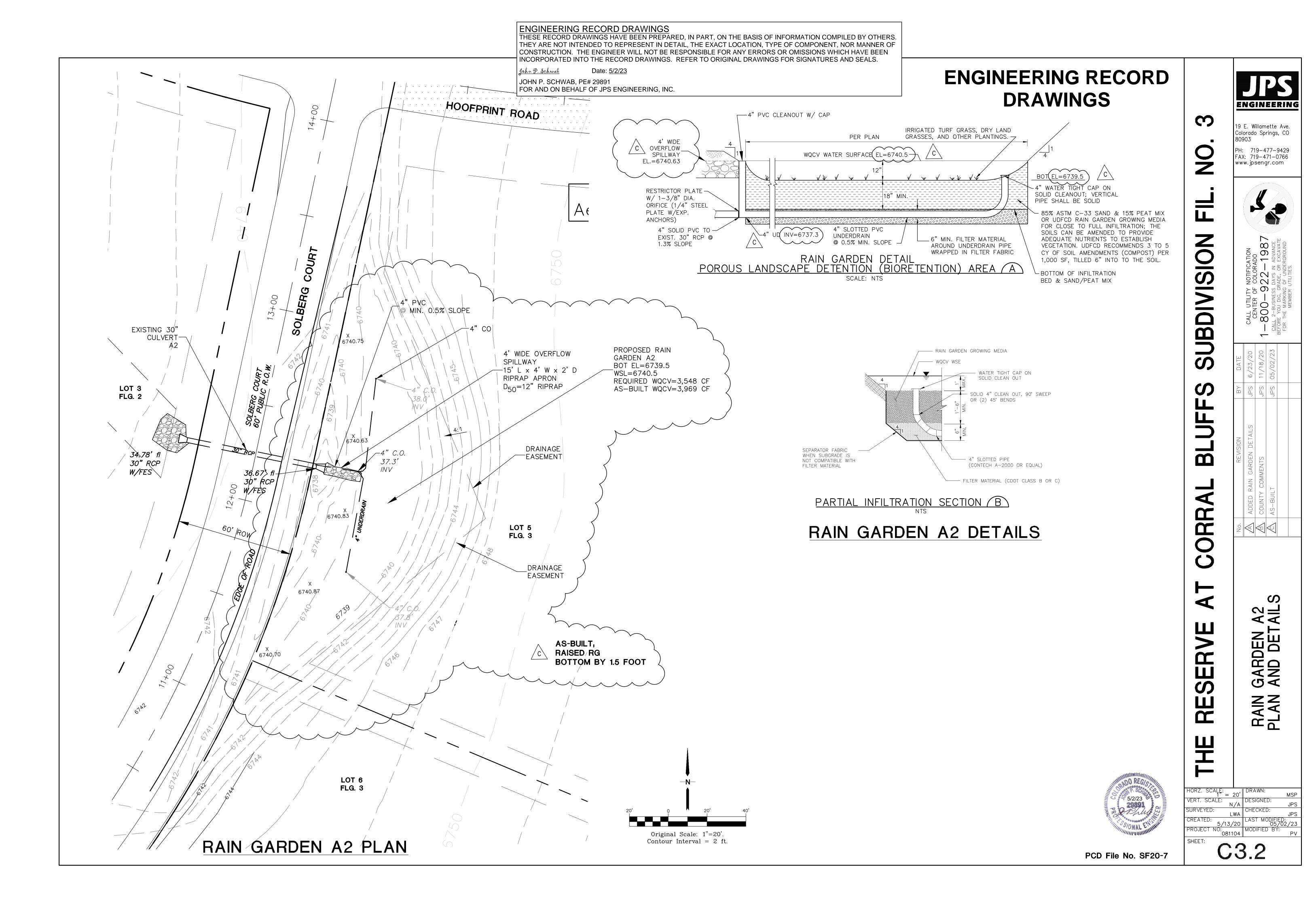
- 4300 CHERRY CREEK DRIVE SOUTH
- DENVER, CO 80246-1530 ATTN: PERMITS UNIT

NOTE: NOTWITHSTANDING ANY DETAILS, NOTES OR PLANS SHOWN ON THESE DRAWINGS, ALL EROSION CONTROL DESIGNS AND INSTALLATIONS SHALL CONFORM TO EL PASO COUNTY STANDARDS AND POLICIES UNLESS OTHERWISE APPROVED IN WRITING.

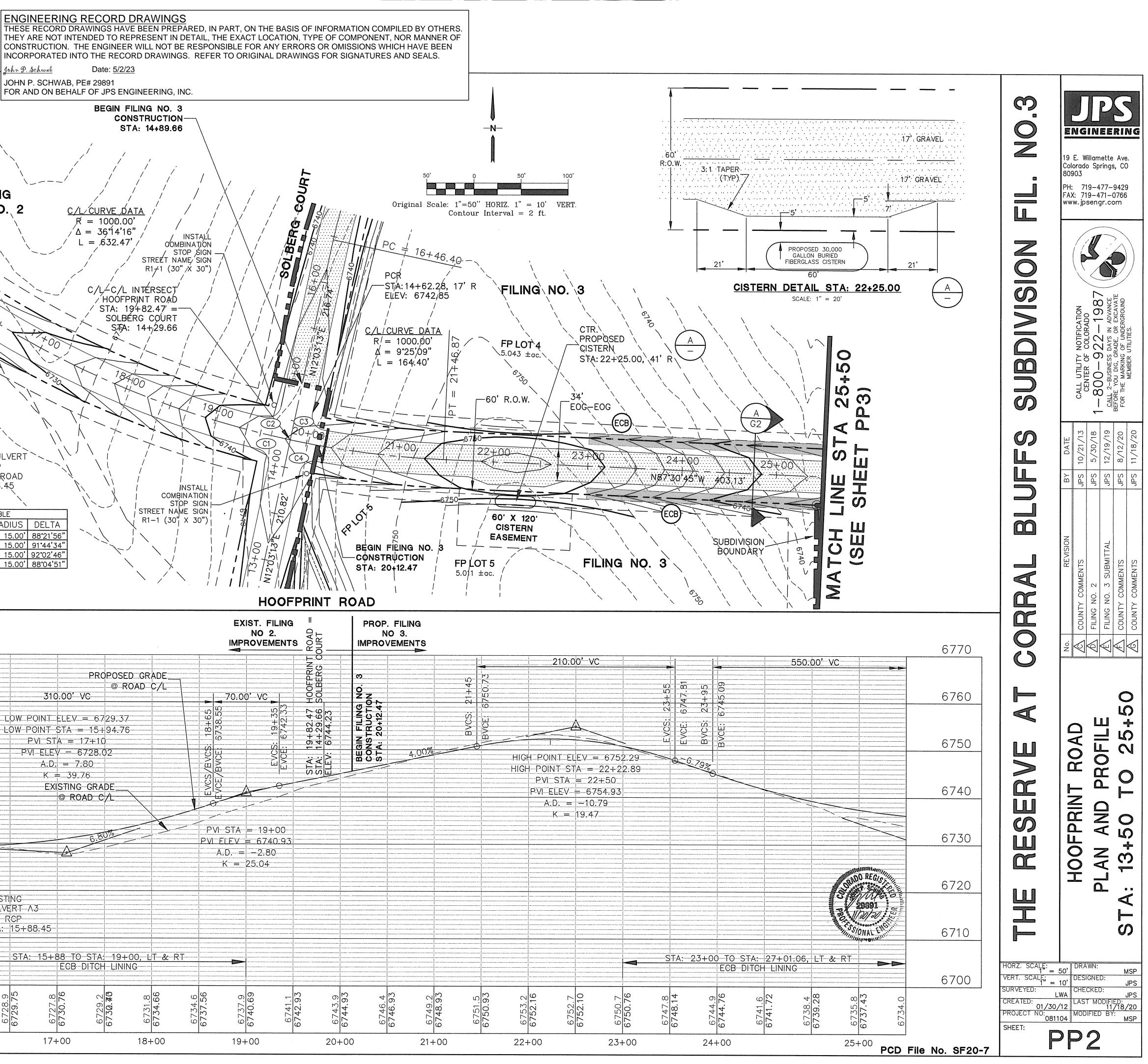


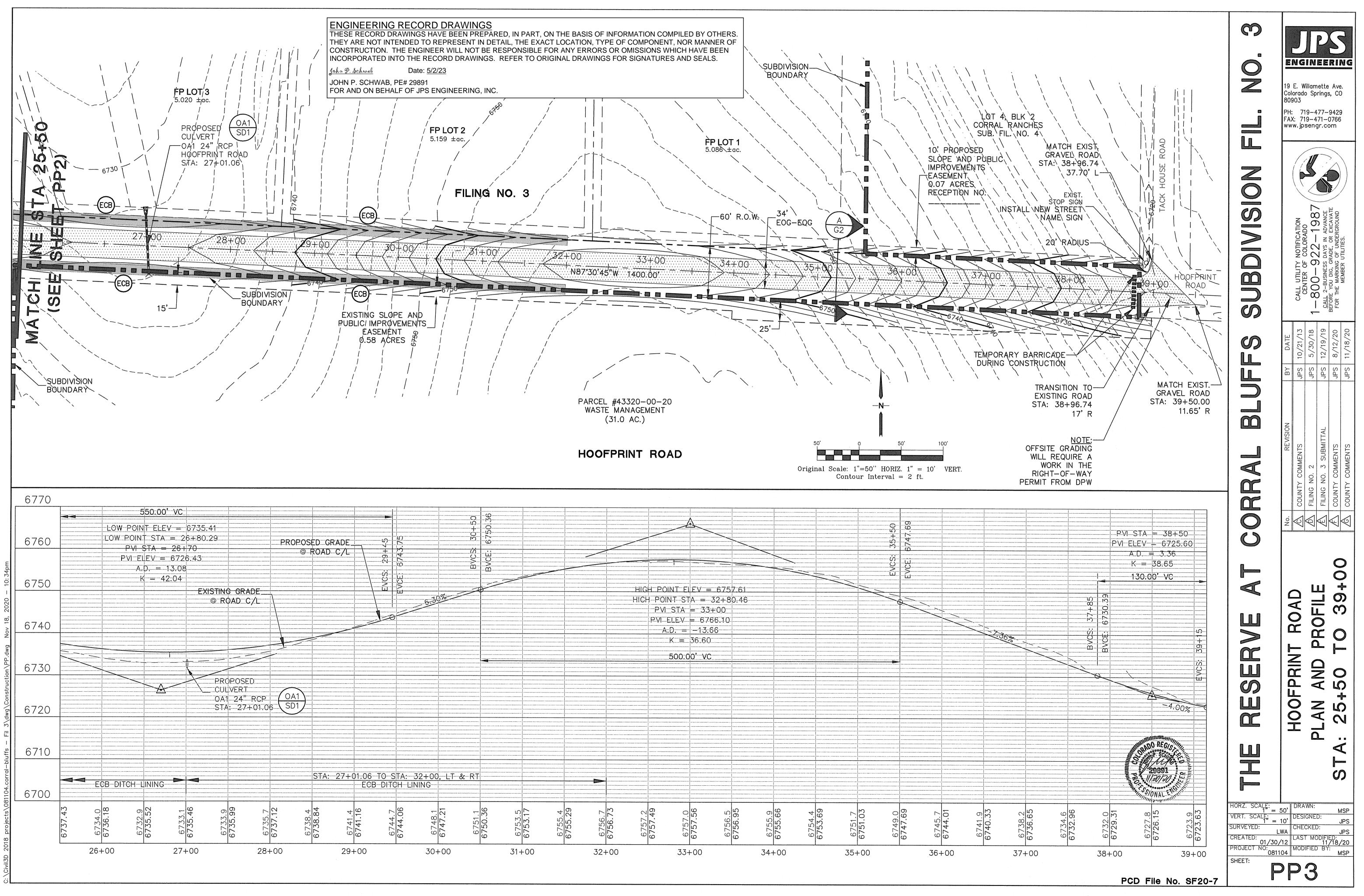
IC MIX: MARETY LES. PER ACRE WARETY LES. PER ACRE MEAT GRASS EPHRAIM OR HYCREST 4.0. LBS. KYE LINN OR MANCHAR 5.0. LBS. KRAMA EPHRAIM RAMA EPHRAIM COT SPEC. SCIEDS RAMA EPHRAIM LINCLIN OR MANCHAR 5.0. LBS. KARAMA EPHRAIM LINCLIN OR MANCHAR 5.0. LBS. KARAMA EPHRAIM LINCLIN OR MANCHAR 5.0. LBS. KARAMA EPHRAIM COTAL 16.5 LBS. FERTILIZER APPLICATION: DRILL SEED OR HYDRO-SEED PER CDOT SPEC. SECTION 212. MORTHY MPDRO-SEED PER CONFORM TO CDOT SPEC-SECTION 213. BI-WEEKLY ION OF EXPOSED SOILS WITHIN 21 DAYS OF GRADING MOVAL FROM BMP'S MORTHY MOVAL FROM BMP'S MONTHY MOVAL FROM BMP'S MORTHY FBMP'S AFTER STABILIZATION ACHIEVED ANY PRECIPITATION OR SNOW MELT EVENT THAT MAR ACTION SEPTEMBER 2020 MAY SEPTEMBER 2020 MAY SEPTEMBE	ORRAL BLUFFS SUBDIVISION FIL. NO. 3	REVISIONBYDATECOUNTY COMMENTSJPS6/25/18COUNTY COMMENTSJPS6/25/18COUNTY COMMENTSJPS6/25/18FILING NO. 3 SUBMITTALJPS6/219/19FILING NO. 3 SUBMITTALJPS12/19/19COUNTY COMMENTSJPS12/19/19COUNTY COMMENTSJPS6/23/20COUNTY COMMENTSJPS7/31/20COUNTY COMMENTSJPS7/31/20COUNTY COMMENTSJPS7/31/20COUNTY COMMENTSJPS1/18/20COUNTY COMMENTSJPS1/11/18/20COUNTY COMMENTSJPS1/11/18/20
<complex-block><complex-block><complex-block><complex-block></complex-block></complex-block></complex-block></complex-block>	HORZ. SCALE: N VERT. SCALE: N SURVEYED:	Image: Sector of the sector of th

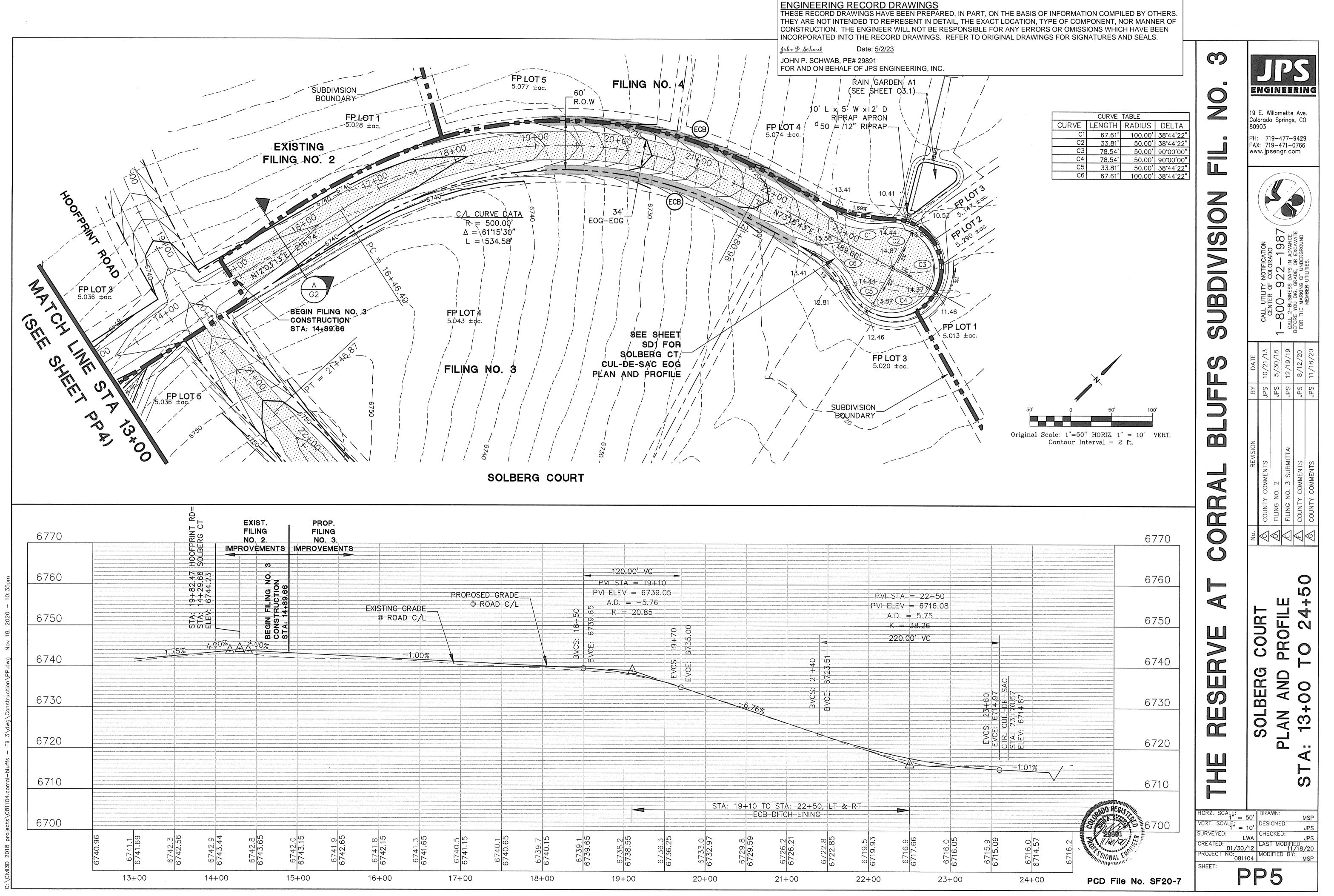


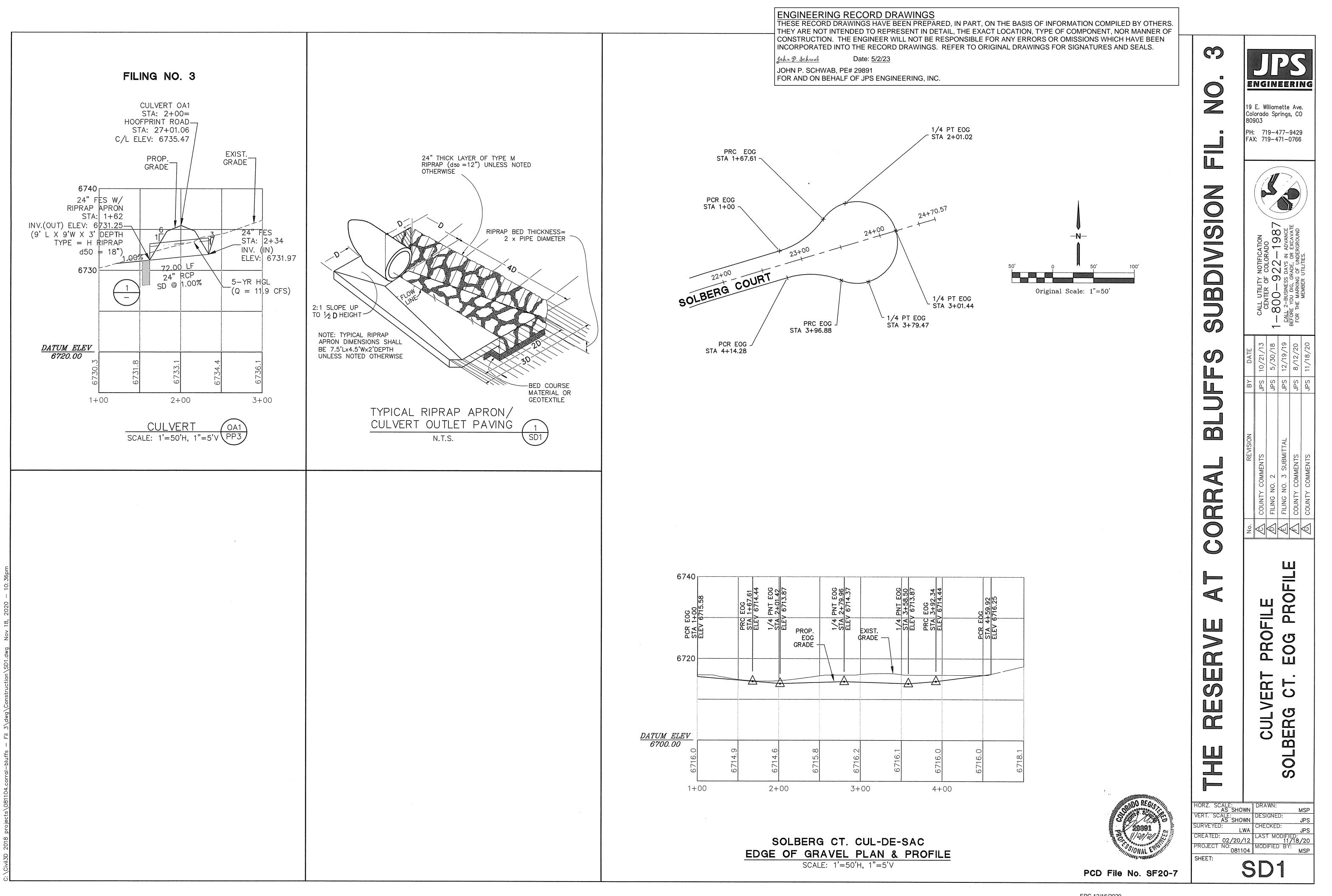


			` <u>></u> 0_				JOHN	<u>,schwab</u> P. SCHWAB, PE ND ON BEHALF
			3*			Ň		
		XA						
Ì					FP 5.02	LOT 1 8 ±ac.		
SEF 1						\mathbf{X}	`\ STING	/
ACH						FILING	NO. 2	<u>C/L</u> R
	$\langle \rangle$							Δ / Δ
, , F	P LOT 2 042 ±ac.	Ì,						
```		6780				16×00		
		``````	````					
								+++00+
								6750
		$\langle \rangle$						
		· /			NO. 2			
				FP LOT 5.036 ±ac	3	\ EXISTIN _`A3_36"	G.CULVERT	
				\`\\ \`\\		HQOFPI STA: 1	RCP RINT ROAD 5+88.45	
				`, `,	`\`	<u> </u>		·····
							E TABLE	
						LENGT	H RADIUS 3' 15.00'	DELTA 88'21'56" 91'44'34"
					C	LENGT 23.1 2224.0 324.1	H RADIUS 3' 15.00' 2' 15.00' 0' 15.00'	88°21'56" 91°44'34" 92°02'46"
				:		LENGT 23.1 2224.0 324.1	H RADIUS 3' 15.00' 2' 15.00' 0' 15.00'	88°21'56" 91°44'34" 92°02'46"
				:		LENGT 23.1 2224.0 324.1	H RADIUS 3' 15.00' 2' 15.00' 0' 15.00'	88°21'56" 91°44'34" 92°02'46"
6770						LENGT 23.1 2224.0 324.1	H RADIUS 3' 15.00' 2' 15.00' 0' 15.00'	88°21'56" 91°44'34" 92°02'46"
6770						LENGT 23.1 2224.0 324.1	H RADIUS 3' 15.00' 2' 15.00' 0' 15.00'	88°21'56" 91°44'34" 92°02'46"
<u>6770</u>						LENGT 23.1 2224.0 324.1	H RADIUS 3' 15.00' 2' 15.00' 0' 15.00'	88°21'56" 91°44'34" 92°02'46"
6760						LENGT 23.1 2224.0 324.1	H RADIUS 3' 15.00' 2' 15.00' 0' 15.00' 6' 15.00' LOW F	88'21'56" 91'44'34" 92'02'46" 88'04'51" 88'04'51" 310.00' V 20INT_ELEV = 20INT_ELEV =
						LENGT 23.1 2224.0 324.1	H RADIUS 3' 15.00' 2' 15.00' 0' 15.00' 6' 15.00' LOW F	88'21'56" 91'44'34" 92'02'46" 88'04'51" 88'04'51" 310:00' V POINT_ELEV = POINT_ELEV = POINT_STA = 1 VI_ELEV = 67
6760 6750						LENGT 23.1 2224.0 324.1	H RADIUS 3' 15.00' 2' 15.00' 0' 15.00' 6' 15.00' LOW F	88'21'56" 91'44'34" 92'02'46" 88'04'51" 88'04'51" 310.00' V POINT_ELEV = POINT_ELEV = POINT_STA = PVI_STA = 1 VI_ELEV = 67 A.D. = 7.8 K_= 39.7
6760					3VCS: 15+55	LENGT 23.1 2224.0 324.1	H RADIUS 3' 15.00' 2' 15.00' 0' 15.00' 6' 15.00' LOW F	88'21'56" 91'44'34" 92'02'46" 88'04'51" 88'04'51" 310:00' V POINT_ELEV = POINT_ELEV = POINT_STA = PVI_STA = 1 VI_ELEV = 67 A.D. = 7.8
6760 6750					12 12 12 12 12 12 12 12 12 12	LENGT 23.1 2224.0 324.1	H RADIUS 3' 15.00' 2' 15.00' 0' 15.00' 6' 15.00' LOW F	88'21'56" 91'44'34" 92'02'46" 88'04'51" 88'04'51" 88'04'51" 90INT_ELEV = POINT_ELEV = POINT_STA = 1 VI_ELEV = 67 A.D. = 7.8 K = 39.7 EXISTING © ROA
6760 6750 6740					3VCS: 15+55	LENGT 23.1 2224.0 324.1	H RADIUS 3' 15.00' 2' 15.00' 0' 15.00' 6' 15.00' LOW F	88'21'56" 91'44'34" 92'02'46" 88'04'51" 88'04'51" 310.00' V 20INT_ELEV = 20INT_ELEV = 20INT_STA = 20IN
6760 6750 6740					3VCS: 15+55	LENGT 23.1 2224.0 324.1	H RADIUS 3' 15.00' 2' 15.00' 0' 15.00' 6' 15.00' LOW F	88'21'56" 91'44'34" 92'02'46" 88'04'51" 88'04'51" 88'04'51" 90INT_ELEV = POINT_ELEV = POINT_STA = 1 VI_ELEV = 67 A.D. = 7.8 K = 39.7 EXISTING © ROA
6760 6750 6740 6730					3VCS: 15+55	LENGT 23.1 2224.0 324.1	H RADIUS 3' 15.00' 0' 15.00' 0' 15.00' 6' 15.00' EXISTING CULVERT	88'21'56" 91'44'34" 92'02'46" 88'04'51" 88'04'51" 310.00' V POINT ELEV = POINT STA = 1 V ELEV = 67 A.D. = 7.8 K = 39.7 EXISTING © ROA
6760 6750 6740 6730					3VCS: 15+55	LENGT 23.1 2224.0 324.1	H RADIUS 3' 15.00' 0' 15.00' 0' 15.00' 6' 15.00' EXISTING	88°21'56" 91°44'34" 92°02'46" 88°04'51" 88°04'51" 88°04'51" 20INT_ELEV = POINT_ELEV = POINT_STA = 1 VI_ELEV = 67 A.D. = 7.8 K. = 39.7 EXISTING © ROA A.3 A.3
6760 6750 6740 6730 6720 6710					3VCS: 15+55	LENGT 23.1 2224.0 324.1	H RADIUS 3' 15.00' 0' 15.00' 0' 15.00' 6' 15.00' EXISTING EXISTING CULVERT 36" RCP STA: 15+1	88°21'56" 91°44'34" 92°02'46" 88°04'51" 88°04'51" 88°04'51" 20INT_ELEV = POINT_ELEV = POINT_STA = 1 VI_ELEV = 67 A.D. = 7.8 K. = 39.7 EXISTING © ROA A.3 A.3
6760 6750 6740 6730 6720		<u>6731.7</u>		6231.9 6231.9	3VCS: 15+55	LENGT 23.1 2224.0 324.1	H RADIUS 3' 15.00' 0' 15.00' 0' 15.00' 6' 15.00' EXISTING EXISTING CULVERT 36" RCP STA: 15+1	$ \begin{array}{c} $









•