FLYING HORSE NORTH FILING NO. 2

A PORTION OF SECTION 36, TOWNSHIP 11 SOUTH, RANGE 66 WEST OF THE SIXTH PRINCIPAL MERIDIAN, EL PASO COUNTY, COLORADO

KNOW ALL MEN BY THESE PRESENTS:

THAT PRI #2, LLC, A COLORADO LIMITED LIABILITY COMPANY AND ELITE PROPERTIES OF AMERICA, INC., A COLORADO CORPORATION BEING THE OWNERS OF THE FOLLOWING DESCRIBED TRACT OF LAND

LEGAL DESCRIPTION:

A PARCEL OF LAND OF LAND BEING A PORTION OF SECTION 36, TOWNSHIP 11 SOUTH, RANGE 66 WEST, OF THE SIXTH PRINCIPAL MERIDIAN, EL PASO COUNTY, COLORADO, BEING MORE PARTICULARLY DESCRIBED AS FOLLOWS:

BASIS OF BEARINGS: A PORTION OF THE SOUTHERLY BOUNDARY OF TRACT J AS PLATTED IN FLYING HORSE NO. 1 RECORDED UNDER RECEPTION NO. 218714238, EL PASO COUNTY, COLORADO, BEING MONUMENTED AT BOTH ENDS BY A 1-1/2" ALUMINUM SURVEYORS CAP STAMPED "CCES LLC PLS 30118", IS ASSUMED TO BEAR N4212'07"E, A DISTANCE OF 181.16 FEET.

COMMENCING AT THE SOUTHWESTERLY ANGLE POINT OF TRACT J AS PLATTED IN FLYING HORSE NO. 1 RECORDED UNDER RECEPTION NO. 218714238, EL PASO COUNTY, COLORADO SAID POINT BEING THE POINT OF BEGINNING.

THENCE ON THE SOUTHERLY BOUNDARY OF SAID TRACT J THE FOLLOWING TWO (2) COURSES:

- N42°12'07"E, A DISTANCE OF 181.16 FEET TO A POINT ON CURVE; 2. ON THE ARC OF A CURVE TO THE LEFT WHOSE CENTER BEARS N45°54'27"E, HAVING A DELTA OF 66°22'12", A RADIUS OF 180.00 FEET AND A DISTANCE OF 208.51 FEET TO A
- THENCE S21°50'10"E, A DISTANCE OF 407.62 FEET TO A POINT ON CURVE; THENCE ON THE ARC OF A CURVE TO THE LEFT WHOSE CENTER BEARS S21°36'10"E, HAVING A DELTA OF 37°09'00", A RADIUS OF 231.00 FEET AND A DISTANCE OF 149.78 FEET TO A POINT OF

THENCE S31°14'50"W, A DISTANCE OF 8.64 FEET; THENCE N52°59'28"W, A DISTANCE OF 282.69 TO A POINT ON CURVE SAID POINT BEING ON THE SOUTHERLY BOUNDARY OF SAID TRACT J;

THENCE ON THE SOUTHERLY BOUNDARY OF SAID TRACT J THE FOLLOWING TWO (2) COURSES:

- ON THE ARC OF A CURVE TO THE LEFT WHOSE CENTER BEARS N51°42'18"W, HAVING A DELTA OF 78°30'12", A RADIUS OF 60.00 FEET AND A DISTANCE OF 82.21 FEET TO A POINT OF
- 2. N40°12'30"W, A DISTANCE OF 188.32 FEET TO THE POINT OF BEGINNING.

CONTAINING A CALCULATED AREA OF 2.898 ACRES.

Should just be lots and easements

OWNERS CERTIFICATE:

THE UNDERSIGNED, BEING ALL THE OWNERS, MORTGAGEES, BENEFICIARIES OF DEEDS OF TRUST AND HOLDERS OF OTHER INTERESTS IN THE LAND DESCRIBED HEREIN, HAVE LAID OUT, SUBDIVIDED, AND PLATTED SAID LANDS INTO LOTS, TRACTS, STREETS, AND EASEMENTS AS SHOWN HEREON UNDER THE NAME AND SUBDIVISION OF FLYING HORSE NORTH FILING NO. 2.

ALL PUBLIC IMPROVEMENTS SO PLATTED ARE HEREBY DEDICATED TO PUBLIC USE AND SAID OWNER DOES HEREBY COVENANT AND AGREE THAT THE PUBLIC IMPROVEMENTS WILL BE CONSTRUCTED TO EL PASO COUNTY STANDARDS AND THAT PROPER DRAINAGE AND EROSION CONTROL FOR SAME WILL BE PROVIDED AT SAID OWNER'S EXPENSE, ALL TO THE SATISFACTION OF THE BOARD OF COUNTY COMMISSIONERS OF EL PASO COUNTY, COLORADO. UPON ACCEPTANCE BY RESOLUTION, ALL PUBLIC IMPROVEMENTS SO DEDICATED WILL BECOME MATTERS OF MAINTENANCE BY EL RASO COUNTY ACOLORADO. THE VITILITY BASEMENTS SHOWN HERBON ARE HERBY DEDICATED FOR PUBLIC UTILITIES AND COMMUNICATION SYSTEMS AND OTHER PURPOSES AS SHOWN HEREON. THE ENTITIES RESPONSIBLE FOR PROVIDING THE SERVICES FOR WHICH THE EASEMENTS ARE ESTABLISHED ARE HEREBY GRANTED THE PERPETUAL RIGHT OF INGRESS AND EGRESS FROM AND TO ADJACENT PROPERTIES FOR INSTALLATION, MAINTENANCE, AND REPLACEMENT OF UTILITY LINES AND RELATED FACILITIES.

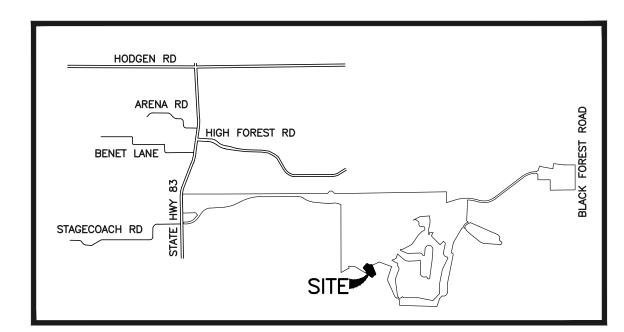
> No public improvements with this plat?

OWNER:

THE AFOREMENTIONED, PRI #2, LLC, A COLORADO LIMITED LIABILITY COMPANY HAS EXECUTED THIS INSTRUMENT THIS __ DAY OF ___

PRI #2, LLC, A COLORADO LIMITED LIABILITY COMPANY.





Should be a 10 ft public utilities, public improvement, and drainage easement per LDC Sec. 8.4.6

Update this note. Some of these reports are on file with the SP and some with this application.

GENERAL NOTES:

- 1. THE DATE OF PREPARATION IS JANUARY 3, 2022.
- 2. THE TRACT OF LAND HEREIN PLATTED LIES WITHIN SECTION 36, TOWNSHIP 11 SOUTH, RANGE 66 WEST OF THE SIXTH-PRINCIPAL MERIDIAN
- 3. UNLESS SHOWN OTHERWISE, ALL FRONT LOT LINES ARE HEREBY PLATTED WITH A 5.00 FOOT WIDE. arphiPUBLIC UTILITIES, PUBLIC IMPROVEMENT AND DRAINAGE EASEMENT, AND A 10.00 FOOT WIDE PUBLIarphi \succ UTILITY EASEMENT. ALL SIDE AND REAR LOT LINES ARE HEREBY PLATTED WITH A 10.00 FOOT WID ${f \hat{n}}$ "PUBLIC UTILITY AND DRAINAGE EASEMENT, WITH THE SOLE RESPONSIBILITY FOR THE SURFACE MANDTENANCE OF EASEMENTS BEING VESTED WITH THE INDIVIBUAL PROPERTY OWNER > > > > >
- 4.≻THE FOLLOWING REPORTS HAVE BEEN SUBMITTED AND ARE ON FILE AT THE COUNTY PLANNING AND COMMUNITY "DEVELOPMENT DEPARTMENT: SOILS AND GEOLOGICAL STUDY, WATER AVAILABILITY STUDY, DRAINAGE REPORTS,
- 5. THE TOTAL NUMBER OF LOTS BEING PLATTED IS 1.
- 6. DE Revised language for this note: Developer shall comply with federal and state laws, regulations, ordinances, RE review and permit requirements, and other agency requirements, if any, of applicable agencies including, but not LIN limited to, the Colorado Division of Wildlife, Colorado Department of Transportation, U.S. Army Corps of U. Engineers and the U.S. Fish and Wildlife Service regarding the Endangered Species Act, particularly as it relates will to the listed species (e.g., Preble's Meadow Jumping Mouse).
- 7. THE ADDRESSES () EXHIBITED ON THIS PLAT ARE FOR INFORMATIONAL PURPOSES ONLY. THEY ARE NOT THE LEGAL DESCRIPTION AND ARE SUBJECT TO CHANGE.
- FLOODPLAIN STATEMENT:
- THIS SITE, FLYING HORSE NORTH FILING NO. 2, IS NOT WITHIN A DESIGNATED F.E.M.A. FLOODPLAIN AS DETERMINED BY THE FLOOD INSURANCE RATE MAP, MAP NUMBER 08041C0315G, DATED DECEMBER 7, 2018.
- THIS PLAT IS REGULATED BY A P.U.D. DEVELOPMENT PLAN AS RECORDED UNDER RECEPTION NO. 217032585 OF THE RECORDS OF EL PASO COUNTY AND AS AMENDED. Include the PUD file number
- 10. MAILBOXES SHALL BE INSTALLED IN ACCORDANCE WITH ALL EL PASO COUNTY AND UNITED STATES POSTAL SERVICE REGULATIONS.
- 11. FIRE PROTECTION IS BY BLACK FOREST FIRE PROTECTION DISTRICT.

The subdivider(s) agrees on behalf of him/herself and any developer or builder successors and

es in accordance with the El Paso County road impact fee program resolution (resolution

otes to ensure that a title search would find the fee obligation before sale of the property."

is subdivision and are on file at the Planning and Community Development Department:

eport; (other; modify based upon specific reports)"

pansive Soils

rainage Areas

lope Stability and Landslide Hazard

tentially Unstable Soils"

aso County Planning and Community Development Department:

signees that subdivider and/or said successors and assigns shall be required to pay traffic impact

o.19-471), or any amendments thereto, at or prior to the time of building permit submittals. The fee

ligation, if not paid at final plat recording, shall be documented on all sales documents and on plat

The following reports have been submitted in association with the Preliminary Plan or Final Plat for

port; Geology and Soils Report; Fire Protection Report; Wildfire Hazard Report; Natural Features

The subdivision has been found to be impacted by geologic constraints. Mitigation measures and planation of constraints in the area can be found in the report Soil, Geology, and Geologic Hazar

tudy by Entech Engineering, Inc. January 25, 2022 in file PCD File No. SF228, available at the El

sportation Impact Study; Drainage Letter; Water Resources Report; Wastewater Disposal

- 12. ANY PERSON WHO KNOWINGLY REMOVES, ALTERS OR DEFACES ANY PUBLIC LAND SURVEY MONUMENT OR LAND BOUNDARY MONUMENT OR ACCESSORY, COMMITS A CLASS TWO (2) MISDEMEANOR PURSUANT TO STATE STATUTE 18-4-508, C.R.S.
- 13. THIS PLAT DOES NOT CONSTITUTE A TITLE SEARCH TO DETERMINE OWNERSHIP OR EASEMENTS OF RECORD. FOR ALL INFORMATION REGARDING EASEMENTS, RIGHT-OF-WAY AND TITLE OF RECORD, CLASSIC CONSULTING ENGINEERS AND SURVEYORS AND THE SURVEYOR OF RECORD RELIED UPON THE TITLE COMMITMENT ORDER NUMBER 220117 PREPARED BY CAPSTONE TITLE, WITH AN EFFECTIVE DATE OF JANUARY 12, 2022 AT 8:00 A.M.

GENERAL NOTES (CONT.):

GAS:

- 14. PURSUANT TO RESOLUTION , APPROVED BY THE BOARD OF DIRECTORS, EL PASO COUNTY PUBLIC IMPROVEMENT DISTRICT AND RECORDED IN THE RECORDS OF THE EL PASO COUNTY CLERK AND RECORDED AT , THE PARCEL WITHIN THE PLATTED BOUNDARIES OF FLYING HORSE NORTH FILING NO. 2 IS INCLUDED WITHIN THE BOUNDARIES OF THE EL PASO COUNTY PUBLIC IMPROVEMENT DISTRICT NO. 3 AND AS SUCH ARE SUBJECT TO APPLICABLE ROAD IMPACT FEES AND MILL LEVY.
- 15. A Revised note language: No driveway shall be established unless an access permit has been granted by El
- 16. THE PROPERTY OWNER IS RESPONSIBLE FOR MAINTAINING PROPER STORM WATER DRAINAGE IN AND THROUGH THEIR PROPERTY. PUBLIC DRAINAGE EASEMENTS AS SPECIFICALLY NOTED ON THE PLAT SHALL BE MAINTAINED BY THE INDIVIDUAL LOT OWNER UNLESS OTHERWISE INDICATED. HOMEBUILDERS ARE RESPONSIBLE TO ENSURE PROPER DRAINAGE AROUND STRUCTURES INCLUDING ELEVATIONS OF FOUNDATIONS AND WINDOW WELLS IN RELATION TO SIDE-LOT DRAINAGE EASEMENTS AND SWALES. HOMEOWNER SHALL NOT CHANGE THE GRADE OF THE LOT OR DRAINAGE SWALES WITHIN SAID EASEMENTS, AS CONSTRUCTED BY THE BUILDER, IN A MANNER THAT WOULD CAUSE ADVERSE DRAINAGE IMPACTS TO PROPERTIES. STRUCTURES, FENCES, MATERIALS OR LANDSCAPING THAT COULD IMPEDE THE FLOW OF RUNOFF SHALL NOT BE PLACED IN DRAINAGE EASEMENTS.
- 17. INDIVIDUAL LOT PURCHASER IS RESPONSIBLE FOR CONSTRUCTING DRIVEWAYS, INCLUDING NECESSARY DRAINAGE CULVERTS PER LAND DEVELOPMENT CODE SECTION 6.3.3.C.2 AND 6.3.3.C.3.
- 18. BASIS OF BEARINGS: A PORTION OF THE SOUTHERLY BOUNDARY OF TRACT J AS PLATTED IN FLYING HORSE NO. 1 RECORDED UNDER RECEPTION NO. 218714238, EL PASO COUNTY, COLORADO, BEING MONUMENTED AT BOTH ENDS BY A 1-1/2" ALUMINUM SURVEYORS CAP STAMPED "CCES LLC PLS 30118", IS ASSUMED TO BEAR N42°12'07"E, A DISTANCE OF 181.16 FEET.
- WATER AND SANITARY SEWER: INDIVIDUAL WELL AND SEPTIC SYSTEM **ELECTRIC:** MOUNTAIN VIEW ELECTRIC ASSOCIATION

BLACK HILLS ENERGY

- 20. THE ARTICLES OF INCORPORATION FOR FLYING HORSE NORTH HOMEOWNER'S ASSOCIATION, INC., WERE FILED WITH THE COLORADO SECRETARY OF STATE UNDER IDENTIFICATION NUMBER 20171619083. THIS PLAT IS SUBJECT TO THE TERMS AND CONDITIONS AS SET FORTH IN THE RESTRICTIONS AND COVENANTS AS RECORDED AT RECEPTION NO. 218129432 OF THE RECORDS OF EL PASO COUNTY, COLORADO.
- 21. THE STRUCTURAL FOUNDATION SHALL BE DESIGNED BY A PROFESSIONAL ENGINEER CURRENTLY LICENSED IN THE STATE OF COLORADO.
- 22. INDIVIDUAL WELL IS THE RESPONSIBILITY OF EACH PROPERTY OWNER. PERMITS FOR INDIVIDUAL DOMESTIC WELLS MUST BE OBTAINED FROM THE STATE ENGINEER WHO BY LAW HAS THE AUTHORITY TO SET CONDITIONS FOR THE ISSUANCE OF THESE PERMITS.
- 23. WATER RIGHTS AVAILABLE TO SERVE AN INDIVIDUAL WELLS ON LOT SHALL BE OWNED BY THE FLYING HORSE NORTH HOMEOWNERS ASSOCIATION AND NOT THE PROPERTY OWNERS. EACH PROPERTY OWNER MUST OBTAIN A WATER CERTIFICATE FROM THE HOMEOWNERS ASSOCIATION GRANTING THE RIGHT TO WITHDRAW THE WATER TO SUPPORT WELL PERMIT APPLICATIONS.
- 24. IF ANY PORTION OF A BUILDING IS PROPOSED TO ENCROACH INTO A DRAINAGE EASEMENT. AN ENGINEERED SITE PLAN WILL BE REQUIRED FOR COUNTY REVIEW, BUT NO REPLAT OF THE DRAINAGE EASEMENT WILL BE REQUIRED. 25. PIKES PEAK REGIONAL BUILDING DEPARTMENT HAS SIGNED AND STAMPED THE MYLARS AT RECEPTION NO.
- 26. SEWAGE TREATMENT FOR LOT 1 IS THE RESPONSIBILITY OF THE PROPERTY OWNER. THE EL PASO COUNTY HEALTH DEPARTMENT MUST APPROVE THIS SYSTEM AND IN SOME CASES THE DEPARTMENT MAY REQUIRE AN ENGINEERED SYSTEM PRIOR TO PERMIT APPROVAL.

Please include a soils & geology comment mirroring what was included in the Filing 1 plat.

Include the note:

Water in the Denver Basin Aguifers is allocated based on a 100-year aguifer life; however, for El Paso County planning purposes, water in the Denver Basin Aquifers is evaluated based on a 300-year aguifer life. Applicants and all future owners in the subdivision should be aware that the economic life of a water supply based on wells in a given Denver Basin Aquifer may be less than either the 100 years or 300 years indicated due to anticipated water level declines. Furthermore, the water supply plan should not rely solely upon non-renewable aquifers. Alternative renewable water resources should be acquired and incorporated in a permanent water supply plan that provides future generations with a water supply.

STATE OF COLORADO ease add the following note: COUNTY OF EL PASO ccess to lots ____ shall be through the shown access easement. The responsibility and THE FOREGOING INSTRUMENT WAS ACKNOWLEDGED BEFORE ME THIS _____ DAY OF intenance of said access is subject to the maintenance agreement and all covenants and PRI #2, LLC, A COLORADO LIMITED LIABILITY COMPANY strictions contained therein, as recorded at Reception No. _____ of the records of El Paso ounty Clerk and Recorder." WITNESS MY HAND AND OFFICIAL SEAL.

LEINHOLDER:

THE AFOREMENTIONED, SHAMROCK PRESERVE, LLC, A COLORADO LIMITED LIABILITY COM HAS EXECUTED THIS INSTRUMENT THIS __ DAY OF _____, 20__

SHAMROCK PRESERVE, LLC, A COLORADO LIMITED LIABILITY COMPANY.

MY COMMISSION EXPIRES: ______ NOTARY PUBLIC

STATE OF COLORADO COUNTY OF EL PASO

THE FOREGOING INSTRUMENT WAS ACKNOWLEDGED BEFORE ME THIS ____ DAY OF SHAMROCK PRESERVE, LLC, A COLORADO LIMITED LIABILITY COMPANY.

WITNESS MY HAND AND OFFICIAL SEAL.

MY COMMISSION EXPIRES: _____ NOTARY PUBLIC

Regional can stamp the mylar without a separate recorded instrument. You can leave this if you want to provide the stamp — as a separate instrument or remove this if you wish to have Regional stamp the physical mylar.

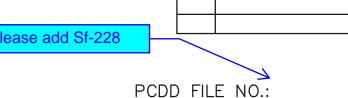
SQUARE FEET PERCENTAGE OWNER MAINTENANCE LOT (1 TOTAL) 126,250 INDIVIDUAL LOT OWNERS COUNTY 126,250 100.00% SURVEYOR'S STATEMENT: I, DOUGLAS P. REINELT, A DULY LICENSED PROFESSIONAL LAND SURVEYOR IN THE STATE OF COLORADO, DO HEREBY CERTIFY THIS PLAT TRULY AND CORRECTLY REPRESENTS THE RESULTS OF A SURVEY MADE ON DATE OF SURVEY, BY ME OR UNDER MY DIRECT SUPERVISION AND THAT ALL MONUMENTS EXIST AS SHOWN HEREON; THAT MATHEMATICAL CLOSURE ERRORS ARE LESS THAN 1:10.000; AND THAT SAID PLAT HAS BEEN PREPARED IN FULL COMPLIANCE WITH ALL APPLICABLE LAWS OF THE STATE OF COLORADO DEALING WITH MONUMENTS, SUBDIVISION, OR SURVEYING OF LAND AND ALL APPLICABLE PROVISION OF THE EL PASO COUNTY LAND DEVELOPMENT CODED. Code I ATTEST THE ABOVE ON THIS ______ DAY OF _____, 20__. DOUGLAS P. REINELT, PROFESSIONAL LAND SURVEYOR COLORADO P.L.S. NO. 30118 FOR AND ON BEHALF OF CLASSIC CONSULTING, ENGINEERS AND SURVEYORS, LLC. NOTICE: ACCORDING TO COLORADO LAW YOU MUST COMMENCE ANY LEGAL ACTION BASED UPON ANY DEFECT IN THIS SURVEY WITHIN THREE YEARS AFTER YOU FIRST DISCOVER SUCH DEFECT. IN NO EVENT, MAY ANY ACTION BASED UPON ANY DEFECT IN THIS SURVEY BE COMMENCED MORE THAN TEN YEARS FROM THE DATE OF THE CERTIFICATION SHOWN HEREON. BOARD OF COUNTY COMMISSIONERS CERTIFICATE Can replace BoCC signature block with PCD Director if administrative plat. D/ This plat for (name of subdivision or plat) was approved for filing by the El Paso County, Colorado IFIED HI Planning and Community Development Department Director on the _____ day of _ DE 20__, subject to any notes or conditions specified hereon. ANCE Of Planning and Community Development Director VISION IMPROVEMENTS AGREEMENT CHAIR, BOARD OF COUNTY COMMISSIONERS DATE EXECUTIVE DIRECTOR OF PLANNING AND COMMUNITY DATE DEVELOPMENT DEPARTMENT COUNTY ASSESSOR TUULUUT If you are not entering into a PID for this single lot, CLERK AND RECORDER: then Assessor does not need to sign. If so, please STATE OF COLORADO coordinate with Lori Seago, County Attorney's Office and add the applicable plat note) ss COUNTY OF EL PASO I HEREBY CERTIFY THAT THIS INSTRUMENT WAS FILED FOR RECORD IN MY OFFICE AT DAY OF____ O'CLOCK__.M. THIS___ __, 20___, A.D., AND IS DULY RECORDED AT RECEPTION NO.__ __OF THE RECORDS OF EL PASO COUNTY, COLORADO. CHUCK BROERMAN, RECORDER DRAINAGE: Remove this label URBAN PARK: THIS DOCUMENT HAS NOT BEEN REGIONAL PARK: PLAT CHECKED SCHOOL FEE: ACADEMY SCHOOL DISTRICT NO. 20 FLYING HORSE NORTH

OWNER: PRI #2, LLC 2138 FLYING HORSE CLUB DRIVE COLORADO SPRINGS, CO 80921

SUMMARY TABLE:

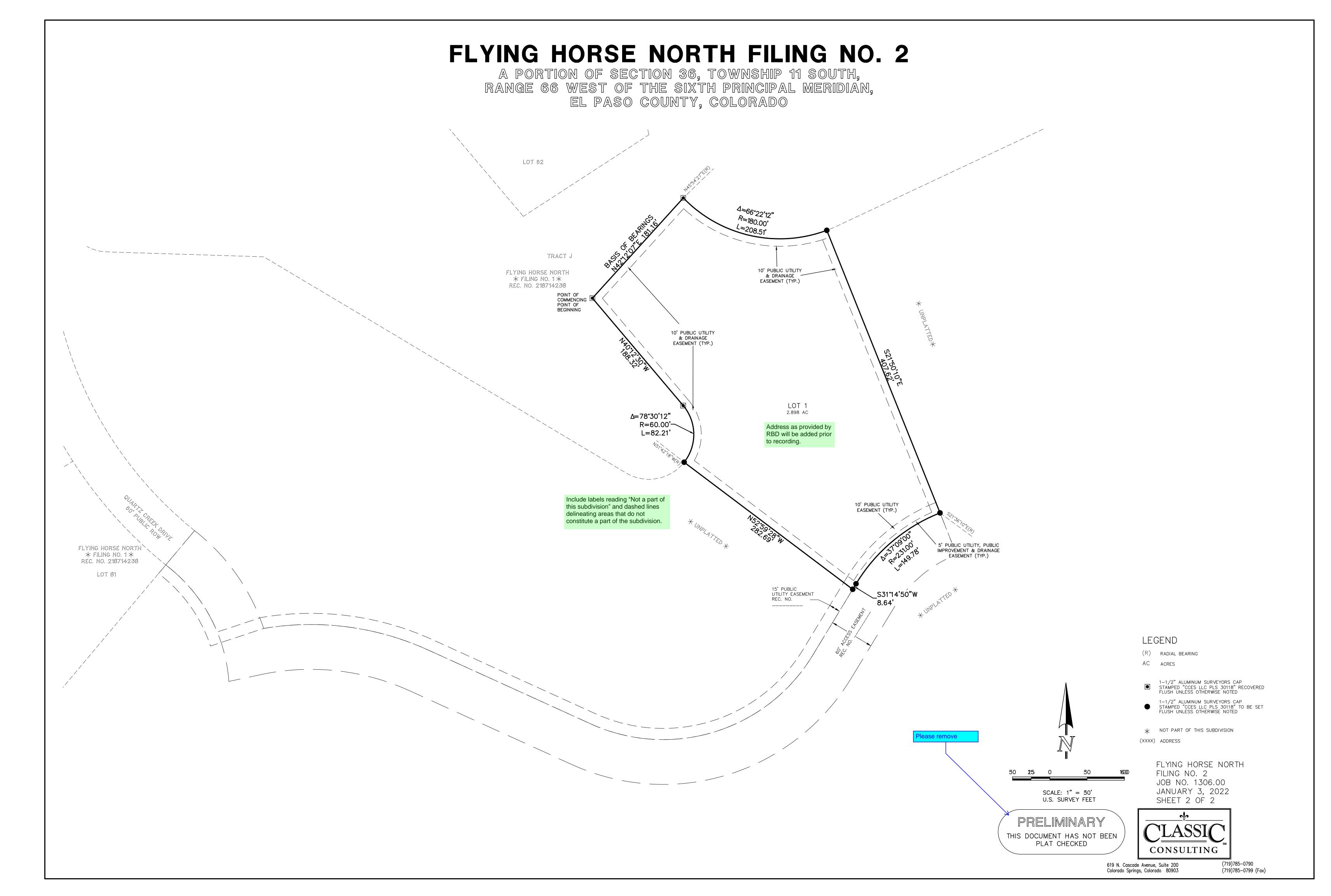
FILING NO. 2 JOB NO. 1306.00 **JANUARY 3, 2022** SHEET 1 OF 2

REVISION DATE CONSULTING



619 N. Cascade Avenue, Suite 200 Colorado Springs, Colorado 80903

(719)785-0790 (719)785-0799 (Fax)



N:\130600\DRAWNGS\SURVEY\PLAT\130600FIL2 P2.dwg, 1/18/2022 4:01:3